# Action Plan for the Cheat Canyon Conservation Focus Area



December, 2023

# **Table of Contents**

Executive Summary	1
Introduction to the State Wildlife Action Plan & Conservation Focus Areas	2
Species of Greatest Conservation Need, Habitats and Stresses	2
Conservation Actions	2
Conservation Focus Areas and Action Plans	3
Climate Change and Resilience	4
Monitoring and Adaptive Management	5
Organization of this Action Plan	6
How to use this plan	7
Cheat Canyon Conservation Focus Area	8
Overview	8
Habitats	10
Terrestrial Habitats	10
Aquatic Habitats	12
Species of Greatest Conservation Need	14
Distinctive Stresses	15
Conservation Actions	15
Potential Partners	15
Protected Lands	16
Action Plan for the Conservation Focus Area	19
Conservation Goals	19
Priority Species	19
Forest and Woodland Habitats	22
Priority Species	22
Habitat Stresses and Conservation Actions	26
Climate Change and Habitat Resilience	27
Implementation Plan	29
Human Benefits	32
Aquatic, Floodplain and Riparian Habitats	33
Priority Species	33
Rare Plant Communities	34
Habitat Stresses and Conservation Actions	37

Climate Change and Habitat Resilience	39
Implementation Plan	40
Human Benefits	42
Subterranean Habitats	43
Karst and Cave Habitats	43
Habitat Stresses and Conservation Actions	43
Climate Change and Habitat Resilience	46
Implementation Plan	46
Human Benefits	48
Agricultural and Developed Habitats	49
Priority Species	49
Habitat Stresses and Conservation Actions	51
Climate Change and Habitat Resilience	51
Implementation Plan	53
Human Benefits	55
Landscape Resilience and Connectivity	56
Implementation Plan	61
Conclusion	63
Habitat Conservation Priorities	63
Integration of Conservation Actions	63
Connecting Conservation Actions for Climate Resilience	64
Next Steps in Implementation	64
References	65
Appendix 1. SGCN in the Cheat Canyon CFA	67
Appendix 2. Priority SGCN, Known Stresses and Actions	72
Appendix 3. Habitats on Public Lands	77
Appendix 4. Stream Impairments	79
Appendix 5. Partners and Assistance Provided	80
Appendix 6. Resources	90

# List of Tables

Table 1. Terrestrial Habitat Summary	10
Table 2. Aquatic Habitat Summary	12
Table 3. Species Summary by Taxa	14
Table 4. Priority Species in the CFA	20
Table 5. Priority Species in Forest and Woodland Habitats	22
Table 7. Stresses and Actions in Forest and Woodland Habitats:	26
Table 8. Climate Stresses and Resilience Actions in Forest and Woodland Habitats	28
Table 9. Implementation Plan for Forest and Woodland Habitats	29
Table 10. Priority Aquatic, Riparian and Floodplain Species	34
Table 11. Rare Plant Communities in Floodplain and Riparian Habitats	34
Table 11. Habitat Stresses and Conservation Actions for Aquatic, Floodplain and Riparian Habitat	37
Table 12. Climate Stresses and Resilience Actions in Aquatic, Floodplain and Riparian Habitat	40
Table 13. Implementation Plan for Aquatic, Floodplain and Riparian Habitats	40
Table 14. Habitat Stresses and Conservation Actions in Subterranean Habitats	43
Table 15. Climate Stresses and Resilience Actions in Karst and Cave Habitats	46
Table 16. Implementation Plan for Subterranean Habitats	
Table 17. Priority Species in Agricultural and Developed Habitats	49
Table 18. Habitat Stresses and Conservation Actions in Agricultural & Developed Habitats:	51
Table 19. Climate Stresses and Resilience Actions for Agricultural and Developed Habitats	52
Table 20. Implementation Plan for Agricultural and Developed Habitats	53
Table 21. Climate Stresses and Actions for Landscape Resilience and Connectivity	61
Table 22. Implementation Plan for Landscape Resilience and Connectivity	62

# List of Maps

Map 1. Conservation Focus Areas in West Virginia.	4
Map 2. Overview	
Map 3. Terrestrial Habitats	11
Map 4. Aquatic Habitats	13
Map 5. Protected Lands and Biodiversity	18
Map 6. Forest and Woodland Habitats	24
Map 7. Intact Forest Patches, Rock Habitat, and Biodiversity	25
Map 9. Riparian and Floodplain Habitats, and Biodiversity	35
Map 10. Mussel Streams, Wetlands and Biodiversity	36
Map 11. Impaired Streams and Biodiversity	38
Map 12. Karst Areas and Biodiversity	44
Map 13. Karst and Cave Features	45
Map 14. Developed & Agricultural Lands and Biodiversity	50
Map 15. Landscape Integrity	57
Map 16. Priority Resilient and Connected Network: Regional View	59
Map 17. Priority Resilient and Connected Network – Detailed View	60

### List of Acronyms Used

ACEP- Agricultural Conservation Easement **RGS- Roughed Grouse Society** Program SCD- Southern Conservation District AFF- American Forest Foundation SFI- Sustainable Forestry Initiative AMJV- Appalachian Mountain Joint Venture SGCN- Species of Greatest Conservation Need S Rank- State Rank ATFS- American Tree Farm System SWAP- State Wildlife Action Plan **BMPs-Best Management Practices** B-Rank- Biodiversity Rank TCF- The Conservation Fund CFA- Conservation Focus Area TNC- The Nature Conservancy CCV- Cave Conservancy of the Virginias **TU- Trout Unlimited** CCVI- Climate Change Vulnerability Index USDA- United States Department of Agriculture USFWS- United States Fish and Wildlife Service CERW- Cerulean Winged Warbler CREP- Conservation Reserve Enhancement WMA- Wildlife Management Area WVACS- West Virginia Association for Cave Program **CRP- Conservation Reserve Program** Studies CSP- Conservation Stewardship Program WVASS- West Virginia Speleological Survey EQIP- Environmental Quality Improvement WVCA- West Virginia Conservation Agency Program WVCC- West Virginia Cave Conservancy WVDA- West Virginia Department of Agriculture ESH- Early successional habitat FOC- Friends of the Cheat WVDHHR- West Virginia Department of Health FSA- Farm Service Agency and Human Resources **FSC- Forest Stewardship Council** WVDNR- West Virginia Division of Natural G Rank- Global Rank Resources

GWWA- Golden-winged Warbler

**NSS- National Speleological Society** 

**NWTF- National Wild Turkey Foundation** 

OHCF- Outdoor Heritage Conservation Fund

NRCS- Natural Resources Conservation Service

**HUC- Hydrologic Unit Code** 

WVDOF- West Virginia Division of Forestry WVDOH- West Virginia Division of Highways WVLT- West Virginia Last Trust

WVU- West Virginia Last Trust
WVU- West Virginia University

#### **Executive Summary**

In 2015 the West Virginia Division of Natural Resources (WVDNR) completed the first revision to the State Wildlife Action Plan (SWAP) with the input of numerous stakeholders from across the state, including public agencies and land managers, researchers, local and regional conservation organizations, volunteer groups, private landowners and members of the public. The 2015 SWAP identified 21 Conservation Focus Areas (CFAs), each with a distinctive set of Species of Greatest Conservation Need (SGCN), wildlife habitats, stresses that can adversely affect those species and conservation opportunities to address those stresses. In 2018 the WVDNR and The Nature Conservancy (TNC) began convening a working group of local stakeholders including public agencies and land managers, watershed groups, cave interest groups and other non-profit conservation organizations working in the area to develop the Action Plan for the Cheat Canyon CFA. The plan addresses the eight essential elements required in the SWAP. It provides an overview of the landscape and major habitat types within this CFA, including forest and woodland habitats, rock outcrop, cliffs and talus habitats, aquatic, floodplain and riparian habitats, karst and cave habitats, and developed and agricultural habitats. It also identifies 36 plant and animal SGCN that are priorities for conservation within this CFA based on factors such as their abundance, distribution, population trends and opportunities for conservation. For each major habitat type the plan lists the priority species, stresses and voluntary actions that can be taken by private landowners, public land managers and partner organizations for the conservation of wildlife species and their habitats. Climate stresses impacting each major habitat type and potential actions to boost their resilience are also listed. An implementation plan for each major habitat type lists partners and programs available to assist with each of the actions as well as metrics for monitoring conservation success. There is also a summary of other human benefits that may be generated by the proposed conservation actions in each major habitat type. The plan also describes a regional network of resilient and connected landscapes within which wildlife species can adapt and shift to a changing climate, identifies high integrity as well as resilient and connected landscapes within the CFA and provides an implementation plan for landscape resilience and connectivity. The plan concludes with a summary of the priority habitats for conservation, describes the importance of combining conservation actions for greater impact and connecting them across the landscape for climate resilience and outlines next steps in plan implementation.

Local stakeholders can use this plan to identify priority species, the habitats and stresses within the CFA, as well as partners who can assist with planning, implementation and monitoring of conservation actions to conserve wildlife and enable climate adaptation. The information in this plan can also be used to inform conservation projects being planned by partners and provide justification for grant applications and other proposals seeking to conserve priority species and habitats. Local stakeholders can also work with relevant agencies to develop strategies to avoid, minimize and mitigate impacts to priority species, their habitats and the resilient and connected landscapes within the CFA.

Conserving wildlife species and their habitat within the CFA will rely upon the voluntary actions of local landowners, public agencies and partner organizations, with support from the WVDNR. WVDNR will convene a working group of local stakeholders on a regular basis to provide guidance, assistance and support; implement and monitor conservation actions; facilitate stakeholder collaboration; and update the plan every 10 years or sooner if needed.

#### Introduction to the State Wildlife Action Plan & Conservation Focus Areas

The West Virginia Division of Natural Resources (WVDNR) manages the state's wildlife resources as part of the public trust. A goal of the WVDNR is to support and promote a sense of ownership in the conservation community and the public for the unique habitats and wildlife resources in West Virginia. The 2015 WV State Wildlife Action Plan (SWAP) was therefore developed to function as a blueprint for conservation for use by other natural resource agencies, local governments, non-governmental organizations and the general public (WVDNR 2015). The SWAP is intended to have a ten-year timeframe and will be updated by 2025.

#### Species of Greatest Conservation Need, Habitats and Stresses

The 2015 SWAP identified 681 wildlife Species of Greatest Conservation Need (SGCN) across the state. Because plants are a fundamental element of habitat for wildlife SGCN, a list of SGCN plants was also developed, including 482 plant species.

The SWAP classified and mapped 19 terrestrial habitats across the state. These include 16 natural or seminatural habitats that are derived from NatureServe's Ecological Systems (Comer et al., 2003, Gawler 2008) and 3 anthropogenic habitats that represent map classes of the National Land Cover Database (Homer et al., 2004). In addition, the SWAP classifies and maps 18 aquatic habitat types. These are GIS-derived types based on a simplification for West Virginia of the Northeast Aquatic Habitat Classification System (Anderson et al., 2013). Stream size is considered the most influential variable on determining biological assemblages at the reach scale and is divided into four primary classes: headwaters and creeks, small rivers, medium rivers and large rivers. Stream slope, or gradient, affects aquatic communities at the reach scale due to its influence on stream bed morphology, water velocity and sediment dynamics. Three relative classes (low, moderate, high) of gradient are used to define West Virginia's streams. Water temperature in streams is a key physiological characteristic determining where different stream organisms may persist. Temperature affects seasonal migrations, growth rates, body condition and fecundity of biota. Three temperature classes (cold, cool, warm) based on continuously recorded data and modeled environmental variables were used to determine biological constraints on stream communities in the model. The characteristics, distribution, trends and threats associated with each of the terrestrial and aquatic habitats are described in the 2015 SWAP.

For those SGCN listed in the SWAP as priority species and their associated habitats, WVDNR staff developed a statewide stress assessment using the classification system of the International Union for Conservation of Nature. Terrestrial stresses were addressed at the habitat level within ecoregions. Aquatic stresses were addressed at the HUC 8 watershed level within ecoregions. The resulting analysis identified 21 major statewide stresses affecting terrestrial SGCN and habitats and 21 major stresses that affect aquatic SGCN and habitats. Stresses exerted on SGCN populations and habitats can reduce species populations either directly, by causes such as disease, or indirectly, by affecting the quality or quantity of available habitat.

#### **Conservation Actions**

The purpose of stress assessment and prioritization in the 2015 SWAP is to identify statewide conservation actions that can reduce stress on SGCN populations and their habitats. Most stresses are the result of the lawful activities of people, corporations and public agencies. Rather than seeking a regulatory approach to

restrict lawful activities, the intent of the SWAP is to promote collaboration with landowners, corporations and other partner organizations and agencies to reduce stresses on wildlife species and their habitats.

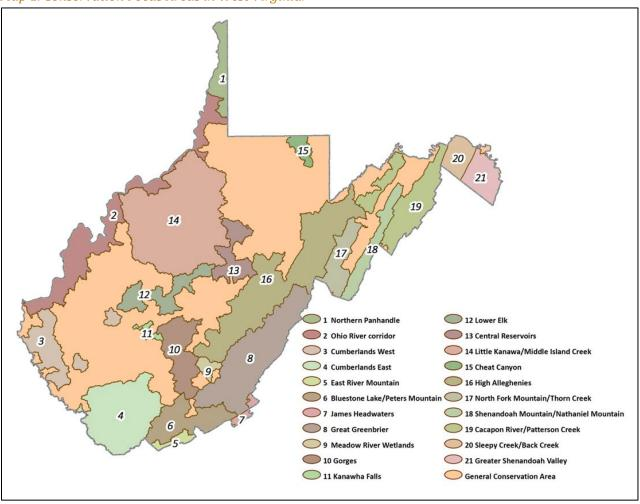
Conservation actions vary according to the species and the specific stresses; actions can take many forms. A lack of information on the status of a species or understanding of a threat may indicate a need for actions such as baseline inventory, research, or data acquisition. Direct action may involve directly protecting or restoring habitats or even restoring populations. Conservation easements are a form of habitat protection that preserves habitat in its current state or can include land management plans that benefit wildlife. It is likely that a suite of actions is required depending on the identified stress and the opportunities available. Ideally, actions are designed to address the source of the stress (AFWA 2011). Conservation actions must also address habitat integrity and ecosystem processes. This includes conserving or preserving intact and functional habitats, protecting or restoring aquatic resources and maintaining and restoring connectivity between habitats (AFWA 2012, Byers and Norris, 2011).

#### Conservation Focus Areas and Action Plans

The SWAP provides a broad framework for conservation across West Virginia. However, wildlife species are concentrated in different parts of the state and exposed to multiple stresses at state, regional and local scales. Conservation Focus Areas (CFAs) are specific regions in the state where SGCNs are concentrated, addressable threats are identified and where feasible opportunities exist for focused actions that will achieve success. In completing the 2015 SWAP, WVDNR defined 21 CFAs across the state based on these factors. Map 1 on the following page illustrates the CFAs in West Virginia.

In addition to conservation actions at the statewide level, the 2015 SWAP envisioned that planning at the CFA level would be necessary to fully implement successful conservation and to further define conservation actions and measurable outcomes for most SWAP-based activities. The SWAP also notes that investing conservation resources in the CFAs could increase the potential for collaboration with partners and landowners, as well as the efficiency and effectiveness of conservation on the ground. CFA Action Plans have been developed to identify priority SGCN from each taxa group in each major habitat type, key stresses in those habitats and actions that will effectively secure or protect priority species and their habitats within the CFA. The Plans also identify public lands that can provide opportunities for conservation in collaboration with public land managers. Because many SGCN and their habitats occur on private property within CFAs, conservation actions will require collaboration with private landowners, as well as partner organizations and stakeholder groups. Many local partners have relations with landowners as well as the expertise, capacity, resources and funding to plan and implement the actions listed in CFA Action Plans. CFA planning engages local partners and stakeholders at a scale where collaboration can increase resources (funding, capacity) available for conservation action. WVDNR has engaged a working group of local partners in developing each CFA Action Plan and intends to facilitate, guide and support partner efforts in planning, implementation and evaluation of conservation actions to implement the plans.

Map 1. Conservation Focus Areas in West Virginia.



#### Climate Change and Resilience

The 2015 SWAP lists climate change as a substantial threat to wildlife and plant populations, noting several recent studies. For example, an assessment of the relative vulnerability to climate change of 185 animal and plant species in West Virginia (Byers and Norris, 2011) identified natural and anthropogenic barriers to movement and dispersal, and physiological thermal and hydrological niches occupied by some species as risk factors correlated with vulnerability to climate change. Over half of the species assessed were determined to be vulnerable to climate change. Both this study and the SWAP identify climate change as a stressor particularly for cool and coldwater fish, mollusks, plants, terrestrial salamanders and many species associated with wetlands and high elevation ecosystems. The SWAP lists habitat shifts and alterations as statewide stresses for terrestrial SGCNs and it lists increasing frequency and severity of droughts, storms and flooding and temperature extremes as statewide stresses for aquatic SGCN and habitats. The SWAP notes that even within taxonomic and habitat groupings, species may respond differently to climate change based on their sensitivity to factors such as temperature, moisture and seasonal triggers. Because climate change acts in tandem with other stresses on wildlife and habitat, the SWAP suggests that actions to address those other stresses could decrease their vulnerability to climate change. Varying conditions among CFAs means actions to address climate impacts should be tailored to each CFA, emphasizing restoration and expansion of vulnerable habitat types in some areas, or reducing habitat fragmentation in

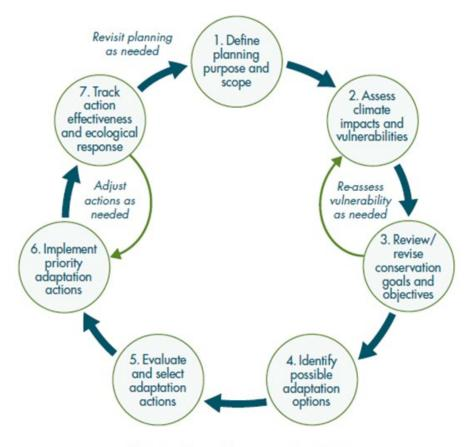
others. The SWAP suggests that efficient approaches to maintaining broad suites of species include maintaining functioning ecological systems, landscapes that are resilient to the effects of climate change and ecological connectivity within and between landscapes. Rather than a species-specific approach, the SWAP therefore seeks to address climate change broadly through additional vulnerability assessments for select species, statewide actions to reduce additional stresses on SGCNs and their habitats, and more geographically focused actions in Conservation Focus Areas (CFAs). CFAs are an appropriate scale to promote climate resilience by identifying local actions to relieve stresses on SGCN, restore or expand vulnerable habitats, and maintain ecosystems process, landscape resilience and habitat connectivity.

#### Monitoring and Adaptive Management

Monitoring of SGCNs and their habitat is essential to establish better baseline data about species distribution, abundance and population trends. The SWAP calls for monitoring of species and habitat trends across the state, along with more-intensive monitoring within CFAs through collaboration with local partners to gain more area-specific data and to address local threats with targeted conservation actions.

Beyond monitoring SGCNs and their habitat, successful wildlife conservation in CFAs will require monitoring the effectiveness of conservation actions and adapting those actions accordingly. The SWAP envisions monitoring the results of conservation actions at the CFA level, and that CFA-level plans should incorporate measurement and monitoring protocols integrated with conservation actions themselves. Effectiveness measures indicate progress to date and whether the expected results are being realized. Conservation actions should be designed with enough specificity that project impacts and performance can be measured but broadly enough to benefit multiple species and engage partners. Success may be measured by the amount of protected or restored habitat, by stability or increase in populations, or by the acquisition of the information required to make informed conservation decisions. Another measure of success is the amount of "buy-in" or participation by conservation partners in the public and private sectors. Conservation partners, especially those operating through grant funding or those following conservation agency protocols, may already have metrics for accomplishment/success that are used for their own reporting requirements. Furthermore, accountability and transparency to funding sources, partners and the public are essential for program success.

Adaptive management also requires monitoring of climate change impacts on species and their habitats, as well as the success of conservation actions. In common terms, climate adaptation may be thought of as preparing for, coping with, or adjusting to climatic changes and their associated impacts (Stein et al., 2014). Frameworks such as the Climate Smart Conservation Cycle illustrated below (from Stein et al., 2014) can be used to plan, implement and monitor conservation actions to enable wildlife to adapt to a changing climate. Planning conservation actions to implement this plan should consider climate impacts to species and habitats, WVDNR's ongoing vulnerability assessments and field surveys to further document population trends, distribution and abundance of priority species and the options to build the resilience of each major habitat type listed in this Action Plan. Information on site conditions and project plans provided by partners and landowners should also be considered. This will require careful coordination among WVDNR and local stakeholders.



Climate-Smart Conservation Cycle
A General Framework for Adaptation Planning and Implementation
Stein et. al. 2014

#### Organization of this Action Plan

This CFA Action Plan will begin by introducing the CFA, including an overview of the landscape, terrestrial and aquatic habitats, species of greatest conservation need, distinctive stresses and broad conservation actions, potential partners and lands protected by public ownership or conservation easements. The plan then reviews the conservation goals and lists priority species identified by WVDNR specialists based on factors such as their abundance, population trends and opportunities for conservation within the CFA. The plan is then divided by major habitat type, including forest and woodland habitats, rock outcrops, cliffs and talus and shale barren habitats, aquatic, floodplain and riparian habitats, karst and cave habitats, and developed and agricultural habitats. For each major habitat type the plan lists priority species, stresses effecting those species and actions to alleviate those stresses. The plan also identifies climate stresses impacting each major habitat type and lists potential actions to boost their resilience. The plan provides a roadmap for implementation and monitoring of conservation actions for each major habitat type and brief statements about other human benefits that may be generated by the proposed actions. The plan also describes a regional network of resilient and connected landscapes spanning multiple habitat types that enable wildlife species to adapt and shift to a changing climate and provides an implementation plan for landscape resilience and connectivity. The conclusion provides a summary of the priority habitats for conservation, describes the importance of integrating conservation

#### How to use this plan

Implementation of this Action Plan will rely upon voluntary actions by local stakeholders including landowners, public agencies and partner organizations, and collaboration between them to conserve wildlife species and their habitat. The role of WVDNR in implementing this plan is to provide local stakeholders with information, guidance, assistance and support to develop, implement and monitor conservation actions and facilitate stakeholder collaboration.

Local stakeholders can use this plan for many purposes, including the following:

- Identify priority wildlife species, rare plant communities and their habitats and the resilient and connected landscapes that can enable species to shift in response to changing conditions.
- Work with relevant agencies to develop strategies to avoid, minimize and mitigate for impacts to priority species, their habitats and the resilient and connected landscapes.
- Identify stresses on priority species in specific habitats, conservation actions that can alleviate those stresses, monitoring protocols to evaluate success, and partners who can provide assistance.
- Understand climate impacts on wildlife habitat and actions to boost habitat resilience.
- Plan and implement conservation actions to boost habitat resilience and enable wildlife to adapt to climate change.
- Design and implement monitoring protocol to evaluate the success of conservation actions.
- Inform and provide rationale for activities being proposed in grant or permit applications.
- Integrate priority species, habitat and climate resilience into other local project plans.

The information provided in this Action Plan is constantly evolving. Local stakeholders are encouraged to seek additional information and assistance from WVDNR to:

- Confirm whether specific priority wildlife species and habitats are present at specific sites
- Understand species and habitat vulnerability to climate change
- Further define or confirm stresses on wildlife species and habitats
- Tailor proposed wildlife conservation actions to alleviate stresses
- Consider adaptation options to boost habitat resilience to climate change
- Develop effective strategies to monitor and evaluate project success

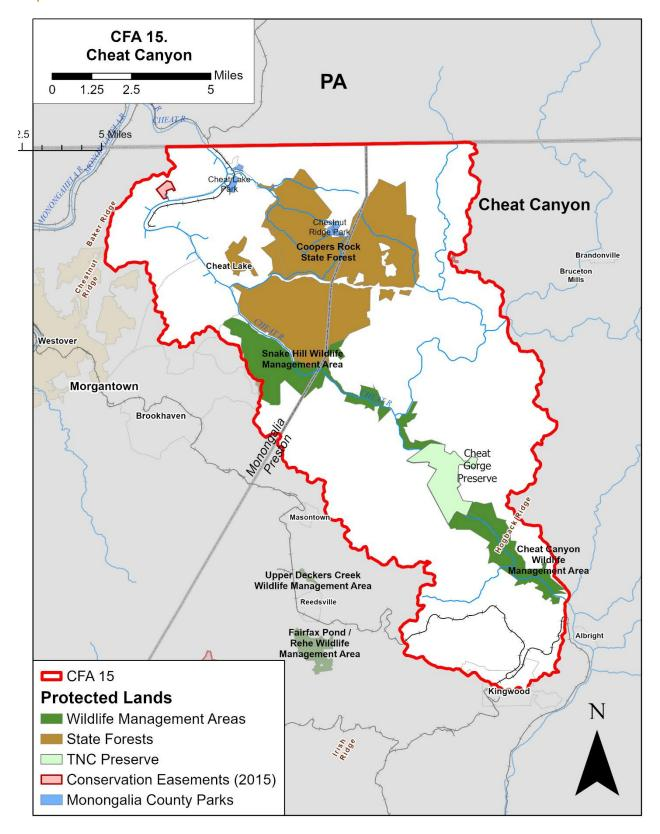
### **Cheat Canyon Conservation Focus Area**

#### Overview

Cheat Canyon is a steep, narrow gorge along the main stem of the Cheat River, with cliff faces of mostly Pottsville sandstone and steep, forested slopes. A layer of Greenbrier limestone is exposed in the lower reaches of the canyon and contains several caves. Terrestrial habitats in the canyon are mostly Mixed Mesophytic Forests surrounding a narrow zone of River Floodplains. The surrounding upland areas are rolling, mid-elevation, hilly plateaus, culminating in Chestnut Ridge (2,600 feet), which are on the western edge of the Allegheny Mountains Ecoregion. Forests on the rolling uplands are mostly Dry Mesic Oak Forests and Northern Hardwood Forests. The uplands are dissected by several drainages, the largest of which is Big Sandy Creek. The main stem Cheat River is dammed into Cheat Lake, which backs into the lower reaches of the canyon.

This Conservation Focus Area (CFA) is primarily forested and used for timber production and low intensity, dispersed recreational activities such as hunting and hiking. Scattered small farms and residential communities occur on the uplands. There are legacy deep and surface mines throughout the area. Some limestone quarrying occurs and gas development is increasing. Because of the presence of federally protected species, timber harvesting and more intensive recreational activities such as mountain biking and rock climbing are not allowed in portions of the river gorge. Cheat Lake supports a variety of recreational activities including fishing and boating.

Map 2. Overview



#### Habitats

Cheat Canyon CFA includes a variety of terrestrial, aquatic and subterranean habitat types.

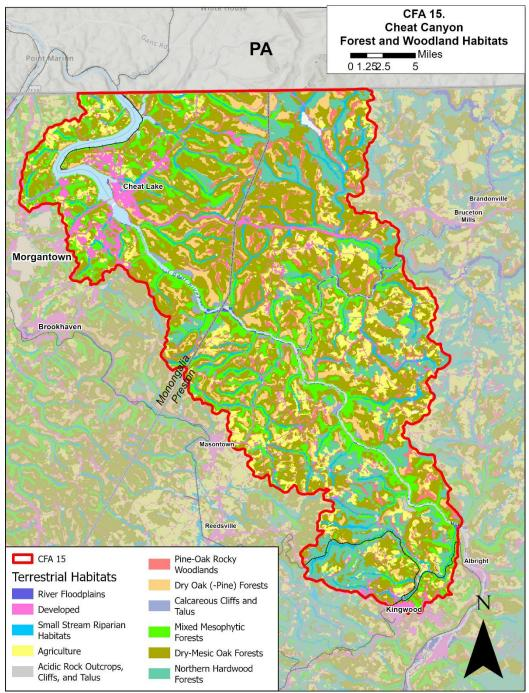
#### **Terrestrial Habitats**

Fourteen of the habitat types described in the SWAP are present in this CFA. Terrestrial habitats are described in Chapter 3 of the 2015 SWAP. Developed areas are concentrated around Bluefield, Dry Oak (-Pine) Forests along the East River valley and Dry Calcareous Forests, Woodlands and Glades are found along the lower slopes of East River Mountain, with Dry-Mesic Oak Forests along its ridge.

Table 1. Terrestrial Habitat Summary

Habitat Type	Acres in CFA	% of CFA Area	% of WV Total fo Habitat Type
Acidic Rock Outcrops, Cliffs, and Talus	160	0.18%	0.18%
Agriculture	9,137	10.49%	0.64%
Anthropogenic <u>Shrubland</u> & Grassland	0	0.00%	0.00%
Calcareous Cliffs and Talus	381	0.44%	4.13%
Developed	6,896	7.92%	0.61%
Dry Calcareous Forests, Woodlands, and Glades	0	0.00%	0.00%
Dry Oak (-Pine) Forests	7,624	8.75%	0.31%
Dry- <u>Mesic</u> Oak Forests	31,827	36.54%	0.64%
Heath-Grass Barrens	0	0.00%	0.00%
High Allegheny Wetlands	0	0.00%	0.00%
Mixed Mesophytic Forests	11,906	13.67%	0.40%
Montane Red Oak Forests	0	0.00%	0.00%
Northern Hardwood Forests	9,073	10.41%	0.91%
Pine-Oak Rocky Woodlands	2,665	3.06%	3.49%
Red Spruce Forests	0	0.00%	0.00%
River Floodplains	353	0.40%	0.29%
Shale Barrens	0	0.00%	0.00%
Sinkhole and Depression Ponds	0	0.00%	0.00%
Small Stream Riparian Habitats	4,251	4.88%	0.86%
Unresolved	2,838	3.26%	2.43%
Totals	87,111	100.00%	

Map 3. Terrestrial Habitats



#### **Aquatic Habitats**

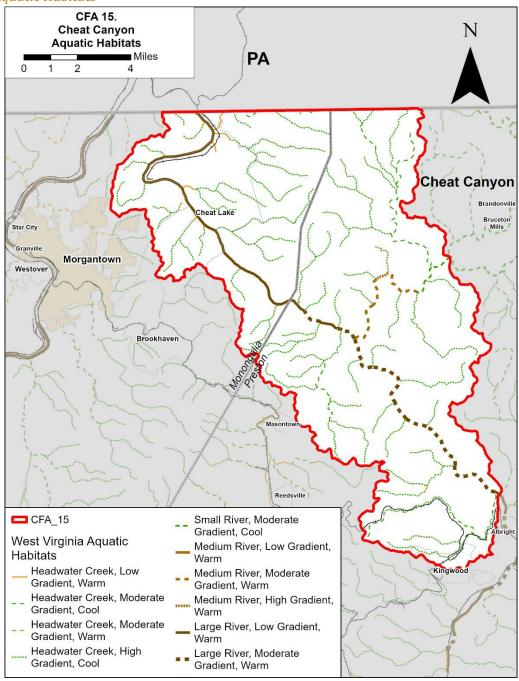
Six of the aquatic habitat types described in the SWAP are present within the Cheat Canyon CFA. Almost 90% of the streams in the CFA are headwaters creeks. Cool, high-gradient or moderate-gradient headwater streams flow directly into the Cheat and Big Sandy Rivers. The Cheat River in this CFA begins as a warm, moderate-gradient, large river and becomes a warm, low-gradient, large river. The Big Sandy River in this CFA flows from a warm, moderate-gradient, small river to a warm, moderate-gradient, medium river.

Table 2. Aquatic Habitat Summary

Habitat Type	Acres in CFA	% of CFA Area	% of WV Total for Habitat Type
Headwater Creek, Low Gradient, Warm	3	1.58%	0.56%
Headwater Creek, Moderate Gradient, Cool	20	10.21%	0.92%
Headwater Creek, Moderate Gradient, Warm	1	0.43%	0.02%
Headwater Creek, High Gradient, Cool	140	71.05%	2.24%
Small River, Moderate Gradient, Cool	2	1.07%	0.45%
Medium River, Low <u>Gradient, Warm</u>	0	0.01%	0.01%
Medium River, Moderate Gradient, Warm	5	2.32%	1.32%
Medium River, High Gradient, Warm	1	0.26%	13.00%
Large River, Low Gradient, Warm	15	7.36%	2.50%
Large River, Moderate Gradient, Warm	11	5.71%	10.28%
Totals	197	100.00%	

12

Map 4. Aquatic Habitats



## Species of Greatest Conservation Need

Table 3 lists the number of SGCN in each taxa listed in the SWAP for the Cheat Canyon CFA.

Table 3. Species Summary by Taxa

Таха	# SGCN
Amphibians	11
Birds	25
Butterflies and Moths	3
Cave Invertebrates	6
Dragonflies and Damselflies	2
Fish	1
Mammals	5
Mussels	8
Plants	11
Reptiles	5
Snails	14
Totals	91

This Action Plan will list the priority SGCN in each major habitat type in the CFA.

#### **Distinctive Stresses**

The 2015 SWAP identifies several general stresses affecting SGCN and habitat in this CFA:

Upland habitats, especially in the canyon are threatened by

- Timber harvesting which threatens the rocky habitats of the Flat-spired Three-toothed Land Snail and other SGCN.
- Recreational activities (rock climbing, mountain biking, etc.) which can impact the sensitive habitats in the canyon.
- Energy development (gas wells and pipelines) may fragment remaining forested areas.

Aquatic habitats are particularly impacted by

- Acid mine drainage.
- Runoff (sediment and other pollution).
- Energy development (pipelines crossing streams and rivers).

Since the 2015 SWAP, residential and commercial development have also increased in the CFA. In addition to this list of general stresses, this Action Plan will list more specific local stresses affecting priority SGCN in each major habitat type.

#### **Conservation Actions**

To address these stresses, the 2015 SWAP recommended these main types of actions in the CFA, listed below.

- Collaborative Conservation Action Engage and partner with the recreational community (rock climbers) to help reduce and avoid impacts to rocky habitats.
- Terrestrial (Forested) Habitat Conservation Partner with state forest and private land managers to implement forest management plans that benefit forest interior and early successional habitats.
- Aquatic Habitat Restoration Support and partner with watershed groups working to eliminate effects from acid mine drainage in the Cheat River.
- Land Protection Coordinate with the active land trust and farmland protection community to protect canyon habitats, upland habitats, and subterranean resources through conservation easements.

This Action Plan will also list more specific conservation actions to address the stresses affecting priority SGCN in each major habitat type.

#### **Potential Partners**

The 2015 SWAP lists many potential partners for landowners and others interested in wildlife conservation in the CFA, including:

• WV Department of Environmental

Protection.

- WV Division of Forestry,
- Friends of the Cheat
- West Virginia University
- Coopers Rock Foundation
- The Nature Conservancy
- The Conservation Fund

- West Virginia Land Trust
- Appalachian Mountain Joint Venture
- West Virginia Geologic and Economic Survey
- West Virginia Master Naturalists
- The rafting community

With an established "constituency", conservation partners can provide direct outreach to landowners and key stakeholders interested in wildlife conservation. The WVDNR will engage with these and other partners in regular face-to-face meetings and planning workshops during CFA planning, planning and implementation of conservation actions, and monitoring effectiveness. In many cases partners may assume a lead role in implementing the conservation actions. Appendix 5 lists the types of programming and assistance each partner provides to landowners. Specific partners are also listed along with conservation actions supported through their programs in the implementation plan for each habitat type.

#### **Protected Lands**

Public lands that may provide significant opportunities for wildlife conservation include:

- Snake Hill and Cheat Canyon WMAs
- TNC Charlotte Ryde Preserve (managed as part of Cheat Canyon WMA)
- WVLT Preserves (Name)
- Cooper's Rock State Forest\*
- Chestnut Ridge and Cheat Lake Parks

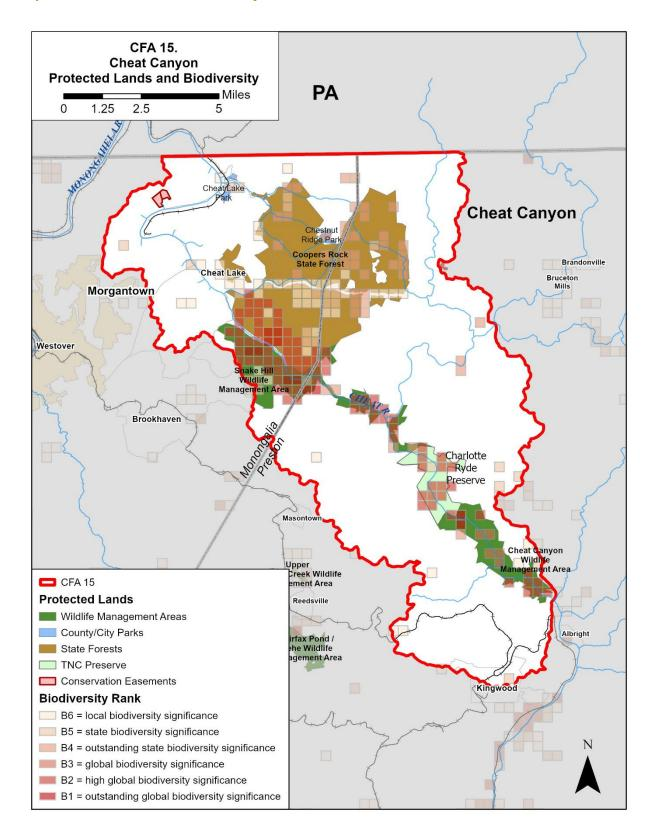
\*WV State Parks manages visitor facilities at Cooper's Rock State Forest, and WVU manages the northern portion as a research forest (**VERIFY**).

These public lands provide important wildlife habitat and are managed for conservation or other compatible goals. Appendix 3 lists habitat types occurring in each of the public lands within this CFA. WVDNR will work with public land managers to identify opportunities to plan and implement conservation actions that address stresses in these habitats and support priority SGCN. On state lands, this can include protection of important ecosystems, habitats, SGCN populations or plant communities through designation as State Natural Areas. City and county-owned public lands may also be managed to benefit wildlife and habitat.

Map 5 shows the location of these protected lands in the CFA, based on data provided in 2015 by The Conservation Fund (TCF), USGS Gap Analysis Program (GAP), The Nature Conservancy (TNC) and the National Conservation Easement Database (NCED). It also shows known occurrences of SGCNs and rare plant communities over a 1-kilometer grid and the biodiversity rank (including global, state, or local significance) of those occurrences, as generated by WVDNR in 2017. This map illustrates that most SGCN and rare plant communities occur on the protected lands and there may be opportunities for WVDNR to protect them there. Some documented SGCN occurrences and rare plant communities also occur on private land outside of protected lands. This indicates how important it is for WVDNR and other partners

to work with landowners to restore and protect biodiversity on private lands. Appendix 5 lists partners and programs that provide assistance to private landowners in wildlife conservation.

Map 5. Protected Lands and Biodiversity



#### **Action Plan for the Conservation Focus Area**

#### **Conservation Goals**

This CFA Action Plan is an extension of the State Wildlife Action Plan. While it is driven by local issues, the overarching goals remain the same. These include:

- 1. Halt the decline of at-risk species and thus avoid the need for federal listing as threatened or endangered
- 2. Assist with the recovery of federally listed species
- 3. Keep the common species common
- 4. Conserve the full array of habitat types and biological diversity in the state

The WVDNR will collaborate with agency partners, non-governmental organizations and the public to address threats to Species of Greatest Conservation Need, key habitats and unique communities.

#### **Priority Species**

Effectiveness and efficiency are paramount in targeting actions in CFAs and specifically addressing every SGCN present in the CFA is not feasible. From the list of SGCNs documented in the CFA as provided in the SWAP, WVDNR biologists selected priority species for conservation action that represent the best opportunity for successful conservation based on:

- Their conservation status and known trends globally, across the state and in the CFA
- The degree of dependence of each species on habitats within the CFA
- The degree to which conservation activities to protect targeted species will also benefit a suite of other species occupying the same habitat or niche
- Conservation opportunities and likelihood of conservation success in the CFA

Table 4 lists SGCNs that were selected as priorities within the CFA based on the above criteria.

Additional field surveying and information is needed to document and monitor the distribution, abundance and population trends of these priority species in the habitats where they occur, and to assess their vulnerability to climate change. This work is ongoing.

Table 4. Priority Species in the CFA

Таха	Scientific Name	Common Name	S Rank	G Rank
Amphibians	Aneides aeneus	Green Salamander	S3	G3G4
Amphibian	Cryptobranchus alleganiensis	Eastern Hellbender	S2	G3G4
Amphibians	Necturus maculosus	Mudpuppy	S4	G5
Birds	Ammodramus henslowii	Henslow's Sparrow	S1B	G4
Birds	Antrostomus vociferus	Eastern Whip-poor-will	S3B	G5
Birds	Bonasa umbellus	Ruffed Grouse	S3B,S3N	G5
Birds	Buteo platypterus	Broad-winged Hawk	S3B	G5
Birds	Hylocichla mustelina	Wood Thrush	S3B	G5
Birds	Scolopax minor	American Woodcock	S3B	G5
Birds	Setophaga cerulea	Cerulean Warbler	S2B	G4
Birds	Spizella pusilla	Field Sparrow	S3B	G5
Birds	Vermivora chrysoptera	Golden-winged Warbler	S1B	G4
Birds	Vermivora cyanoptera	Blue-winged Warbler	S3B	G5
Butterflies & Moths	Pieris virginiensis	West Virginia White	S2	G3?
Dragonflies & Damselflies	Cordulegaster erronea	Tiger Spiketail	S2	G4
Dragonflies & Damselflies	Gomphus fraternus genus Gomphurus	Midland Clubtail	S2	G5
Fish	Notropis ariommus	Popeye shiner	S2	G3
Plants	Carex careyana	Carey's Sedge	S1	G4G5
Plants	Gymnocarpium appalachianum	Appalachian Oak Fern	S2	G3
Plants	Juncus dichotomus	Forked Rush	S1	G5
Plants	Malaxis bayardii	Bayard Long's Adder's Mouth	SH	G1G2
Plants	Marshallia grandiflora	Monongahela Barbara's- buttons	S2	G2
Plants	Najas gracillima	Slender Waternymph	S2	G5?
Plants	Packera paupercula	Balsam Ragwort	S2	G5
Plants	Panicum flexile	Wiry Panicgrass	S1	G5

Таха	Scientific Name	Common Name	S Rank	G Rank
Plants	Populus balsamifera ssp. balsamifera	Balsam Poplar	S1	G5T5
Plants	Potamogeton tennesseensis	Tennessee Pondweed	S2	G2
Plants	Pycnanthemum muticum	Clustered Mountainmint	S1	G5
Plants	Sagittaria calycina var. calycina	Long-lobe Arrowhead	S2	G5T5?
Plants	Solidago patula var. patula	Roundleaf Goldenrod	S1	G5T5
Plants	Symphyotrichum laeve var. concinnum	Smooth Blue American- aster	S2	G5T4
Plants	Trifolium stoloniferum	Running Buffalo Clover	S3	G3
Plants	Vitis rupestris	Sand Grape	S2	G3
Plants	Woodwardia areolata	Netted Chainfern	S2	G5
Reptiles	Crotalus horridus	Timber Rattlesnake	S3	G4
Reptiles	Terrapene carolina carolina	Eastern Box Turtle	S5	G5T5
Snails	Triodopsis platysayoides	Flat-spired Three-toothed Landsnail	S1	G1

S Rank (State Rank) and G Rank (Global Rank) Conservation Status: 1= Critically Imperiled, 2 = Imperiled, 3 = Vulnerable, 4 = Apparently Secure, 5 = Secure, NR = Not Ranked, T = Subspecies or Varieties, B = Breeding, N = Non-breeding, S#S# or G#G# indicates range of uncertainty of conservation status.

#### Forest and Woodland Habitats

Dry-Mesic Oak Forests cover 36% of the CFA and represent the largest proportion of forest habitat types, followed by Mixed Mesophytic Forests covering about 13% and Northern Hardwood Forests covering about 10% of the CFA. Map 6 and 7 display forest habitat types and intact forest patches (based on the Appalachian and Mid-Atlantic Forest Patch Dataset compiled by The Nature Conservancy in 2011) with biodiversity within the CFA. The diversity of forest types across elevational gradients provides great opportunities for their conservation within larger forest patches and requires careful management tied to specific site conditions and forest stand characteristics. Intact forest patches provide core habitat for a significant proportion of SGCN and rare communities, as well as a matrix of forest habitat types and large corridors within which forest species may shift and adapt to climate change. The largest remaining forest patch occurs along the southern part of Cheat Canyon. The remainder of the CFA is covered by smaller, more fractured forest patches. Map 7 also illustrates the location or acidic and calcareous rock outcrop, cliff and talus habitats. The southern portion of Cheat Canyon contains several acidic and calcareous rock outcrops, and there are also calcareous rock habitats along the northern portion of Cheat Canyon. Some biodiversity occurrences seem to coincide with these rare rock habitats, but many appear concentrated within fragmented forest areas where they may be vulnerable to disturbance.

#### **Priority Species**

The table below lists priority species in the CFA associated with forest and woodland habitats.

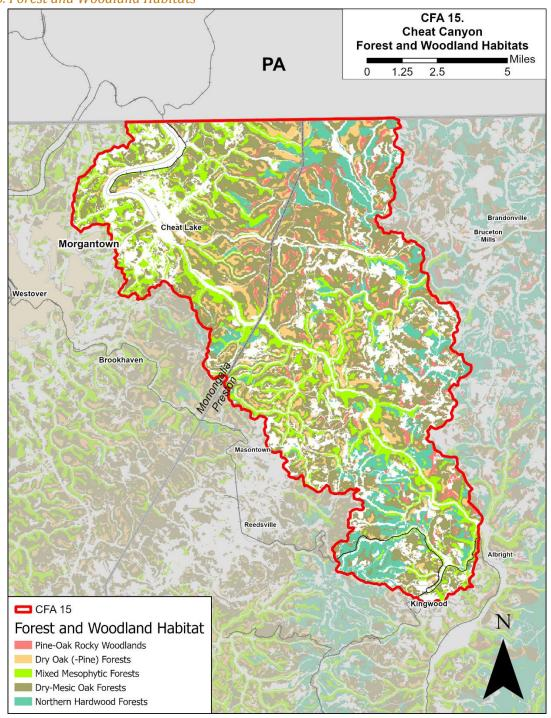
Table 5. Priority Species in Forest and Woodland Habitats.

Таха	Scientific Name	Common Name
Amphibians	Aneides aeneus	Green Salamander
Amphibian	Cryptobranchus alleganiensis	Eastern Hellbender
Birds	Antrostomus vociferus	Eastern Whip-poor-will
Birds	Bonasa umbellus	Ruffed Grouse
Birds	Buteo platypterus	Broad-winged Hawk
Birds	Hylocichla mustelina	Wood Thrush
Birds	Scolopax minor	American Woodcock
Birds	Setophaga cerulea	Cerulean Warbler
Birds	Vermivora chrysoptera	Golden-winged Warbler
Birds	Vermivora cyanoptera	Blue-winged Warbler
Butterflies and Moths	Pieris virginiensis	West Virginia White
Plants	Gymnocarpium appalachianum	Appalachian Oak Fern

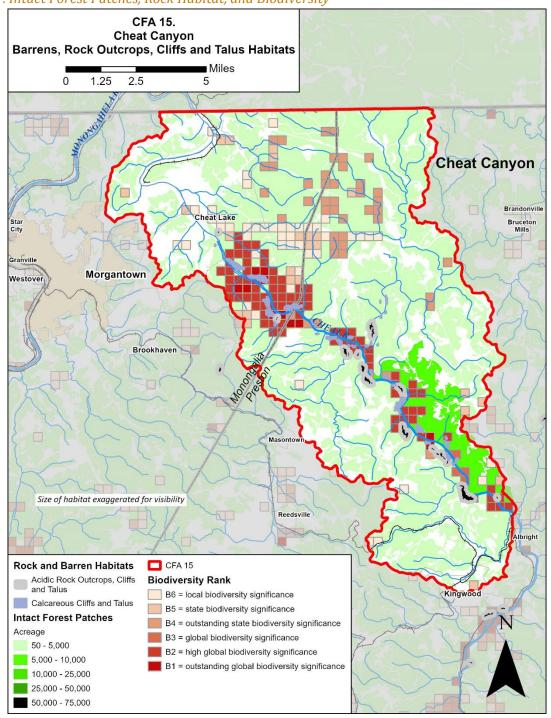
Таха	Scientific Name	Common Name
Plants	Malaxis bayardii	Bayard Long's Adder's Mouth
Plants	Symphyotrichum laeve var. concinnum	Smooth Blue American-aster
Reptiles	Crotalus horridus	Timber Rattlesnake
Reptiles	Terrapene carolina carolina	Eastern Box Turtle
Snails	Triodopsis platysayoides	Flat-spired Three-toothed Land Snail

Large, intact forest blocks support many forest interior breeding birds, including Wood Thrush, Broadwinged Hawk and Cerulean Warbler. Early-successional forest habitats support Golden-winged Warbler, Blue-winged Warbler and Ruffed Grouse. Eastern Whip-poor-will can be found in forests with open understories or around agricultural areas. Green Salamanders and Flat-spired Three-toothed Land Snails are found around acidic rock outcrops, cliffs and talus.

Map 6. Forest and Woodland Habitats



Map 7. Intact Forest Patches, Rock Habitat, and Biodiversity



#### **Habitat Stresses and Conservation Actions**

Table 7 lists stresses impacting species in forest and woodland habitats, and conservation actions landowners and partners can take to address those stresses. Maintaining a diverse population of forest birds requires dynamic forest landscapes with mosaics of age classes, structural and spatial complexity. Efforts to manage and restore both early-successional and late-successional, interior forest habitats are needed for many SGCN. Interior forest birds are threatened where there is an overabundance of deer browsing in the understory, forest fragmentation and related brood parasitism and nest predation, and a lack of forest heterogeneity on a landscape scale. Direct stresses include road collision mortality (Eastern Box Turtle, Whip-poor-Will and Broad Winged Hawk), disease (Eastern Box Turtle and Ruffed Groused), illegal collection and persecution (Green Salamander, Eastern Box Turtle, Timber Rattlesnake. American Woodcock may be stressed if the decline in migrants increases hunting pressure on the breeding population. Rare plants are stressed by hydrological changes, ground disturbance or trampling.

Table 7. Stresses and Actions in Forest and Woodland Habitats:

Habitat Stress	Conservation Action	
Development and forest fragmentation resulting in poor water quality and disturbance of rare and important habitats	Maintain and protect forest cover and hydrology, especially around caves, springs, calcareous rock and other rare habitat features	
Invasive plants related to forest fragmentation, climate change- especially garlic mustard (butterflies)	Maintain forest cover, monitor and control invasive plants	
Early successional habitat: deforestation, forest maturation, fire suppression	Use forest management and prescribed fire to promote early-successional habitat across 15-20% of forested landscapes and structural complexity, including gaps with healthy native grasses, forbs, vegetative cover and snags	
Mature forest: deforestation, fragmentation, poor forest structure	Protect mature forest and promote structural complexity: old growth, small openings with well-developed understories, snags and decaying logs	
Lack of open understory for Whip-poor-will	Use forest management and prescribed fire to promote open understories	
Deer browse impacting forest structure	Manage local deer populations where abundant	
Collision mortality on roads (Broad-winged Hawk, Eastern Whip-poor-will, Eastern Box Turtle)	Install road signage where abundant	

Habitat Stress	Conservation Action
Impacts from recreational climbing (Green Salamander)	Protect buffers and restrict climbing from around rocky outcrops and known habitat
Impacts from off-road vehicles (Flat-spired Three-toothed Land Snail)	Continue ORV prohibition, monitoring, develop management plan
Hydrological changes, ground disturbance, recreational use or trampling (rare plants)	Habitat protection and recreation management

#### Climate Change and Habitat Resilience

The Central Appalachian Forest Ecosystem Vulnerability Assessment (Butler et al., 2015) describes many potential impacts of climate change on forests in the region. Likely impacts include increased temperatures (especially during the summer and fall), a decrease in winter snowpack, longer growing seasons, increased precipitation during spring and even greater decreases in precipitation during summer and fall, more frequent heavy precipitation events and increasing frequency and severity of storms. These impacts will likely lead to changing soil moisture patterns, increased risk of wildfire, increased damage from pests and pathogens, and increased extent and abundance of invasive plants. Habitat for northern species is likely to decline. Tree seedlings will likely be more vulnerable to climate change impacts than mature trees. Forest ecosystems lacking a diversity of species, age classes and genotypes may be more susceptible to climate change than those with greater diversity. Forest species in fragmented landscapes will have less opportunity to migrate across the landscape in response to changing conditions. Ecological communities tied to specific hydrological conditions or geologic features may also be unable to migrate. Urban areas and impervious cover can exacerbate the effects of increasing temperatures and heavier precipitation. However, ecosystems within areas of high landscape complexity, including a diversity of topography and microhabitats, may be more able to persist and adapt in response to climate change.

The 2015 assessment also described likely impacts to specific forest types. Dry-Mesic Oak Forests support a large number of tree species over a diversity of terrain and many of the tree species are tolerant of drought and fire, providing some resilience to climate change. However, drought may increase susceptibility to forest pests and pathogens, and drought as well as disturbances from stronger storms may enable the spread of nonnative invasive plants. Intense fires or droughts, combined with other stressors, could increase mortality of some species.

Dry Oak-Pine Forests and Pine-Oak Rocky Woodlands are adapted to heat, drought and fire, and may benefit from climate change. However, droughts may increase susceptibility to forest pests and pathogens, and enable nonnative invasive plants to outcompete native herbs and shrubs, providing additional fuel for fires and increasing fire intensity. Forest pests, pathogens and invasive plants need to be carefully managed to build resilience to climate change.

Northern hardwood forests may be particularly impacted by climate change. Increased heat and moisture stress in summer and fall may interact with acid deposition as well as increases in insect pests and pathogens, storm disturbance and wildfires to stress these forests, reducing species diversity and coverage. Cool, moist sites within areas of complex topography may provide some refuge and buffer the effects of climate change.

Some changes in forest composition and structure are likely to occur over time as these different forest types adapt and adjust in response to changes in climate. Conservation actions to reduce existing stresses on forests will aid in building their resilience. Protecting large forest blocks in areas with complex topography and maintaining natural cover linkages between them, may further enable their adaptation and shifting distribution across the landscape.

Table 8 provides a summary of climate stresses on forest habitats and actions which could boost their resilience (Swanston et al., 2016). While climate stresses are listed separately, forest and woodland habitats are often impacted by multiple climate stresses occurring simultaneously and actions to boost habitat resilience are intended to address multiple climate stresses. Many of these actions resemble previously listed conservation actions to reduce stress on priority species, meaning that they could have positive outcomes for priority species as well as habitat resilience. WVDNR, land managers, landowners and partners can select the actions best suited to their specific site conditions, management goals and objectives, from the list below or other sources.

Table 8. Climate Stresses and Resilience Actions in Forest and Woodland Habitats

Climate Stresses	Habitat Resilience Actions	
<ul> <li>Increased spring and summer temperatures</li> <li>Increased risk of drought and wildfire</li> <li>Increased frequency and severity of storms</li> <li>Increased competition from nonnative invasive species, pests and pathogens</li> </ul>	<ul> <li>Restore or maintain fire in fire-adapted ecosystems</li> <li>Manage deer populations to promote regeneration</li> <li>Promptly revegetate sites after disturbance, prevent the introduction and establishment of invasive plants and remove existing invasive plants</li> <li>Promote diversity of native species and age classes through planting and silviculture</li> <li>Protect habitat refugia for rare plant communities and forest types dependent on unique soils, such as calcareous forests, woodlands and glades</li> <li>Protect forest reserves in areas of high biological diversity or priority species</li> <li>Reduce forest fragmentation</li> <li>Maintain or restore large patches and corridors of forest habitat</li> <li>Restore native forest vegetation on degraded lands within and adjacent to forested areas</li> </ul>	

### Implementation Plan

WVDNR will work with interested partners and landowners to plan, implement and measure the effectiveness of conservation actions to benefit priority species in forest and woodland habitats.

Table 9. Implementation Plan for Forest and Woodland Habitats

Action	Partners	Effectiveness Measures
Forest Habitat, Reserve and Corridor Protection (including buffers around rocky outcrops):  Conservation Easements Land Acquisition Natural Area designation on state-owned lands	<ul> <li>County Farmland Protection Boards</li> <li>OHCF, TCF, TNC, WVLT</li> <li>Public Land Managers</li> <li>WVDNR</li> <li>WVDOF Forest Legacy</li> </ul>	<ul> <li>Acres of habitat protected</li> <li>Abundance and diversity of priority species and habitats</li> </ul>
Manage forests at landscape scale for diversity of native species and age classes, structural and spatial complexity appropriate for the forest type	<ul> <li>AMJV</li> <li>Consulting Foresters</li> <li>NWTF and RGS</li> <li>Public Land Managers</li> <li>USDA NRCS</li> <li>WVDOF</li> <li>WVU Extension</li> </ul>	<ul> <li>Acres of habitat restored for priority species</li> <li>Before and after comparison: abundance and diversity of priority species</li> </ul>
Forest Planning and Management  Land Use Plans Forest Management Plans Forest Carbon Programs Cost-Share Programs Sustainable Forestry Certification Programs USDA NRCS Climate Smart Forestry Activities	<ul> <li>AFF</li> <li>AFTS, FSC, SFI</li> <li>Consulting Foresters</li> <li>Forest Carbon Programs</li> <li>Planning Commissions</li> <li>Public Land Managers</li> <li>USDA NRCS</li> <li>WVDOF</li> </ul>	<ul> <li>Acres of habitat protected for priority species</li> <li>Abundance and diversity of priority species and habitats</li> </ul>
Restore native forest vegetation on adjacent deforested lands through planting and silviculture	<ul> <li>Consulting Foresters</li> <li>Public Land Managers</li> <li>USDA NRCS</li> <li>WVDOF</li> <li>WVU Extension</li> </ul>	<ul> <li>Acres of habitat restored</li> <li>Before and after comparison: abundance, diversity and distribution of priority species</li> </ul>

Action	Partners	Effectiveness Measures
Manage deer population where abundant	<ul> <li>Private landowners</li> <li>Public Land Managers</li> <li>WVDNR (hunting licenses)</li> </ul>	<ul> <li>Change in deer population density or forest structure</li> <li>Acres of habitat restored</li> <li>Before and after comparison: abundance and diversity of priority species</li> </ul>
Forest management to promote open forest understories	<ul> <li>Consulting Foresters</li> <li>Public Land Managers</li> <li>USDA NRCS</li> <li>WVDOF, WVU</li> <li>WVU Extension</li> </ul>	<ul> <li>Acres of habitat restored</li> <li>Before and after comparison: abundance, diversity and distribution of priority species</li> </ul>
Establish NNIS BMPs for timber harvest practices  Monitor and control invasive plants, promptly revegetate disturbed sites	<ul><li>Public Land Managers</li><li>USDA NRCS</li><li>WVCA and ECD</li><li>WVDOF</li></ul>	<ul> <li>Acres of habitat protected or restored</li> <li>Before and after comparison: abundance and diversity of priority species</li> </ul>
Create or maintain early- successional habitat (ESH) to benefit wildlife species through forest management on appropriate sites.  GWWA guidelines for large forest patches with > 70% forest cover:  • Maintain ESH on 15-20% of forest at any one time, as part of shifting mosaic  • ESH should include irregular, interspersed clumps of shrubs and/or saplings, grasses and forbs, and widely spaced overstory trees (10-30% canopy cover or 20-40 ft2 residual basal area)	<ul> <li>Consulting Foresters</li> <li>NWTF and RGS</li> <li>Public Land Managers</li> <li>USDA NRCS</li> <li>WVDOF, WVU</li> <li>WVU Extension</li> </ul>	<ul> <li>Acres of habitat restored</li> <li>Before and after comparison: abundance and diversity of priority species</li> </ul>

Action	Partners	Effectiveness Measures
Improve or maintain interior forest habitat to benefit wildlife species through forest management activities on appropriate sites  CERW guidelines for large forest patches with > 70% forest cover:  Provide heterogenous stand structure and species diversity with 40-90 ft2 residual basal area of well-spaced, large diameter trees (favor white oak, hickory, sugar maple) with canopy gaps and well-developed understory vegetation. Mesic northand east-facing slopes optimal.	<ul> <li>Consulting Foresters</li> <li>Public Land Managers</li> <li>USDA NRCS</li> <li>WVDOF, WVU</li> <li>WVU Extension</li> </ul>	<ul> <li>Acres of habitat restored</li> <li>Before and after comparison: abundance and diversity of priority species</li> </ul>
Controlled burning by public agencies in fire adapted ecosystems	Public Land Managers	<ul> <li>Acres of habitat restored</li> <li>Before and after comparison: abundance, diversity and distribution of priority species</li> </ul>
Outreach to landowners to prevent illegal collection of Eastern Box Turtles, Green Salamanders, and persecution of Timber Rattlesnakes	<ul><li>USFWS</li><li>WVDNR</li></ul>	<ul> <li># landowners reached</li> <li>Before and after comparison: abundance and distribution of priority species</li> </ul>
Install signage to prevent vehicle collisions with Eastern Box Turtles, Whip-poor-Wills and Broad-winged Hawks at priority road crossings	<ul><li>WVDNR</li><li>WVDOH</li></ul>	<ul> <li># signs installed</li> <li>Before and after comparison: abundance and distribution of priority species</li> </ul>

Action	Partners	Effectiveness Measures
Restrict climbing around rocky outcrops and known Green Salamander habitat	<ul><li>Public Land Managers</li><li>WVDNR</li></ul>	<ul> <li>Acres of habitat protected</li> <li>Before and after comparison: abundance of priority species</li> </ul>
Continue ORV prohibition, monitoring, implement management plan for Flat- spired Three-toothed Land Snail	<ul><li>Public Land Managers</li><li>WVDNR</li></ul>	<ul> <li>Acres of habitat protected</li> <li>Before and after comparison: abundance of priority species</li> </ul>
Recreation management to avoid impacts to rare plants	<ul><li>Friends of the Cheat</li><li>Public Land Managers</li><li>WVDNR</li></ul>	<ul> <li>Acres of habitat protected</li> <li>Before and after comparison: abundance of priority species</li> </ul>
Public & Landowner Outreach and Demonstration	<ul> <li>Friends of the Cheat</li> <li>Public Land Managers</li> <li>USDA NRCS</li> <li>WVDEP, WVCA and Conservation Districts</li> <li>WVDNR</li> <li>WVDNR, WVDOF</li> <li>WVU Extension</li> </ul>	<ul><li># Landowners engaged</li><li># Landowners implementing actions</li></ul>

## **Human Benefits**

Actions to restore and protect forest and woodland habitat may provide human health and economic benefits for local residents and communities. These benefits include protection of water ways, water quality and drinking water sources, reduced flood damages, long-term timber production, forest carbon sequestration opportunities and hunting, wildlife viewing, tourism and recreational opportunities.

# Aquatic, Floodplain and Riparian Habitats

Diverse aquatic habitats in the CFA range from high-gradient, cool headwater streams to the Cheat River, which transitions from a large, moderate gradient, warm river to a large, low-gradient, warm river. A map of aquatic habitat types is included on Map 4. These streams and river habitats are tightly connected with their adjacent floodplains, wetlands and riparian habitats. Many plant and animal species rely on aquatic habitats such as streams, rivers and wetlands, as well as their adjacent terrestrial habitats, especially riparian areas and forests. The loss of natural floodplain habitats and riparian corridors often impacts water quality and adjacent aquatic habitat. Improving wildlife habitat in streams and rivers often requires conservation actions to improve adjacent floodplain and riparian habitats. Therefore aquatic, floodplain, wetland and riparian habitats will be addressed together.

Map 9 illustrates riparian and floodplain habitats along with biodiversity, and Map 10 illustrates mussel streams (mapped by WVDNR in 2018), exemplary wetlands (as assembled by WVDNR in 2015) and biodiversity. These areas provide core habitat and movement corridors for many of the priority species and rare plant communities listed above and are priority habitats. The Biodiversity Rank occurrences indicate that numerous SGCN and rare communities occupy stream, floodplain and riparian habitats, especially along the Cheat River and its main tributaries. River floodplain habitats occur along the Cheat River in the Canyon and the Big Sandy River. Small stream riparian habitats occur along numerous smaller streams. The Big Sandy River and a few of its tributaries are designated as high quality, State Mussel Streams.

## **Priority Species**

Table 10 lists priority species in the CFA that occur in aquatic, riparian and floodplain and wetland habitats.

Table 10. Priority Aquatic, Riparian and Floodplain Species

Таха	Scientific Name	Common Name
Amphibian	Cryptobranchus alleganiensis	Eastern Hellbender
Amphibians	Necturus maculosus	Mudpuppy
Dragonflies and Damselflies	Gomphus fraternus genus Gomphurus	Midland Clubtail
Fish	Notropis ariommus	Popeye shiner
Plants	Carex careyana	Carey's Sedge
Plants	Juncus dichotomus	Forked Rush
Plants	Marshallia grandiflora	Monongahela Barbara's-buttons
Plants	Najas gracillima	Slender Waternymph
Plants	Packera paupercula	Balsam Ragwort
Plants	Panicum flexile	Wiry Panicgrass
Plants	Populus balsamifera ssp. balsamifera	Balsam Poplar
Plants	Potamogeton tennesseensis	Tennessee Pondweed
Plants	Sagittaria calycina var. calycina	Long-lobe Arrowhead
Plants	Symphyotrichum laeve var. concinnum	Smooth Blue American-aster
Plants	Vitis rupestris	Sand Grape
Plants	Woodwardia areolata	Netted Chainfern

While past surveys have not found any freshwater mussels in the Big Sandy River, it has potential to be a refuge for freshwater mussel species within the larger Cheat River watershed. Initial field studies by WVDNR and Friends of Cheat indicate this area may be suitable for mussel re-introduction in the future.

#### Rare Plant Communities

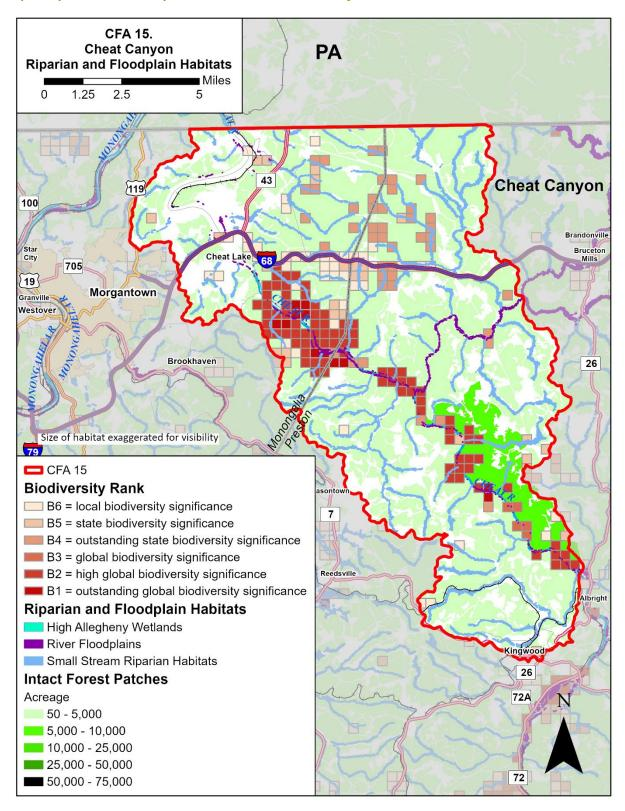
Table 11 lists the priority, rare plant communities in the CFA that occur in riparian and floodplain habitats.

Table 11. Rare Plant Communities in Floodplain and Riparian Habitats.

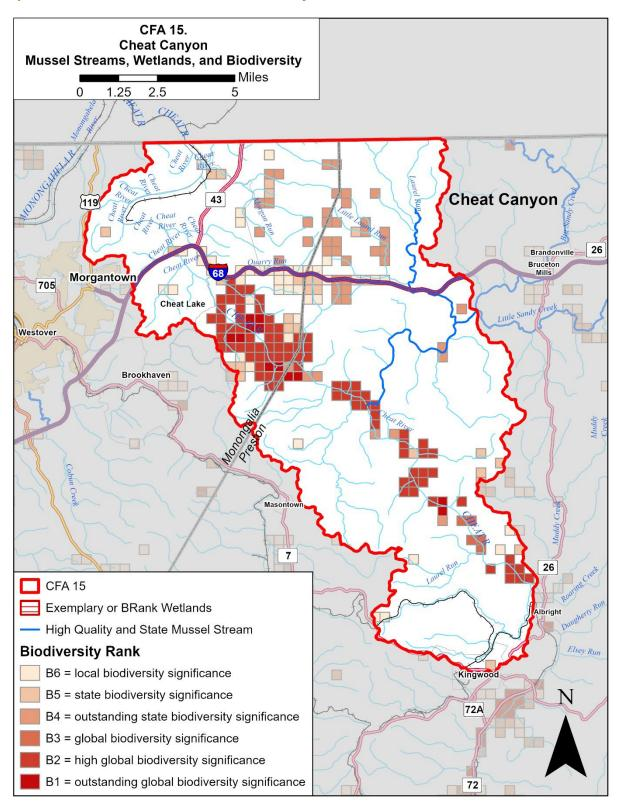
Common Name	Relative Abundance	G Rank	S Rank
Acidic Sandstone Riverscour Shrub-Prairie	0.059	G2	S2

S Rank (State Rank) and G Rank (Global Rank) Conservation Status: 1= Critically Imperiled, 2 = Imperiled, 3 = Vulnerable, 4 = Apparently Secure, 5 = Secure, NR = Not Ranked, T = Subspecies or Varieties, B = Breeding, N = Non-breeding, S#S# or G#G# indicates range of uncertainty of conservation status.

Map 9. Riparian and Floodplain Habitats, and Biodiversity



Map 10. Mussel Streams, Wetlands and Biodiversity



#### **Habitat Stresses and Conservation Actions**

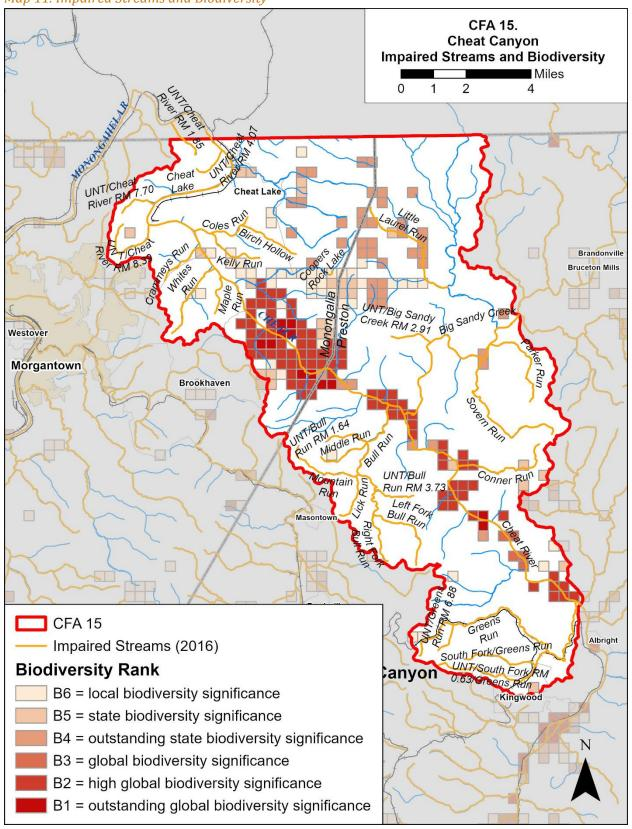
Protecting and restoring streamside riparian buffers is an important conservation action that improves water quality as well as both in-stream and riparian habitat for many SGCN including birds, fish, mussels, dragonflies and damselflies and plant species. Direct stresses to priority species include illegal collection and persecution of Mud Puppies and Eastern Hellbenders, and illegal collection, road mortality and disease among Eastern Box Turtles.

Map 11 shows stream impairments, along with biodiversity. The Cheat River is impaired by methyl mercury and iron, and many of its tributaries are impaired by iron, pH, aluminum, fecal bacteria, or suffer biological impairment (WVDEP, 2016). Many of these impaired streams nonetheless host concentrations of biodiversity and provide habitat for mussels and other priority species. Improving water quality in these impaired streams is an important conservation action, especially where priority SGCN are present. Appendix 4 provides a listing of stream impairments.

Table 11. Habitat Stresses and Conservation Actions for Aquatic, Floodplain and Riparian Habitat

Habitat Stress	Conservation Action
Habitat conversion by waterfront residential and retail development	Protect important waterfront habitat and/or avoid and limit development
Water quality degradation (including acid mine drainage)	Identify and treat sources of pollution, including acid mine drainage
Dams and stream modifications	Enhance aquatic organism passage
Sedimentation and poor water quality in streams and ponds	Improve and maintain water quality in streams and ponds including wastewater and stormwater treatment, buffer zone protection and sediment control
Non-native Invasive Species, especially Asian Bittersweet and Japanese Knotweed	Monitor and carefully control NNIS around rare plant communities
Impacts from recreation, off-road vehicles and trampling on rare plants	Manage recreation to avoid impacts on priority plant species
Hydrological changes, runoff, sedimentation and flooding intensification	Protect hydrology, floodplain and riparian habitat and vegetation

Map 11. Impaired Streams and Biodiversity



## Climate Change and Habitat Resilience

As noted in the Central Appalachians Forest Ecosystem Vulnerability Assessment (Butler et al., 2015), riparian forests are vulnerable to climate change stressors including increased flood frequency and severity and resulting erosion and sedimentation. Impervious cover may exacerbate these impacts. Drought may stress plants and increase their susceptibility to forest pests and pathogens. Warming temperatures and increased disturbances may enable nonnative invasive plant species to outcompete native species. Although riparian forests are adapted to some level of disturbance and variable conditions, habitat alterations and invasive species may limit the ability of riparian forests to adapt to climate change. Restoring and maintaining the health, acreage and connectivity of native riparian forests along streams and rivers will build their resilience to climate change.

The Assessment also describes how instream habitats and associated plant and animal species may be stressed by climate change-related increases in temperature, droughts, flood frequency and severity, and resulting erosion and sedimentation. Low flow events may also become more frequent and severe. Warming surface waters is likely to result in water quality degradation and eutrophication. Many aquatic species and life stages are adapted to specific timing and ranges of flow and temperature, as well as water quality variables. Climate change may impact different species and life stages in different ways. Cold water habitats and aquatic communities may be at particular risk. Areas within a watershed may be more or less sensitive to increases in air temperature, depending on local factors such as watershed characteristics, position within the watershed, upstream land uses, groundwater contributions, forest cover and shading.

Restoring and maintaining the health, size and connectivity of native riparian forests along streams and rivers can provide riparian habitat, shade and cooling, organic matter, structure and debris, protect stream banks and in-stream habitat during high flows and maintain water quality. Stabilizing eroding stream banks using natural channel design techniques and reconnecting streams with their floodplains can restore fluvial processes and floodplain habitats. Cleaning and enlarging culverts and stream crossings to accommodate increased peak flows and aquatic organism passage can reduce flood damage to infrastructure and habitat and allow aquatic organisms to reach additional habitat as they adapt to changing conditions.

Below is a summary of climate stresses on aquatic, floodplain and riparian habitat, and actions to boost their resilience (Swanston et al., 2016). While climate stresses are listed separately, aquatic, floodplain and riparian habitats are often impacted by multiple climate stresses occurring simultaneously and actions to boost habitat resilience are intended to address multiple climate stresses. Many of these actions reiterate previously listed conservation actions to reduce stress on priority species and could have positive outcomes for priority species as well as habitat resilience. WVDNR, land managers, landowners and partners can select the actions best suited to their specific site conditions, management goals and objectives, from the list below or other sources.

Table 12. Climate Stresses and Resilience Actions in Aquatic, Floodplain and Riparian Habitat

Climate Stresses	Habitat Resilience Actions
<ul> <li>Increased flood frequency and severity, erosion and sedimentation</li> <li>Increased surface water temperatures, low-flow events and water quality degradation</li> <li>Increased risk of drought and wildfire</li> <li>Increased competition from nonnative invasive species, pests and pathogens</li> </ul>	<ul> <li>Restore and maintain the health, diversity and connectivity of riparian forests</li> <li>Stabilize eroding streambanks and reconnect stream hydrology to floodplains</li> <li>Clean and enlarge culverts and stream crossings to accommodate peak flows and aquatic organism passage</li> <li>Minimize disturbance to riparian forests, promptly revegetate after disturbance, prevent the introduction and establishment of invasive plant species and remove existing invasive species</li> <li>Protect refugia for cold water habitat</li> </ul>

# Implementation Plan

WVDNR will work with interested partners and landowners to plan, implement and measure the effectiveness of conservation actions to benefit priority species in aquatic, floodplain and riparian habitats.

Table 13. Implementation Plan for Aquatic, Floodplain and Riparian Habitats

Action	Partners	Effectiveness Measures
<ul> <li>Habitat Protection:</li> <li>Conservation Easements</li> <li>Land Acquisition</li> <li>Natural Area designation on state lands</li> </ul>	<ul> <li>County Farmland Protection Boards</li> <li>OHCF, TCF, TNC, WVLT</li> <li>USDA Natural Resource Conservation Service ACEP</li> <li>WVDEP ILF</li> <li>WVDNR</li> </ul>	<ul> <li>Acres of aquatic and riparian habitat protected for priority species</li> <li>Abundance and diversity of priority species and habitats</li> </ul>
Habitat Protection  • Cost-Share Programs	• USDA	<ul> <li>Acres of aquatic and riparian habitat protected for priority species</li> <li>Abundance and diversity of priority species and habitats</li> </ul>

Action	Partners	Effectiveness Measures
Habitat Protection:  • Land Use Planning	County Planning     Commissions	<ul> <li>Acres of habitat protected through land use planning, floodplain and stormwater regulations</li> </ul>
In-stream and riparian habitat restoration	<ul> <li>Friends of the Cheat</li> <li>Public Land Managers</li> <li>Trout Unlimited</li> <li>USDA FSA &amp; NRCS</li> <li>USFWS Partners for Fish and Wildlife Restoration</li> </ul>	<ul> <li>Acres or linear feet of instream and riparian habitat restored for priority species</li> <li>Before and after comparison: abundance and diversity of priority species</li> </ul>
Planting and fencing stream buffer zones	<ul> <li>Friends of the Cheat</li> <li>Trout Unlimited</li> <li>USDA FSA &amp; NRCS</li> <li>USFWS Partners for Fish and Wildlife</li> <li>WVDEP and WVCA</li> <li>WVDOF</li> </ul>	<ul> <li>Acres or linear feet of stream buffer zones planted and fenced to protect priority species</li> <li>Before and after comparison: abundance and diversity of priority species</li> </ul>
Identify and remove or improve aquatic passage barriers, increase aquatic connectivity	<ul> <li>Friends of the Cheat</li> <li>Trout Unlimited</li> <li>USFWS Partners for Fish and Wildlife</li> <li>WVDOH</li> </ul>	<ul> <li># barriers enlarged or removed</li> <li># miles stream opened</li> <li>Before and after comparison: abundance and diversity of priority species</li> </ul>
Identify and treat sources of water pollution including acid mine drainage	<ul> <li>County governments</li> <li>Friends of the Cheat</li> <li>Municipalities</li> <li>Trout Unlimited</li> <li>WVDEP</li> <li>WVDHHR</li> </ul>	<ul> <li># wastewater and stormwater systems installed or improved</li> <li>Change in fecal, sediment and other water quality measurements</li> <li>Before and after comparison: abundance &amp; distribution of priority species</li> </ul>

Action	Partners	Effectiveness Measures
Improve water quality in streams, ponds and wetlands	<ul><li>USDA FSA &amp; NRCS</li><li>WVDEP and WVCA</li></ul>	<ul> <li>Change in water quality measurements</li> <li>Before and after comparison: abundance and diversity of priority species</li> </ul>
Treat invasive plants around streams and wetlands	<ul> <li>Public Land Managers</li> <li>USDA FSA &amp; NRCS</li> <li>USFWS Partners for Fish and Wildlife</li> </ul>	<ul> <li>Acres treated</li> <li>Treatment success rate</li> <li>Before and after         comparison: abundance and         diversity of priority species</li> </ul>
Recreation management to avoid impacts to rare plants	<ul><li>Friends of the Cheat</li><li>Public Land Managers</li><li>WVDNR</li></ul>	<ul> <li>Acres of habitat protected</li> <li>Before and after comparison: abundance of priority species</li> </ul>
Public & Landowner Outreach and Demonstration	<ul> <li>Friends of the Cheat</li> <li>Public Land Managers</li> <li>USDA NRCS</li> <li>WVDEP, WVCA and Conservation Districts</li> <li>WVDNR</li> <li>WVDNR, WVDOF</li> <li>WVU Extension</li> </ul>	<ul> <li># Landowners engaged</li> <li># Landowners implementing actions</li> </ul>

## **Human Benefits**

Actions to restore and protect aquatic, floodplain and riparian habitat may have numerous health and economic benefits for local residents and communities, including absorption and reduction of pollution in water ways and drinking water sources, absorption and reduction of flood waters and reduced flood damages, soil conservation and improved agricultural productivity, and improved hunting, fishing and recreational opportunities.

## Subterranean Habitats

### **Karst and Cave Habitats**

Areas with karst geology and subterranean caves provide unique habitats that may be influenced by human activities, surface land use, and surface and underground hydrology in the surrounding landscape. Caves provide important habitat for bats that move in and out, as well as a diverse group of vertebrate and invertebrate animals that have evolved specialized adaptations to permanent underground living. Common traits exhibited by permanent cave dwellers (troglobites) include blindness (or complete loss of eyes) and reduced pigmentation.

The next map (based on maps from the WV Geologic and Economic Survey in 1998) illustrates bands of karst geology along the Cheat River Canyon. The karst areas overlap numerous occurrences of rare species. Karst areas outside of the larger forest patches may be more vulnerable to disturbance and degradation.

The map on the subsequent page illustrates biologically significant caves that host rare bat or endemic cave species, or exceptional biological diversity, with 3-mile buffers offset randomly. It also illustrates karst features with 3-kilometer random offset buffers, and karst feature density. This data was provided by the West Virginia Speleological Survey, with offset buffers developed by WVDNR. The map indicates that the southern portion of the CFA lies within the 3-mile buffer of a biologically significant cave, and a low density of karst features across a majority of the CFA. These karst areas and significant cave buffers require careful management to minimize disturbance on priority species.

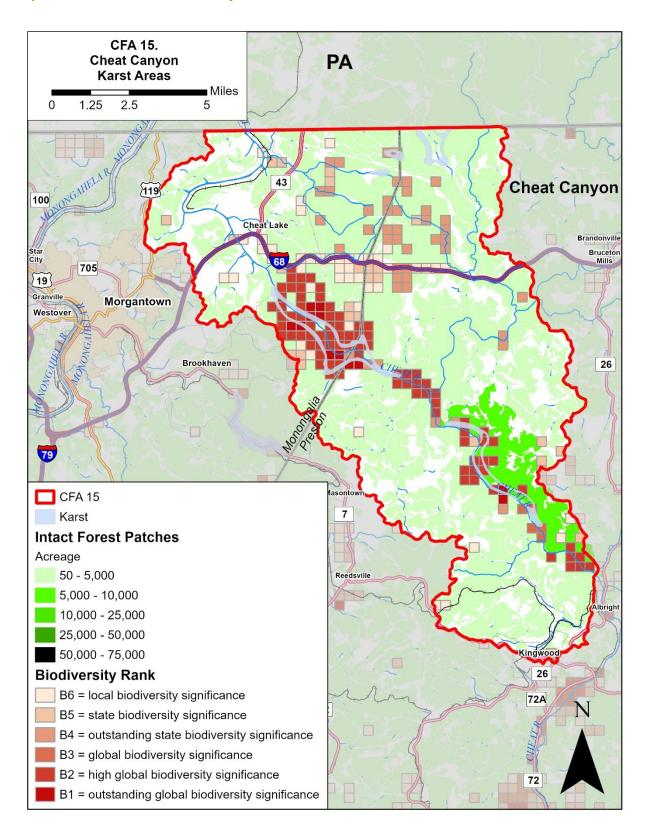
#### **Habitat Stresses and Conservation Actions**

Caves and subterranean habitats, particularly in porous karst geology, are impacted by changes to water quality and land use in adjacent areas. The following table lists stresses that generally affect wildlife in karst, caves and subterranean habitats, and conservation actions landowners and partners can take to address them.

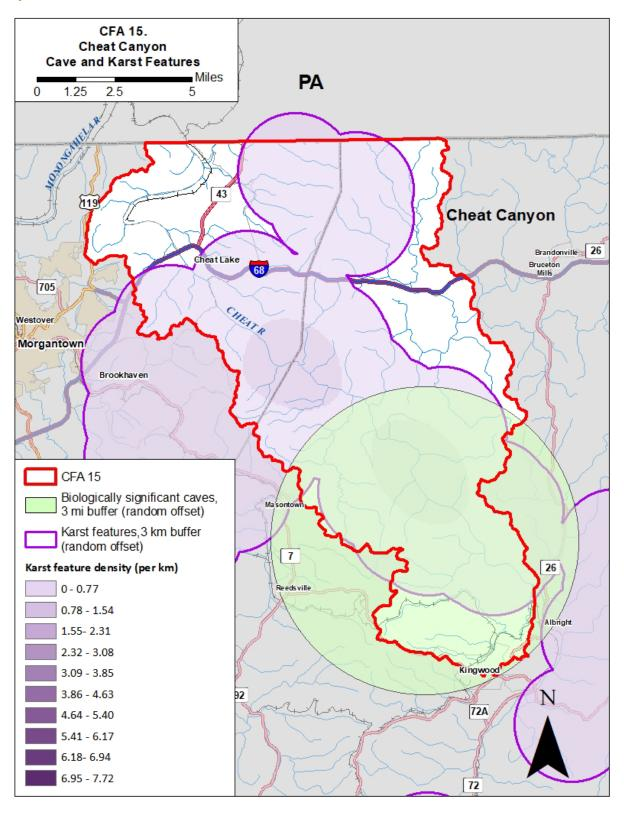
Table 14. Habitat Stresses and Conservation Actions in Subterranean Habitats

Habitat Stress	Conservation Action
Water quality degradation due to stormwater runoff, inadequate wastewater treatment, animal waste, sinkhole dumping	Identify sinkholes and other important karst features. Provide educational materials to landowners, planners, partner agencies. Mapping of passage and surface influences. Conduct sinkhole clean ups, fencing and signage. Improve wastewater treatment. Restore and maintain riparian buffers and livestock exclusion fencing.
Cave disturbance, passage alteration, excessive visitation	Conserve cave locations with known hibernacula, continue cave visitation restrictions during winter hibernation, cave fencing and signage

Map 12. Karst Areas and Biodiversity



Map 13. Karst and Cave Features



## Climate Change and Habitat Resilience

The Central Appalachians Forest Ecosystem Vulnerability Assessment (Butler et al., 2015), noted that ecosystems that are limited by geological or hydrological features, such as cave and karst habitats, may be restricted from shifting across the landscape in response to climate change. However, caves that are connected more closely with groundwater inputs than surface water may be buffered from the impacts of climate change, and caves and karst areas may be buffered from increasing surface temperatures. But caves and karst areas may be vulnerable to groundwater extraction during droughts as well as changes in surface water flow regimes, nutrient inputs and contaminants carried by floods. Restoring and maintaining water quality and natural flow regimes in areas upstream and above caves and karst may boost the resilience of cave ecosystems. Some cave dwelling species also rely on adjacent forest, riparian and aquatic habitats. Maintaining the resilience of adjacent ecosystems could further buffer cave species from the impacts of climate change.

Below is a summary of climate stresses on cave and karst habitats, and actions to boost their resilience. Although climate stresses are listed separately, subterranean habitats are often impacted by multiple climate stresses occurring simultaneously and actions to boost habitat resilience are intended to address multiple climate stresses. Some of these actions repeat previously listed conservation actions to reduce stress on priority species and could benefit priority species while also boosting habitat resilience. WVDNR, partners and landowners can collaborate to select the habitat resilience actions best suited to site conditions, conservation goals and land management objectives.

Table 15. Climate Stresses and Resilience Actions in Karst and Cave Habitats

Climate Stress:	Habitat Resilience Action:
<ul> <li>Increased flood frequency and severity, nutrient inputs and contaminants</li> <li>Increased surface water temperatures, low-flow events and ground water withdrawals</li> <li>Increased atmospheric temperature and loss of adjacent forest and riparian areas</li> </ul>	<ul> <li>Restore and protect surface water quality and hydrology</li> <li>Limit impervious cover</li> <li>Maintain ground water quality and quantity</li> <li>Maintain resilient forests, riparian and aquatic habitat around karst and cave ecosystems</li> </ul>

#### Implementation Plan

WVDNR will work with landowners and the following partners and programs to implement and measure the impact of conservation actions around caves and karst habitat.

Table 16. Implementation Plan for Subterranean Habitats

Action	Partners	Effectiveness Measures
Land protection around caves and karst habitat:  Conservation Easements Land Acquisition Natural Area designation on state lands	<ul> <li>OHCF, TCF, TNC, WVLT</li> <li>Public Land Managers</li> <li>USDA NRCS ACEP</li> <li>WVDNR</li> </ul>	<ul> <li>Acres of habitat protected around caves and karst features</li> <li>Abundance and diversity of priority species and habitats</li> </ul>
Land protection around caves and karst habitat  Cost-Share Programs	• USDA FSA, NRCS	Acres of habitat protected     Abundance and diversity of     priority species and habitats
Land use planning around caves and karst habitat	County Planning     Commissions	Acres of cave, karst and buffer habitat protected for public health and safety through land use planning ordinances
Land management around caves and karst	<ul> <li>Public Land Managers</li> <li>Trout Unlimited</li> <li>USDA FSA &amp; NRCS</li> <li>USFWS Partners for Fish and Wildlife</li> </ul>	<ul> <li>Acres of habitat managed</li> <li>Before and after comparison: abundance and diversity of priority species</li> </ul>
Identification of critical karst features and landowner outreach, cleanups, research, mapping and protection	<ul><li>CCV</li><li>NSS and grottos</li><li>WVACS</li><li>WVASS</li><li>WVCC</li></ul>	<ul> <li># of cave/karst resources         protected or restored</li> <li># landowners participating         in cave/karst protection and         restoration activities</li> </ul>
Improved water quality around caves and karst habitat	<ul> <li>Friends of the Cheat</li> <li>Public Land Managers</li> <li>WVDEP</li> <li>WVDHHR</li> </ul>	<ul> <li># treatment systems         installed or improved</li> <li>Change in fecal and other         water quality Before and         after comparison:         abundance and diversity of         priority species</li> </ul>

Action	Partners	Effectiveness Measures
Public & Landowner Outreach and Demonstration	<ul> <li>Friends of the Cheat</li> <li>Public Land Managers</li> <li>USDA NRCS</li> <li>WVDEP, WVCA and Conservation Districts</li> <li>WVDNR</li> <li>WVDNR, WVDOF</li> <li>WVU Extension</li> </ul>	<ul> <li># Landowners engaged</li> <li># Landowners implementing actions</li> </ul>

## **Human Benefits**

Actions to restore and protect subterranean habitat may benefit human health and economies in surrounding communities, mainly through the protection of water quality and drinking water sources.

## Agricultural and Developed Habitats

Developed areas are concentrated mainly around Cheat Lake and northern portion of the CFA, with small agricultural areas scattered throughout the CFA. Many SGCN rely on agricultural lands, especially pastures and woody vegetation in fallow areas, abandoned fields, field borders, wetlands and riparian corridors. Some species even depend on habitats in residential and urban areas. Map 14 shows the locations of agricultural and developed habitats and highlights biodiversity occurrences in and around these areas. Grassland birds in particular rely on agricultural areas in this CFA. Some agricultural areas coincide with fertile soils in karst landscapes, where agricultural activities may also impact water quality and subterranean habitats. Maintaining pastures, fallow fields, woody vegetation, wetlands and riparian corridors is a priority for SGCNs in agricultural habitats.

#### **Priority Species**

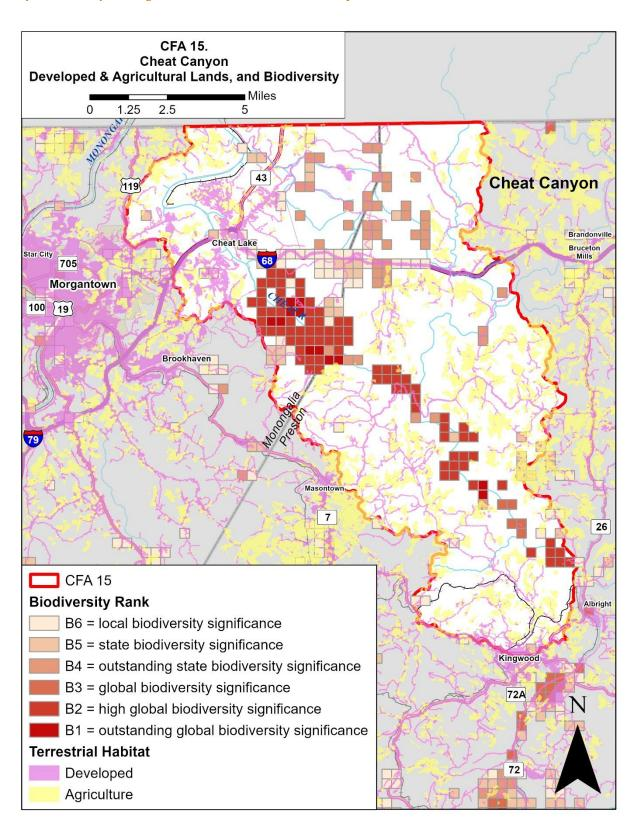
Agricultural lands including pastures and hayfields, grasslands and shrublands, along with adjacent areas of natural vegetation in and around adjacent forests and woodlots, hedgerows, fallow areas, ponds, wetlands and streams provide valuable habitat for several priority species in the CFA. Agricultural areas sometimes provide habitat that supports wildlife species dependent on specific vegetation types no longer present as part of a diverse forested landscape. For example, the Field Sparrow is a priority species that relies on tall grass and brush, small trees and shrubs that grow in abandoned or fallow fields, and Eastern Whip-poor-Will rely on open woodlands which often grow in and around agricultural areas. Reclaimed or abandoned mine land may also provide unique habitat that supports priority species, such as Henslow's Sparrow.

Table 17 lists priority SGCN associated with agricultural and developed habitats in the CFA.

Table 17. Priority Species in Agricultural and Developed Habitats

Таха	Scientific Name	Common Name
Birds	Ammodramus henslowii	Henslow's Sparrow
Birds	Antrostomus vociferus	Eastern Whip-poor-will
Birds	Scolopax minor	American Woodcock
Birds	Spizella pusilla	Field Sparrow
Birds	Vermivora cyanoptera	Blue-winged Warbler
Reptiles	Terrapene carolina carolina	Eastern Box Turtle

Map 14. Developed & Agricultural Lands and Biodiversity



#### **Habitat Stresses and Conservation Actions**

The conversion of farmland for residential and commercial development often reduces valuable habitat for wildlife, especially grassland birds. In addition, modern farming practices have resulted in the intensification of mechanized farming practices and the expansion of areas cleared for crop agriculture. Consequently, much natural vegetation providing wildlife habitat in grasslands, wetlands, fallow areas, riparian corridors, hedgerows and forest edges has been cleared. Table 26 lists stresses to wildlife habitat in agricultural areas and conservation actions to address them.

In addition to the habitat stresses listed below, direct stresses include road collision mortality (Eastern Box Turtle, Whip-poor-Will), disease (Eastern Box Turtle), and illegal collection (Eastern Box Turtle). American Woodcock may be stressed if the decline in migrants increases hunting pressure on the breeding population. This could be addressed by adjusting federal and/or state hunting regulations.

Table 18. Habitat Stresses and Conservation Actions in Agricultural & Developed Habitats:

Habitat Stress	Conservation Action
Clean farming practices: loss of grassland, woody	Retain or plant shrubs, hedgerows and
vegetation, pollinator habitat, bird breeding and	hawthorns in pastures, pollinator habitat and
roosting sites	grasslands
	Outreach and educational materials for
Nest destruction from mowing and brush hogging	landowners to adjust the timing of mowing
	practices
Loss of early-successional habitat in and around	Retain early-successional habitat with healthy
agricultural and mined land	grasses and forbs

#### Climate Change and Habitat Resilience

According to Adaptation Resources for Agriculture (Janowiak et al., 2016), agriculture will likely be impacted by many of the same climate changes that affect forest and freshwater habitats. Likely changes include increasing temperatures, longer growing seasons, increasing number of hot days and nights, and changing precipitation patterns. Impacts include increases in the risk of damage to soil, crops and infrastructure from extreme storm and precipitation events, flood damage, soil moisture stress and drought, competition from weeds and invasive plants, crop damage from insects and pathogens, and livestock parasites and pathogens. Butler et al. (2015) also noted that impervious surfaces in developed areas can exacerbate many of these impacts.

Many wildlife species associated with agricultural and developed lands rely on grassland and pasture, fallow fields, floodplain and riparian corridors, streams, wetlands and areas of natural vegetation around field and forest edges. In agricultural settings, these areas may already be degraded and sensitive to disturbance. As we have seen in previous sections of this plan, these areas may also be susceptible to impacts from climate change. Riparian forests may be vulnerable to climate change stressors including increased flood frequency and severity and resulting erosion and sedimentation in streams. Drought may stress streams and aquatic life, as well as plants, and increase their susceptibility to pests and

pathogens. Warming temperatures and increased storm disturbances may enable nonnative invasive plant species to outcompete native species.

Janowiak et al. (2016) list numerous strategies to boost the resilience of agriculture to climate change, including maintaining soil health and water quality, reducing competition from weeds and invasive species, creating pollinator habitat, adapting farm infrastructure such as stream crossings to higher peak flows, adapting farm practices or shifting agricultural land use to match changing conditions. Managing farms as part of a larger landscape by maintaining, restoring and connecting natural habitats such as streams, wetlands, riparian areas and forest edges can boost the resilience of farms by buffering hydrological impacts while providing habitat and corridors wildlife to persist and adapt to climate change. In developed areas, limiting and buffering impervious surfaces, and using constructed wetlands and other green infrastructure can also reduce the hydrological impacts of climate change.

Table 27 provides a summary of climate stresses on wildlife habitat in agricultural and developed areas, and actions to boost their resilience. Climate stresses are listed separately, but agricultural habitats are often impacted by multiple climate stresses occurring simultaneously. Therefore, actions to boost habitat resilience are intended to address multiple climate stresses. These actions reinforce conservation actions to reduce stress on priority species in agricultural and developed habitats. WVDNR, partners and landowners can collaborate to select the habitat resilience actions best suited to site conditions, conservation goals and land management objectives.

Table 19. Climate Stresses and Resilience Actions for Agricultural and Developed Habitats

Climate Stress:	Habitat Resilience Action:
<ul> <li>Increased flood frequency and severity, erosion and sedimentation</li> <li>Increased surface water temperatures, lowflow events and water quality degradation</li> <li>Increased risk of drought and wildfire</li> <li>Increased competition from nonnative invasive species, pests and pathogens</li> </ul>	<ul> <li>Maintain soil health and water quality</li> <li>Reduce competition from weeds and invasive species</li> <li>Create pollinator habitat</li> <li>Maintain, restore and connect aquatic, riparian and forest habitats to buffer against hydrological impacts</li> <li>Adapt farm practices, infrastructure and land uses to changing conditions</li> <li>Reduce and buffer impervious surfaces and use green infrastructure to absorb runoff and mitigate hydrological impacts</li> </ul>

# Implementation Plan

WVDNR will seek to engage the following partners and programs in implementing and measuring the effectiveness of conservation actions in agricultural habitats.

Table 20. Implementation Plan for Agricultural and Developed Habitats.

Action	Partners	Effectiveness Measures
Habitat Protection:  Conservation Easements Land Acquisition	<ul> <li>OHCF, TCF, TNC, WVLT</li> <li>Public Land Managers</li> <li>State Agricultural Land Protection Authority and County Farmland Protection Boards</li> <li>USDA NRCS</li> <li>WVDNR</li> </ul>	<ul> <li>Acres of habitat protected for priority species</li> <li>Abundance and diversity of priority species and habitats</li> </ul>
Habitat Protection  Cost-Share Programs	<ul><li>USDA FSA</li><li>WVCA and Conservation District</li></ul>	<ul> <li>Acres of habitat protected for priority species</li> <li>Abundance and diversity of priority species and habitats</li> </ul>
Reduce clearing of native vegetation such as hawthorns in pastures; retain or plant hedgerows and areas with native vegetation	<ul> <li>USDA FSA &amp; NRCS</li> <li>USFWS Partners for Fish and Wildlife Program</li> <li>WVCA and ECD</li> </ul>	<ul> <li>Acres or linear feet of native vegetation planted and protected</li> <li>Change in abundance, diversity and distribution of priority species and habitats</li> </ul>
Create and maintain pollinator habitat and nectar resources, including diverse native and non-invasive flowering forbs, shrubs, trees, larval host plants and undisturbed nesting and overwintering areas along field edges, woodlots, water bodies, roads, on fallow fields and other appropriate sites.	<ul> <li>Consulting Foresters</li> <li>Public Land Managers</li> <li>USDA NRCS</li> <li>USFWS Partners for Wildlife Program</li> <li>WVDOH</li> </ul>	<ul> <li>Acres or linear feet of pollinator habitat created or maintained</li> <li>Change in abundance, diversity and distribution of priority species and habitats</li> </ul>

Action	Partners	Effectiveness Measures
Maintain or restore aquatic, riparian and forest habitat as well as species and structural diversity in natural areas in and around farmland and enhance connections between them	<ul> <li>Public Land Managers</li> <li>Trout Unlimited</li> <li>USDA FSA &amp; NRCS</li> <li>WVCA and ECD</li> </ul>	<ul> <li>Acres of habitat restored</li> <li>Abundance &amp; distribution of priority species and habitats</li> </ul>
Create early-successional habitat	<ul><li>Public Land Managers</li><li>USDA NRCS</li><li>WVCA and ECD</li></ul>	<ul> <li>Acres of habitat created</li> <li>Change in abundance, diversity and distribution of priority species and habitats</li> </ul>
Prevent conversion of grasslands to croplands	• USDA FSA	<ul> <li>Acres of grasslands planted and protected</li> <li>Change in abundance, diversity and distribution of priority species and habitats</li> </ul>
Adjust timing and interval of hay harvest	<ul><li>USDA FSA</li><li>WVCA and ECD</li></ul>	<ul> <li>Acres of hayfields under adjusted harvest schedule</li> <li>Change in abundance, diversity and distribution of priority species and habitats</li> </ul>
Monitoring and careful treatment of nonnative invasive species, replace with native plantings	<ul><li>USDA FSA &amp; NRCS</li><li>WVCA and ECD</li><li>WVU Extension</li></ul>	<ul> <li>Acres of habitat maintained or restored</li> <li>Before and after comparison: abundance and diversity of priority species</li> </ul>
Control livestock access, protect water quality, riparian buffers and natural vegetation around streams, caves and karst	<ul> <li>USDA FSA &amp; NRCS</li> <li>USFWS Partners for Wildlife Program</li> <li>WVCA and ECD</li> <li>WVU Extension</li> </ul>	<ul> <li>Acres of habitat maintained or restored</li> <li>Before and after comparison: abundance and diversity of priority species</li> </ul>
Adapt farm practices, infrastructure and land uses to changing conditions	<ul><li>USDA FSA &amp; NRCS</li><li>Public Land Managers</li></ul>	<ul> <li># practices or acres adapted</li> <li>Change in abundance, diversity and distribution of priority species</li> </ul>

Action	Partners	Effectiveness Measures
Public & Landowner Outreach and Demonstration	<ul> <li>Friends of the Cheat</li> <li>Public Land Managers</li> <li>USDA NRCS</li> <li>WVDEP, WVCA and Conservation Districts</li> <li>WVDNR</li> <li>WVDNR, WVDOF</li> <li>WVU Extension</li> </ul>	<ul> <li># Landowners engaged</li> <li># Landowners implementing actions</li> </ul>

## **Human Benefits**

Actions to restore and protect wildlife habitat within agricultural areas and developed lands may provide benefits including erosion control and improved water quality, improved hunting, fishing and recreational opportunities, and conservation of native pollinators for crop production.

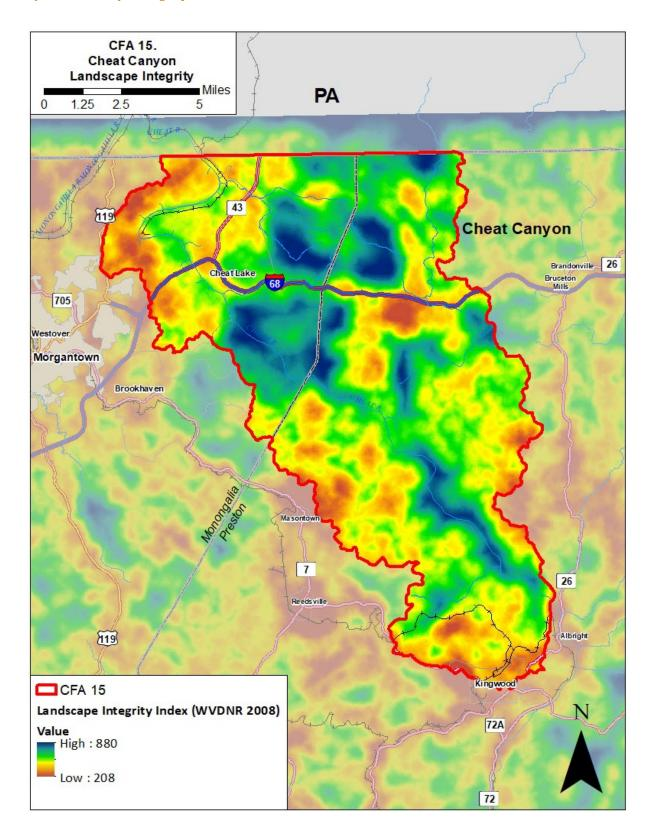
## Landscape Resilience and Connectivity

The conservation and resilience actions described previously in this action plan aim to reduce stressors on priority species in each major habitat type and enhance the resilience of those habitats to climate change. Some of those actions include protecting refugia, core areas of intact habitats and habitat corridors. Habitat cores are patches of high-quality habitat for priority species surrounded by areas with a different community structure, and they serve as nodes in a connected ecological network (Harrison and Odell, 2016; USDA Natural Resources Conservation Service, 2004). Habitat cores identified for protection in this CFA include large forest blocks, wetlands, habitats limited to specific soil types and geology such as shale barrens, cliffs and talus, biologically significant caves and their buffer zones, and core aquatic habitat such as mussel streams. Important habitat corridors identified for protection include connected forest patches, intact river floodplains and small stream riparian forests. Protecting corridors of terrestrial and aquatic habitat connected to habitat patches and larger core areas may allow for species movement and enhance the flow of genetic material in response to climate change (Butler et al., 2015; Anderson et al., 2016a).

Wildlife conservation in changing climate may require conservation actions at a landscape level, across habitat types and beyond individual habitat cores and corridors. Anderson (2016b) summarized a wealth of current research demonstrating how the increasing frequency and severity of storms, floods, droughts and fires may cause species to respond by shifting location or behavior within their existing habitat, evolving to adapt to new conditions, or shifting their distributions across the landscape. Evidence has been documented for over 1000 species currently shifting one of four ways: locally toward suitable microclimate, upslope to higher elevations, downslope towards moist riparian areas and northward toward cooler latitudes. However, landscape fragmentation has been shown to slow movement in response to climate change. Enabling wildlife to shift and adapt to climate change will require the conservation of a network of unfragmented landscapes within which species can shift their range to more suitable local microclimates or upslope, downslope or northward.

In 2008 the WVDNR developed a model of landscape integrity to identify unfragmented landscapes. The map on the subsequent page illustrates areas of high landscape integrity in the CFA, especially along the Cheat Canyon, Big Sandy River, and around Coopers Rock State Forest and Snake Hill WMA. These high integrity landscapes host the majority of SGCN occurrences and are conservation priorities in this CFA.

Map 15. Landscape Integrity



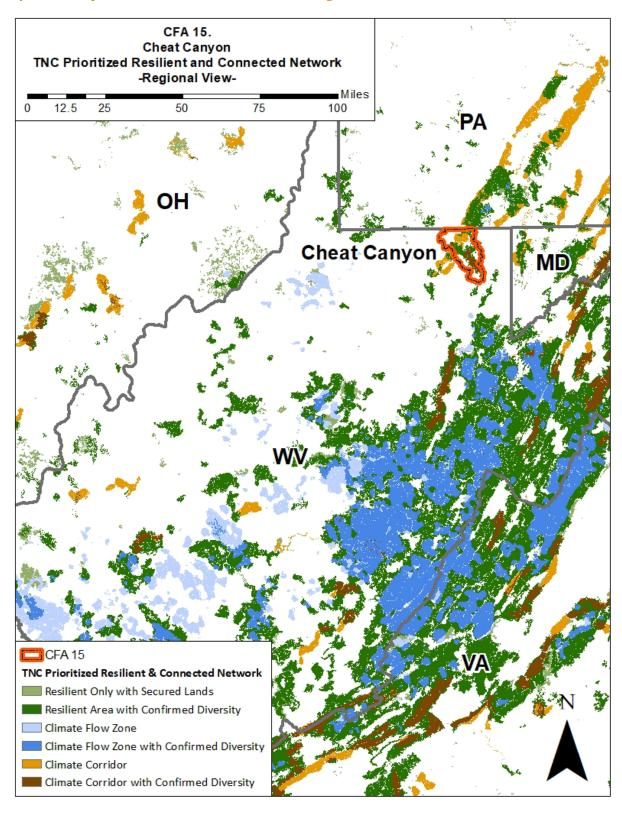
Building on the concept of landscape integrity, The Nature Conservancy (TNC) led a team of 60 scientists to identify areas representing all geophysical settings, with varied microclimates and natural cover, that were most likely to sustain native plants and animals and natural processes into the future and be resilient to climate change. The team identified resilient sites as those with topographic and elevation diversity that offer a range of habitat types and microclimates for species and ecosystems to adapt to climate change, along with high landscape integrity or local connectedness where species could move locally and disperse in response to climate change, and where natural processes like fire and floods could continue unimpeded. These are core areas for species movement and adaptation at a local level. They then modeled the movement or flow of species across the landscape over time in response to climate change, as constrained by natural and human-caused barriers. This led to the identification of corridors of constrained movement and flow zones of dispersed movement. These are corridors and core areas for species movement and adaptation at a landscape level. Lastly the team developed models that integrated landscape resilience, connectivity and the flow of species and populations across the includes known records of biological diversity and has the configuration and connections necessary to support the continued movement of species in response to change conditions. To identify the subset of places most essential for sustaining biodiversity in a changing climate and aligned to the natural flow patterns across the region, the team then identified the most resilient and diverse lands representing all of the region's geophysical settings, recorded occurrences of biological diversity, resilient lands already secured through public ownership or conservation easements, and the riparian corridors and other landscape linkages with the most concentrated movement of species. This prioritized network covers 23% of the land in the Eastern United States.

This work is documented in Resilient Sites for Terrestrial Conservation in Eastern North America (Anderson et al., 2016a) and Resilient and Connected Landscapes for Terrestrial Conservation (Anderson et al., 2016b). The studies produced a series of maps (see <a href="http://maps.tnc.org/resilientland/">http://maps.tnc.org/resilientland/</a>) that identified the following areas:

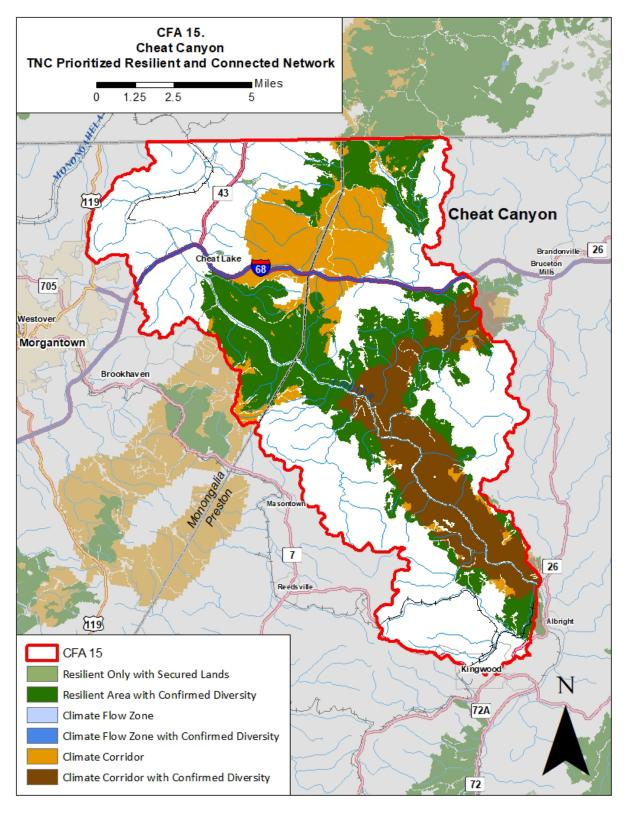
- Resilient area: a place buffered from climate change because it contains diverse, complex, connected landscapes with many micro-climates that create options for species adapting to climate change
- Climate corridor: a narrow conduit of natural cover in which the movement of plants and animals becomes concentrated, often along a stream corridor or ridgeline
- Climate flow zone: areas with high levels of plant and animal movement that is less concentrated than in a corridor, such as intact forest patches and areas of high integrity

Map 16 illustrates that the resilient, connected landscapes in the CFA forms part of corridor of resilient landscapes that links to narrower climate corridors north into Pennsylvania. The resilient, connected landscapes in this CFA are critical to the species adapting to climate change within the larger network across the Eastern United States.

Map 16. Priority Resilient and Connected Network: Regional View



Map 17. Priority Resilient and Connected Network – Detailed View



Map 17 provides a detailed view of the resilient, connected landscapes in the Cheat Canyon CFA. There is a climate corridor along Cheat Canyon and the Big Sandy River surrounded by resilient landscapes with confirmed biological diversity. There another climate corridor overlapping Coopers Rock State Forest, with resilient land with confirmed diversity stretching north and south. These priority, resilient and connected landscapes and climate corridors contain the CFA's large forest patches and high integrity areas, karst areas and the buffer around a biologically significant cave.

Protecting and maintaining these areas of high landscape integrity and the resilient areas and climate corridors within the region's priority resilient and connected network is critical in order to enable priority SGCN and their habitat to adapt to climate change and persist in this CFA. These areas are priorities for conservation action within the CFA.

The table below summarizes conservation actions for climate resilience to address stresses from climate change at a landscape level.

Table 21. Climate Stresses and Actions for Landscape Resilience and Connectivity

Cli	mate Stress	Conservation Action
•	Changing conditions exacerbating existing stresses on species and habitat	Protect and maintain a connected network of
•	Species responding to climate change by shifting locally as well as across the	resilient landscapes, flow zones and climate corridors across the landscape for species to
	landscape	adapt and shift locally and regionally in response
•	Landscape fragmentation that prevents or	to climate change
	constrains species movement	

#### Implementation Plan

The resilient and connected landscapes in this CFA provide critical links to the larger network of resilient and connected landscapes in West Virginia, Maryland, Virginia, the Central Appalachians and Eastern North America. They provide a blueprint of habitat cores and corridors where conservation actions to restore, maintain and protect natural habitat and remove barriers to movement will be crucial to enabling priority species and habitats to shift and adapt to climate change at both local and regional scales. The following implementation plan lists specific actions to protect, maintain and restore the network of resilient, connected lands within the CFA.

Table 22. Implementation Plan for Landscape Resilience and Connectivity

Action	Partners	Effectiveness Measures
Protection of Resilient, Connected Landscapes and migratory corridors  Conservation Easements Land Acquisition	<ul> <li>OHCF, TCF, TNC, WVLT</li> <li>Public Land Managers</li> <li>State Agricultural Land         Protection Authority and             County Farmland Protection             Boards     </li> <li>USDA NRCS</li> <li>WVDNR</li> </ul>	<ul> <li>Acres of habitat protected for priority species in resilient landscapes and climate corridors</li> <li>Abundance &amp; distribution of priority species and habitats</li> </ul>
Forest Planning and Management  Land Use Plans Forest Management Plans Forest Carbon Programs Cost-Share Programs Sustainable Forestry Certification Programs USDA NRCS Climate Smart Agricultural & Forestry Activities	<ul> <li>AFF</li> <li>AFTS, FSC, SFI</li> <li>Consulting Foresters</li> <li>Forest Carbon Programs</li> <li>Planning Commissions</li> <li>Public Land Managers</li> <li>USDA NRCS</li> <li>WVDOF</li> </ul>	<ul> <li>Acres of habitat protected for priority species</li> <li>Abundance and diversity of priority species and habitats</li> </ul>

#### Conclusion

#### **Habitat Conservation Priorities**

This action plan lists priority species and rare plant communities targeted for conservation action on public and private land and within each major habitat type. The major habitat types include forests and woodlands, barrens, cliffs and talus, caves and karst, aquatic, riparian, floodplain, developed and agricultural habitats. For each major habitat type the plan identifies stresses that affect priority species, conservation actions to reduce those stresses, climate stresses on those habitats, actions to boost resilience, partners that can assist with conservation actions to implement the plan and the human benefits of conservation.

Below is a list of the priority habitats identified by this Action Plan for conservation action.

- · Large, intact forest patches, including interior forest habitat
- Early-successional forest habitat
- Small areas of unique, geologically derived habitat including:
  - Acidic rock outcrops, cliffs and talus
  - Calcareous cliffs and talus
- Karst areas, their watersheds, and a buffer area surrounding a biologically significant cave
- Mussel streams, small stream riparian and river floodplain habitats
- Riparian corridors, wetlands, grasslands and fallow fields, field borders and other areas of natural and woody vegetation within and around agricultural lands
- High integrity, resilient and connected landscapes and migratory corridors.

These priority habitats include habitat cores and corridors that are critical for maintaining wildlife populations in this CFA. To protect priority SGCN and enable them to adapt to changing conditions within these priority habitats, landowners and partner organizations are encouraged to plan and implement conservation actions to alleviate stresses on priority species and boost habitat resilience, and carefully monitor the results using an adaptive management framework such as the Climate Smart Conservation Cycle included in the introduction. Stakeholders are also encouraged to coordinate with relevant agencies to develop strategies to avoid, minimize and mitigate for impacts to these priority habitats.

#### **Integration of Conservation Actions**

Integration of conservation actions within the above priority habitats, such as projects to improve mussel stream habitat by improving wastewater treatment, enlarging stream crossings and planting riparian stream buffers may benefit multiple plant communities and wildlife species. Coordinating actions across multiple habitats, such as protecting large patches of diverse forest habitats that also include rare shale barrens, rock outcrops or cliff and talus habitats, or improving water quality and planting riparian corridors in karst landscapes or cave watersheds, may benefit additional species. Private landowners, public land managers and conservation partners are encouraged to focus resources across priority habitats to maximize benefits to multiple species.

#### Connecting Conservation Actions for Climate Resilience

As we have seen, conservation actions to relieve stresses on priority species and efforts to boost the resilience of wildlife habitat are essential for enabling climate adaptation. Protecting areas of high landscape integrity as well as the regional network of resilient lands, climate corridors and flow zones is also critical for enabling wildlife species to adapt to changing conditions and shift across the landscape.

Furthermore, creating local networks of connected habitat cores and corridors will enhance their resilience and connectivity, and the ability of wildlife species to adapt to changing conditions within this CFA. Connected local networks of headwater streams and larger rivers, their riparian corridors, floodplains and wetlands enhances the stability of these habitats and enables fish, reptiles, birds and other priority wildlife species that depend on those habitats to move across the landscape as conditions change. Maintaining connections between patches of diverse forest habitat and with rare shale barrens, rock outcrops, cliff and talus, karst or cave habitat buffers enhances the resilience of these habitats and enables forest species to move to optimal sites as conditions change. Conservation of aquatic, riparian and floodplain corridors along with areas of native vegetation in and around agricultural areas, small forest patches and larger blocks of forest habitat can create a local network of resilient, connected lands that merges into the larger regional network. Beyond undertaking conservation actions in the priority habitats listed above and protecting the regional network of resilient and connected lands, stakeholders are encouraged to restore and protect the connections between these areas in order to maintain an interwoven fabric of natural systems for native plants and animals to thrive long into the future.

## **Next Steps in Implementation**

WVDNR engaged a working group of partner organizations and public land managers in developing this Action Plan and will seek to remain engaged by convening semi-annual meetings with the working group to collaborate on actions including the following:

- Planning, implementing and evaluating ongoing field surveys of priority species to document and monitor their abundance, distribution, population trends, vulnerability and range shifts
- Planning, implementing, monitoring and evaluating the results of the conservation actions
- Engaging and supporting private landowners in this work.

WVDNR may lead some of these efforts but will most often play the role of supporting efforts by the many partners active in this CFA with ongoing projects, established programs and connections with landowners. In the case of public lands, WVDNR will also seek to incorporate conservation actions targeting priority species, habitats and priority areas for conservation action into agency planning processes and support those actions. WVDNR will also work with state agencies and other authorities to promote avoidance, minimization and mitigation for development impacts to priority habitats and other priority areas for conservation action.

## References

Association of Fish and Wildlife Agencies. 2011. Measuring the Effectiveness of State Wildlife Grants: Final Report. 178 pp. http://www.fishwildlife.org/files/Effectiveness-Measures-Report 2011.pdf

Anderson, M.G., M. Clark, C.E. Feree, A. Jospe, A. Olivero Sheldon, and K.J. Weaver. 2013. Northeast Habitat Guides: A companion to the terrestrial and aquatic habitat maps. The Nature Conservancy, Easstern Conservation Science, Eastern Regional Office. Boston, MA. <a href="http://naturel.ly/HabitatGuide">http://naturel.ly/HabitatGuide</a>

Anderson, M,G., A. Barnett, M. Clark, C. Ferree, A. Olivero Sheldon, J. Prince. 2016a. Resilient Sites for Terrestrial Conservation in Eastern North America. The Nature Conservancy, Eastern Conservation Science, Eastern Regional Office. Boston, MA.

http://easterndivision.s3.amazonaws.com/Resilient Sites for Terrestrial Conservation.pdf

Anderson, M,G., A. Barnett, M. Clark, J. Prince, A. Olivero Sheldon, and B. Vickery. 2016b. Resilient and Connected Landscapes for Terrestrial Conservation. The Nature Conservancy, Eastern Conservation Science, Eastern Regional Office. Boston, MA.

http://easterndivision.s3.amazonaws.com/Resilient\_and\_Connected\_Landscapes\_For\_Terrestial\_Conservation.pdf

Butler, Patricia R.; Iverson, Louis; Thompson, Frank R., III; Brandt, Leslie; Handler, Stephen; Janowiak, Maria; Shannon, P. Danielle; Swanston, Chris; Karriker, Kent; Bartig, Jarel; Connolly, Stephanie; Dijak, William; Bearer, Scott; Blatt, Steve; Brandon, Andrea; Byers, Elizabeth; Coon, Cheryl; Culbreth, Tim; Daly, Jad; Dorsey, Wade; Ede, David; Euler, Chris; Gillies, Neil; Hix, David M.; Johnson, Catherine; Lyte, Latasha; Matthews, Stephen; McCarthy, Dawn; Minney, Dave; Murphy, Daniel; O'Dea, Claire; Orwan, Rachel; Peters, Matthew; Prasad, Anantha; Randall, Cotton; Reed, Jason; Sandeno, Cynthia; Schuler, Tom; Sneddon, Lesley; Stanley, Bill; Steele, Al; Stout, Susan; Swaty, Randy; Teets, Jason; Tomon, Tim; Vanderhorst, Jim; Whatley, John; Zegre, Nicholas. 2015. Central Appalachians forest ecosystem vulnerability assessment and synthesis: a report from the Central Appalachians Climate Change Response Framework project. U.S.D.A. Forest Service, Northern Research Station, General Technical Report NRS-146. Newtown Square, PA. 310 p. <a href="https://doi.org/10.2737/NRS-GTR-146">https://doi.org/10.2737/NRS-GTR-146</a>.

Byers, E. and S. Norris. 2011. Climate change vulnerability assessment of species of concern in West Virginia. Project report to the West Virginia Division of Natural Resources, Elkins, WV. 69 pg. <a href="https://www.wvdnr.gov/publications/PDFFiles/ClimateChangeVulnerability.pdf">https://www.wvdnr.gov/publications/PDFFiles/ClimateChangeVulnerability.pdf</a>

Comer, P., D. Faber-Langendoen, R. Evans, S. Gawler, C. Josse, G. Kittel, S Menard, M. Pyne, M. Reid, K. Schulz, K. Snow and J. Teague. 2003. Ecological Systems of the United States: A Working Classification of U.S. Terrestrial Systems. NatureServe, Arlington, Virginia.

http://www.natureserve.org/library/usEcologicalsystems.pdf

Gawler, S.C. 2008. Northeastern Terrestrial Wildlife Habitat Classification. Report to the Virginia Department of Game and Inland Fisheries on behalf of the Northeast Association of Fish and Wildlife Agencies and the National Fish and Wildlife Foundation. NatureServe, Boston, Massachusetts. 102 pp.

George Washington National Forest. 2014. Revised Land and Resource Management Plan. USDA Forest Service, Region 8, R8\_MB 143 A. <a href="https://www.fs.fed.us/gwjeff/core/2014-GWNF-Revised-Forest-Plan-full-document.pdf">https://www.fs.fed.us/gwjeff/core/2014-GWNF-Revised-Forest-Plan-full-document.pdf</a>

Harrison, Laura and Odell, Simon. 2016. Connectivity and ecological networks: Technical Information Note 01/2016. Research Report. The Landscape Institute, White Rose, U.K.

https://eprints.whiterose.ac.uk/106609/1/Landscape Institute 2016 Connectivity and Ecological Networks.pdf

Homer, C., C. Huang, L. Yang, B. Wylie and M. Coan. 2004. Development of a 2001 National Landcover Database for the United States. Photogrammetric Engineering and Remote Sensing, vol. 170, No. 7, July 2004, pp. 829-840.

Janowiak, M., D. Dostie, M. Wilson, M. Kucera, R. Howard Skinner, J. Hatfield, D. Hollinger, and C. Swanston. 2016. Adaptation Resources for Agriculture: Responding to Climate Variability and Change in the Midwest and Northeast. Technical Bulletin 1944. Washington, DC: U.S. Department of Agriculture. <a href="https://www.climatehubs.usda.gov/sites/default/files/AdaptationResourcesForAgriculture.pdf">https://www.climatehubs.usda.gov/sites/default/files/AdaptationResourcesForAgriculture.pdf</a>

Stein, B.A., P. Glick, N. Edelson, and A. Staudt (eds.). 2014. Climate-Smart Conservation: Putting Adaptation Principles into Practice. National Wildlife Federation, Washington, D.C. <a href="https://www.nwf.org/-/media/PDFs/Global-Warming/2014/Climate-Smart-Conservation-Final 06-06-2014.ashx">https://www.nwf.org/-/media/PDFs/Global-Warming/2014/Climate-Smart-Conservation-Final 06-06-2014.ashx</a>

Swanston, C., M. Janowiak, L. Brandt, P. Butler, S. Handler, P. Shannon, A. Lewis, K. Hall, R. Fahey, L. Scott, A. Kerber, J. Miesbauer, L. Darling, L. Parker and M. St. Pierre. 2016. Forest Adaptation Resources: Climate Change Tools and Approaches for Land Managers, 2<sup>nd</sup> edition. USDA Forest Service, Northern Research Station, General Technical Report NRS-87-2. Newtown Square, PA. <a href="https://www.nrs.fs.fed.us/pubs/52760">https://www.nrs.fs.fed.us/pubs/52760</a>

USDA Natural Resources Conservation Service. 2004. National Biology Handbook, Subpart B-Conservation Planning. Part 613: Conservation Corridor Planning at the Landscape level- Managing for Wildlife Habitat. <a href="https://www.nrcs.usda.gov/Internet/FSE\_DOCUMENTS/16/nrcs143">https://www.nrcs.usda.gov/Internet/FSE\_DOCUMENTS/16/nrcs143</a> 009912.pdf

West Virginia Division of Natural Resources. 2015. 2015 West Virginia State Wildlife Action Plan. <a href="http://www.wvdnr.gov/2015%20West%20Virginia%20State%20Wildlife%20Action%20Plan%20Submittal.pdf">http://www.wvdnr.gov/2015%20West%20Virginia%20State%20Wildlife%20Action%20Plan%20Submittal.pdf</a>

## **Appendix 1. SGCN in the Cheat Canyon CFA**

Taxa	Scientific Name	Common Name	S Rank	G Rank	Federal Status	USFWS At-Risk
Amphibians	Aneides aeneus	Green Salamander	S3	G3G4		
Amphibians	Cryptobranchus alleganiensis	Eastern Hellbender	S2	G3		
Amphibians	Necturus maculosus	Mudpuppy	S4	G5		
Amphibians	Plethodon wehrlei	Wehrle's Salamander	S4	G4		
Amphibians	Pseudotriton ruber ruber	(northern) Red Salamander	S3	G5		
Birds	Actitis macularius	Spotted Sandpiper	S2B	G5		
Birds	Ammodramus henslowii	Henslow's Sparrow	S1B	G4		
Birds	Antrostomus vociferus	Eastern Whip-poor-will	S3B	G5		Conserv
Birds	Bonasa umbellus	Ruffed Grouse	S3B,S3N	G5		
Birds	Buteo platypterus	Broad-winged Hawk	S3B	G5		
Birds	Carduelis pinus	Pine Siskin	S2B,S4N	G5		
Birds	Catharus fuscescens	Veery	S3B	G5		
Birds	Coccyzus erythropthalmus	Black-billed Cuckoo	S2B	G5		
Birds	Colinus virginianus	Northern Bobwhite	S1B, S1N	G5		
Birds	Dolichonyx oryzivorus	Bobolink	S3B	G5		
Birds	Geothlypis formosa	Kentucky Warbler	S3B	G5		
Birds	Helmitheros vermivorum	Worm-eating Warbler	S3B	G5		
Birds	Hylocichla mustelina	Wood Thrush	S3B	G5		Conserv
Birds	Limnothlypis swainsonii	Swainson's Warbler	S3B	G4		
Birds	Petrochelidon pyrrhonota	Cliff Swallow	S3B	G5		
Birds	Pooecetes gramineus	Vesper Sparrow	S2B, S2N	G5		
Birds	Riparia riparia	Bank Swallow	S2B	G5		
Birds	Scolopax minor	American Woodcock	S3B	G5		
Birds	Setophaga cerulea	Cerulean Warbler	S2B	G4		Conserv
Birds	Spizella pusilla	Field Sparrow	S3B	G5		
Birds	Vermivora chrysoptera	Golden-winged Warbler	S1B	G4		Conserv
Birds	Vermivora cyanoptera	Blue-winged Warbler	S3B	G5		

Таха	Scientific Name	Common Name	S Rank	G Rank	Federal Status	USFWS At-Risk
Butterflies and Moths	Calycopis cecrops	Red-banded Hairstreak	S3	G5		
Butterflies and Moths	Celastrina neglectamajor	Appalachian Azure	S3	G4		
Butterflies and Moths	Pieris virginiensis	West Virginia White	S2	G3?		
Cave Invertebrates	Caecidotea holsingeri	Greenbrier Valley Cave Isopod	S3	G5		
Cave Invertebrates	Phanetta subterranea	A Spider	S3	G5		
Cave Invertebrates	Rhagidia varia	A Cave Mite	S3	G5		
Cave Invertebrates	Sinella agna	A Springtail	S3	G3G4		
Cave Invertebrates	Sinella hoffmani	Hoffman's Springtail	S3	G5		
Cave Invertebrates	Stygobromus emarginatus	Greenbrier Cave Amphipod	S3	G3G4		
Cave Invertebrates	Stygobromus franzi	Franz's Cave Amphipod	S1	G3G4		
Dragonflies and Damselflies	Cordulegaster erronea	Tiger Spiketail	S2	G4		
Dragonflies and Damselflies	Gomphus fraternus	Midland Clubtail	S2	G5		
Fish	Ameiurus nebulosus	Brown Bullhead	S2	G5		
Mammals	Erethizon dorsatum	Porcupine	S3	G5		
Mammals	Microtus chrotorrhinus carolinensis	Southern Rock Vole	S2	G4T3		
Mammals	Myotis leibii	Eastern Small-footed Bat	S1	G3		
Mammals	Myotis septentrionalis	Northern Myotis	S2	G2G3	T	
Mammals	Myotis sodalis	Indiana Bat	S1	G2	E	
Mammals	Neotoma magister	Allegheny Woodrat	S3	G3G4		
Mammals	Perimyotis subflavus	Tricolored Bat	S2	G3		
Mammals	Sylvilagus obscurus	Appalachian Cottontail	S2	G4		
Mammals	Synaptomys cooperi	Southern Bog Lemming	S3	G5		
Mussels	Alasmidonta marginata	Elktoe	S1	G4		
Mussels	Elliptio dilatata	Spike	S3	G5		
Mussels	Lampsilis cardium	Plain Pocketbook	S3	G5		

Таха	Scientific Name	Common Name	S Rank	G Rank	Federal Status	USFWS At-Risk
Mussels	Lampsilis fasciola	Wavy-rayed Lampmussel	S3	G5		
Mussels	Lasmigona costata	Fluted-shell	S3	G5		
Mussels	Ligumia recta	Black Sandshell	S3	G5		
Mussels	Ptychobranchus fasciolaris	Kidneyshell	S3	G4G5		
Mussels	Strophitus undulatus	Squawfoot	S3	G5		
Plants	Calycanthus floridus var. glaucus	Carolina Allspice, Strawberry- shrub	SH	G5T5		
Plants	Carex canescens	Silvery Sedge	S3	G5		
Plants	Carex careyana	Carey's Sedge	S1	G4G5		
Plants	Carex emoryi	Emory's Sedge	S2	G5		
Plants	Dichanthelium acuminatum ssp. acuminatum	Hairy Panicgrass	S1	G5T5		
Plants	Dichanthelium meridionale	Matting Witchgrass	S3	G5		
Plants	Gymnocarpium appalachianum	Appalachian Oak Fern	S2	G3		
Plants	Juncus dichotomus	Forked Rush	S1	G5		
Plants	Lygodium palmatum	American Climbing Fern	S3	G4		
Plants	Malaxis bayardii	Bayard Long's Adder's Mouth	SH	G1G2		
Plants	Marshallia grandiflora	Monongahela Barbara's- buttons	S2	G2		Science
Plants	Najas gracillima	Slender Waternymph	S2	G5?		
Plants	Packera paupercula	Balsam Ragwort	S2	G5		
Plants	Panicum flexile	Wiry Panicgrass	S1	G5		
Plants	Populus balsamifera ssp. balsamifera	Balsam Poplar	S1	G5T5		
Plants	Potamogeton tennesseensis	Tennessee Pondweed	S2	G2		Science
Plants	Pycnanthemum muticum	Clustered Mountainmint	S1	G5		
Plants	Rosa blanda var. blanda	Smooth Rose	S2	G5T5		
Plants	Sagittaria calycina var. calycina	Long-lobe Arrowhead	S2	G5T5?		
Plants	Schoenoplectus purshianus	Clubrush, Bulrush	S3	G4G5		
Plants	Scirpus microcarpus	Red-tinge Bulrush	S3	G5		

Таха	Scientific Name	Common Name	S Rank	G Rank	Federal Status	USFWS At-Risk
Plants	Solidago patula var. patula	Roundleaf Goldenrod	S1	G5T5		
Plants	Solidago simplex ssp. randii	Rand's Goldenrod	S2	G5T4T5		
Plants	Stachys tenuifolia	Smooth Hedge-nettle	S3	G5		
Plants	Symphyotrichum laeve var. concinnum	Smooth Blue American-aster	S2	G5T4		
Plants	Trifolium stoloniferum	Running Buffalo Clover	S3	G3		
Plants	Viburnum rafinesquianum	Downy Arrow-wood	S2	G5		
Plants	Viola nephrophylla	Northern Bog Violet	SH	G5		
Plants	Vitis rupestris	Sand Grape	S2	G3		
Plants	Woodwardia areolata	Netted Chainfern	S2	G5		
Reptiles	Crotalus horridus	Timber Rattlesnake	S3	G4		
Reptiles	Graptemys geographica	Northern Map Turtle	S1	G5		
Reptiles	Terrapene carolina carolina	Eastern Box Turtle	S5	G5T5		
Reptiles	Virginia valeriae pulchra	Mountain Earthsnake	S2	G5T3T4		
Snails	Discus whitneyi	Forest Disc	S2	G5		
Snails	Fontigens tartarea	Organ Cavesnail	S2	G2		
Snails	Hawaiia alachuana	Southeastern Gem	S3	G4G5Q		
Snails	Helicodiscus shimeki	Temperate Coil	S3	G5		
Snails	Hendersonia occulta	Cherrystone Drop	S3	G4		
Snails	Mesomphix perlaevis	Smooth Button	S3	G4G5		
Snails	Stenotrema edvardsi	Ridge-and-valley Slitmouth	S3	G4G5		
Snails	Stenotrema simile	Bear Creek Slitmouth	S2	G2		
Snails	Striatura ferrea	Black Striate	S3	G5		
Snails	Triodopsis platysayoides	Flat-spired Three-toothed Landsnail	S1	G1	Т	
Snails	Triodopsis vulgata	Dished Threetooth	S2	G5		
Snails	Vallonia excentrica	Iroquois Vallonia	S3	G5		
Snails	Ventridens acerra	Glossy Dome	S2	G4		
Snails	Ventridens arcellus	Golden Dome	S3	G4		

Таха	Scientific Name	Common Name	S Rank	G Rank	Federal Status	USFWS At-Risk
Tiger Beetles	Cicindela ancocisconensis	Appalachian Tiger Beetle	S3	G3		

S Rank (State Rank) and G Rank (Global Rank) Conservation Status: 1= Critically Imperiled, 2 = Imperiled, 3 = Vulnerable, 4 = Apparently Secure, 5 = Secure, NR = Not Ranked, T = Subspecies or Varieties, B = Breeding, N = Non-breeding, S#S# or G#G# indicates range of uncertainty of conservation status.

Federal Status: T= Threatened, E = Endangered.

USFWS Priority At Risk (2021): Conserv = need management attention, Science = need more research.

## **Appendix 2. Priority SGCN, Known Stresses and Actions**

Forests and Woodlands				
Common Name	Local Stress	Action		
Green Salamander	Habitat degradation	Buffer rocky outcrops and known occupied habitat		
Eastern Whip-poor- will	<ul> <li>Collision mortality</li> <li>Forest maturation.</li> <li>Understory habitat degradation from deer overabundance.</li> <li>Possible declines in prey.</li> </ul>	<ul> <li>Road signage in high density areas</li> <li>Develop and implement BMPs for timber management and prescribed fire</li> <li>Reduce deer abundance.</li> </ul>		
Ruffed Grouse	<ul><li>Forest fragmentation.</li><li>Forest maturation.</li><li>Incompatible forest structure.</li></ul>	Create early-successional habitat through forest management within core forests.		
Broad-winged Hawk	Collision mortality	Road signage in high density areas		
Wood Thrush	<ul> <li>Forest fragmentation and loss.</li> <li>Understory habitat degradation from deer overabundance.</li> <li>Lack of forest diversity</li> </ul>	<ul> <li>Maintain and improve core forests with scattered openings and well- developed understories.</li> <li>Reduce local deer populations.</li> </ul>		
American Woodcock	Consumptive use if decline in migrant woodcocks increases hunting pressure in breeding population	Adjust federal & state hunting regulations if needed		
Cerulean Warbler	<ul> <li>Forest fragmentation and loss from residential development and industrial activities</li> <li>Incompatible forest structure</li> </ul>	Implement BMPs on public and private lands		
Golden-winged Warbler	<ul><li>Forest maturation, incompatible forest structure</li><li>Habitat loss on wintering grounds.</li></ul>	Implement BMPs on public and private lands		
Blue-winged Warbler	<ul><li>Forest maturation, incompatible forest structure</li><li>Habitat loss on wintering grounds</li></ul>	Implement BMPs on public and private lands		

Forests and Woodlands				
Common Name	Local Stress	Action		
West Virginia White	<ul> <li>Females laying eggs on invasive garlic mustard causing larval death</li> <li>Loss of toothworts (Cardamine) from legacy land uses</li> </ul>	Monitor and control invasive garlic mustard		
Appalachian Oak Fern	<ul> <li>Deer Browse</li> <li>Recreation impacts (hiking, rock-climbing, off-road vehicles)</li> <li>Habitat Destruction</li> </ul>	<ul> <li>Manage deer populations where abundant</li> <li>Manage recreation to avoid rare plants</li> <li>Habitat protection</li> </ul>		
Timber Rattlesnake	<ul><li>Illegal Collection</li><li>Persecution</li><li>Habitat Degradation</li></ul>	<ul> <li>Outreach to spread awareness about illegal collection and reduce persecution</li> <li>Follow forestry BMPs and avoid rocky areas used as denning and gestation habitat</li> </ul>		
Eastern Box Turtle	<ul><li>Illegal collection</li><li>Road mortality</li><li>Disease</li></ul>	<ul><li>Landowner outreach</li><li>Road signage around wildlife corridors</li></ul>		
Flat-spired Three- toothed Land Snail	<ul><li>Off-trail recreational activities</li><li>Climate Change</li></ul>	Restrict off-trail recreational activities		

Rock Outcrop, Cliff, Talus and Barren Habitats				
Common Name	Local Stress	Action		
Cave Salamander	Habitat degradation	<ul> <li>Maintain forested buffers around Calcareous Cliffs and Talus.</li> <li>Restrict access.</li> </ul>		
Green Salamander	Habitat degradation	Buffer rocky outcrops and known occupied habitat		
Flat-spired Three- toothed Land Snail	<ul><li>Off-trail recreational activities</li><li>Climate Change</li></ul>	Restrict off-trail recreational activities		

Aquatic, Floodplain and Riparian Habitats					
Common Name	Local Stress	Action			
Eastern Hellbender	<ul><li>Loss of riparian buffers.</li><li>Increased sediment.</li></ul>	<ul> <li>Angler outreach and education</li> <li>Improve water quality</li> <li>Restore and protect riparian buffers.</li> <li>Fence livestock out of streams.</li> </ul>			
Mudpuppy	<ul><li>Persecution</li><li>Water Quality degradation</li></ul>	<ul><li>Angler outreach and education</li><li>Improve water quality</li></ul>			
Midland Clubtail	Poor water quality and sedimentation in ponds	<ul> <li>Improve and maintain water quality in ponds</li> <li>Wastewater and stormwater treatment and sediment control</li> </ul>			
Popeye Shiner	<ul><li>Stream modifications, dams and aquatic passage barriers</li><li>Acid mine drainage</li></ul>	<ul><li>Enhance aquatic organism passage</li><li>Treat acid mine drainage</li></ul>			
Carey's Sedge	<ul> <li>Logging and ground disturbance could impact population</li> </ul>	Re-survey and protect site			
Forked Rush	<ul><li>Hydrologic changes</li><li>Flooding</li></ul>	Protect and maintain hydrology and vegetation cover			
Bayard Long's Adder's Mouth	• Unknown	• Resurvey			
Monongahela Barbara's-buttons	<ul> <li>Recreation impacts</li> <li>Flooding</li> <li>Non-native invasive species</li> </ul>	<ul> <li>Manage recreation</li> <li>Protect and maintain hydrology and vegetation cover</li> <li>Monitor and control non-native invasive species</li> </ul>			
Slender Waternymph	<ul> <li>Water quality degradation in High Allegheny Wetlands</li> <li>Flooding intensification</li> </ul>	<ul> <li>Improve and maintain water quality</li> <li>Protect and maintain hydrology and vegetation cover</li> </ul>			

	Aquatic, Floodplain and Riparian Habitats				
Common Name	Local Stress	Action			
Balsam Ragwort	<ul><li>Trampling</li><li>Flooding intensification</li></ul>	<ul> <li>Resurvey</li> <li>Manage access and recreation</li> <li>Protect and maintain hydrology and vegetation cover</li> </ul>			
Wiry Panicgrass	• Unknown	Resurvey			
Balsam Poplar	Loss of High Allegheny Wetlands	Protect habitat			
Tennessee Pondweed	<ul><li>Water quality degradation</li><li>Flooding intensification</li></ul>	<ul> <li>Improve and maintain water quality</li> <li>Protect and maintain hydrology and vegetation cover</li> </ul>			
Long-lobe Arrowhead	<ul> <li>Vegetation management at Lake- O-the-Woods</li> </ul>	<ul><li>Resurvey</li><li>Avoid rare plants during vegetation management activities</li></ul>			
Smooth Blue American-aster	<ul><li>Hydrological changes</li><li>Trampling</li></ul>	<ul> <li>Protect and maintain hydrology and vegetation cover</li> <li>Manage access and recreation</li> </ul>			
Sand Grape	<ul> <li>Hydrological changes</li> <li>Flood intensification</li> <li>Water quality degradation</li> <li>Non-native invasive species (especially Japanese Knotweed)</li> <li>Trampling and Off-road vehicles</li> </ul>	<ul> <li>Protect and maintain hydrology and vegetation cover</li> <li>Improve and maintain water quality</li> <li>Monitor and control invasive species</li> <li>Manage access and recreation</li> </ul>			
Netted Chainfern	<ul><li>Recreation impacts</li><li>Non-native invasive species</li></ul>	<ul> <li>Manage access and recreation</li> <li>Monitor and control invasive species</li> </ul>			

Agricultural and Developed Habitats				
Common Name	Local Stress	Action		
Eastern Whip-poor- will	<ul> <li>Forest maturation.</li> <li>Understory habitat degradation.</li> <li>Deer overabundance.</li> <li>Collision mortality</li> </ul>	<ul> <li>Develop and implement BMPs for timber management and prescribed fire</li> <li>Reduce deer abundance.</li> <li>Install road signage where abundant</li> </ul>		
Henslow's Sparrow	<ul> <li>Succession on formerly mined lands</li> <li>Loss of grassland and early-successional habitat</li> </ul>	Maintain grassland and early- successional habitat		
American Woodcock	Consumptive use if decline in migrant woodcocks increases hunting pressure in breeding population	Adjust federal & state hunting regulations if needed		
Field Sparrow	Nest destruction from mowing	<ul><li>Landowner outreach</li><li>Adjust timing of mowing</li></ul>		
Blue-winged Warbler	<ul> <li>Forest maturation, incompatible forest structure</li> <li>Habitat loss on wintering grounds</li> </ul>	Implement BMPs on public and private lands		
Eastern Box Turtle	<ul><li>Illegal collection</li><li>Road mortality</li><li>Disease</li></ul>	Landowner outreach     Road signage around wildlife corridors		

## Appendix 3. Habitats on Public Lands

Public Land	Terrestrial Habitat	Aquatic Habitat
Cheat Canyon Wildlife Management Area	<ul> <li>Forest and Woodland</li> <li>Dry-Mesic Oak Forests</li> <li>Dry Oak (Pine) Forests</li> <li>Mixed Mesophytic Forests</li> <li>Northern Hardwood Forests</li> <li>Pine-Oak Rocky Woodlands</li> <li>Rock Outcrops, Cliffs and Talus, and Shale Barrens</li> <li>Acidic Rock Outcrops, Cliffs, and Talus</li> <li>Calcareous Cliffs and Talus</li> <li>Aquatic, Floodplain, and Riparian</li> <li>Open Water</li> <li>River Floodplains</li> <li>Small Stream Riparian Habitats</li> <li>Agricultural and Developed</li> <li>Agriculture</li> <li>Developed</li> </ul>	<ul> <li>Headwater Creek, Moderate         Gradient, Cool</li> <li>Headwater Creek, High Gradient,         Cool</li> <li>Medium River, Moderate Gradient,         Warm</li> <li>Large River, Moderate Gradient,         Warm</li> </ul>
Snake Hill Wildlife Management Area	<ul> <li>Forest and Woodland</li> <li>Dry-Mesic Oak Forests</li> <li>Dry Oak (Pine) Forests</li> <li>Mixed Mesophytic Forests</li> <li>Northern Hardwood Forests</li> <li>Pine-Oak Rocky Woodlands</li> <li>Rock Outcrops, Cliffs and Talus, and Shale Barrens</li> <li>Acidic Rock Outcrops, Cliffs. And Talus</li> <li>Calcareous Cliffs and Talus</li> <li>Aquatic, Floodplain, and Riparian</li> <li>Open Water</li> <li>River Floodplains</li> <li>Small Stream Riparian Habitats</li> <li>Agricultural and Developed</li> <li>Agriculture</li> <li>Developed</li> </ul>	<ul> <li>Headwater Creek, Low Gradient, Warm</li> <li>Headwater Creek, High Gradient, Cool</li> <li>Large Gradient, Low Gradient, Warm</li> <li>Large River, Moderate Gradient, Warm</li> </ul>

Public Land	Terrestrial Habitat	Aquatic Habitat
Coopers Rock State Forest	<ul> <li>Forest and Woodland</li> <li>Dry-Mesic Oak Forests</li> <li>Dry Oak (Pine) Forests</li> <li>Mixed Mesophytic Forests</li> <li>Northern Hardwood Forests</li> <li>Pine-Oak Rocky Forests</li> <li>Rock Outcrops, Cliffs and Talus, and Shale Barrens</li> <li>Calcareous Cliffs and Talus</li> <li>Aquatic, Floodplain, and Riparian</li> <li>Open Water</li> <li>River Floodplains</li> <li>Small Stream Riparian         <ul> <li>Habitats</li> </ul> </li> <li>Agricultural and Developed</li> <li>Agriculture</li> <li>Developed</li> </ul>	<ul> <li>Headwater Creek, Moderate Gradient, Cool</li> <li>Headwater Creek, High Gradient, Cool</li> </ul>

# **Appendix 4. Stream Impairments**

Reach Code	AUID	Common Name	Impairments
05020004001707	WVMC-12_00	BigSandyCreek	Bio, Fecal, Ph, Iron,
05020004003853	WVMC-2.5-A_00	BirchHollow	Fecal,
05020004001250	WVMC-11_00	BullRun	Bio, Ph, Aluminum, Iron,
05020004001296	WVMC-(L1)_00	CheatLake	Methylmerc,
05020004001283	WVMC_01	CheatRiver	Iron,
05020004001665	WVMC-2.5_00	ColesRun	Bio, Fecal, Iron,
05020004000685	WVMC-13.5_00	ConnerRun	Ph, Aluminum, Iron,
05020004000561	WVMC-6-(L1)_00	CoopersRockLake	Chlorophyl,
05020004001271	WVMC-3_00	CrammeysRun	Fecal, Iron,
05020004001240	WVMC-16_00	GreensRun	Bio, Ph, Aluminum, Iron,
05020004000559	WVMC-2.7_00	KellyRun	Bio, Fecal, Iron,
05020004001255	WVMC-11-D_00	LeftForkBullRun	Ph, Aluminum, Iron,
05020004001797	WVMC-11-B-1_00	LickRun	Ph, Aluminum, Iron,
05020004000451	WVMC-12-A-1_00	LittleLaurelRun	Ph, Al_trout, Iron_trout,
05020004001267	WVMC-5_00	MapleRun	Ph, Aluminum,
05020004001257	WVMC-11-A_00	MiddleRun	Ph, Aluminum, Iron,
05020004001258	WVMC-11-B_00	MountainRun	Ph, Aluminum, Iron,
05020004000569	WVMC-12-0.7A_00	ParkerRun	Fecal, Ph, Iron,
05020004001259	WVMC-11-E_00	RightForkBullRun	Bio, Ph, Aluminum, Iron,
05020004001241	WVMC-16-A_00	SouthFork/GreensRun	Bio, Ph, Aluminum, Iron,
05020004000497	WVMC-12-0.5A_00	SovernRun	Bio, Fecal, Ph,
			Aluminum, Iron,
05020004000682	WVMC-12-0.2A_00	UNT/BigSandyCreekRM2.91	Ph, Aluminum, Iron,
05020004001256	WVMC-11-0.1A_00	UNT/BullRunRM1.64	Ph, Aluminum, Iron,
05020004001260	WVMC-11-C_00	UNT/BullRunRM3.73	Ph, Aluminum, Iron,
05020004001278	WVMC-0.1_00	UNT/CheatRiverRM1.85	Ph, Aluminum, Iron,
05020004005366	WVMC-0.5_00	UNT/CheatRiverRM4.07	Ph, Aluminum, Iron,
05020004001275	WVMC-2.3_00	UNT/CheatRiverRM7.70	Ph, Aluminum, Iron,
05020004001274	WVMC-2.4_00	UNT/CheatRiverRM8.39	Ph, Aluminum, Iron,
05020004001819	WVMC-16-E_00	UNT/GreensRunRM6.88	Bio,
05020004001244	WVMC-16-A-1_00	UNT/SouthForkRM0.63/GreensRun	Bio, Ph, Aluminum, Iron,
05020004001268	WVMC-4_00	WhitesRun	Bio, Fecal, Iron,

#### **Appendix 5. Partners and Assistance Provided**

The table below lists partners and assistance provided to landowners for wildlife conservation actions in the CFA.

Partner	Role/Assistance Provided
American Forest Foundation (AFF)  https://www.forestfoundation.org/  https://www.familyforestcarbon.org/	<ul> <li>The American Forest Foundation's mission is to deliver meaningful conservation impact through the empowerment of family forest landowners.</li> <li>The American Tree Farm System (ATFS) recognizes landowners for their good stewardship and adhering to the ATFS Standards of Sustainability while meeting their own goals and objectives for their land.</li> <li>The Family Forest Carbon Program focuses on two specific practices: Growing Mature Forests (encouraging Forest Management Plans) and Enhancing the Future Forest (control of competing vegetation to improve regeneration before or after a regeneration harvest)</li> </ul>
Appalachian Mountains Joint Venture (AMJV)  https://amjv.org/	The Appalachian Mountains Joint Venture (AMJV) is a regional partnership of state and federal agencies, conservation organizations, and universities who work to restore and sustain viable populations of native birds and their habitats in the Appalachian Mountains. AMJV works with partners to provide private landowners with guidance and opportunities to improve habitat for birds and other wildlife.
Cave Conservancy of the Virginias (CCV)  https://caveconservancyofvirginia.org/	<ul> <li>Promoting conservation, management, knowledge and acquisition of caves and karst resources in Virginia and West Virginia</li> <li>Contributes to educational, research and environmental protection projects</li> <li>Funds a variety of cave and karst education, outreach, research, cleanup and acquisition projects.</li> <li>Provides research scholarships and stipends for graduate and undergraduate students</li> <li>Supports Project Underground environmental education program to promote a better understand of caves and karst lands.</li> </ul>

Partner	Role/Assistance Provided
Consulting Foresters <a href="https://wvforestry.com/forestry-consultants/">https://wvforestry.com/forestry-consultants/</a>	<ul> <li>Developing Forest Stewardship Plans</li> <li>Promoting Forestry BMPs</li> <li>Designing forest management practices to achieve landowner goals and ecological objectives</li> <li>Assisting landowners with developing forest carbon projects aimed at achieving verifiable carbon sequestration through improved forest management practices</li> </ul>
Cooper's Rock Foundation  http://coopersrock.org/	<ul> <li>Preserving and enhancing the multiple uses of the Coopers Rock State Forest and the Snake Hill Wildlife Management Area.</li> <li>CRF is dedicated to community service and education, habitat restoration, cleaning up the forest, trail maintenance and development, acquiring new public lands and much more.</li> </ul>
<ul> <li>Forest Certification Programs:</li> <li>American Tree Farm System (ATFS)         <ul> <li>https://www.treefarmsystem.org/</li> </ul> </li> <li>Sustainable Forestry Initiative (SFI)         <ul> <li>https://www.forests.org/</li> <li>https://www.wvfa.org/sfi/</li> </ul> </li> <li>Forest Stewardship Council (FSC)         <ul> <li>https://fsc.org/en</li> </ul> </li> </ul>	Resources, assistance and certification for sustainable forest management on public and private lands
Friends of the Cheat <a href="https://www.cheat.org/">https://www.cheat.org/</a>	Working to restore, preserve and promote the outstanding natural qualities of the Cheat River through watershed restoration, mapping, monitoring, education, outreach, and providing access to recreational opportunities.
Master Naturalists Program <a href="http://mnofwv.org/">http://mnofwv.org/</a>	<ul> <li>Training interested people in the fundamentals of natural history, nature interpretation and teaching.</li> <li>Instilling an appreciation of the importance of responsible environmental stewardship.</li> <li>Providing a corps of highly qualified volunteers to assist government agencies, schools and non-government organizations with research, outdoor recreation development, and environmental education and protection</li> </ul>

Partner	Role/Assistance Provided
National Speleological Society (NSS) <a href="https://caves.org/">https://caves.org/</a>	<ul> <li>Promotes safe and responsible caving practices, effective cave and karst management, speleology, and conservation.</li> <li>Members work together in NSS grottos (i.e, chapters), regions, surveys, and sections to develop ideas and pursue projects in the areas of speleology, as well as cave conservation, management, preservation, restoration, exploration, surveying, rescue, equipment, techniques, and education.</li> <li>Provides information to landowners on hunting and</li> </ul>
National Wild Turkey Federation (NWTF) <a href="https://www.nwtf.org/">https://www.nwtf.org/</a>	<ul> <li>Provides information to landowners on fluiting and habitat management for wild turkey and other wildlife</li> <li>Partners with state and federal agencies on hunting access and habitat management for wild turkey and other wildlife species</li> </ul>
Outdoor Heritage Conservation Fund (OHCF) <a href="https://commerce.wv.gov/boards-commissions/outdoor-heritage-conservation-fund/">https://commerce.wv.gov/boards-commissions/outdoor-heritage-conservation-fund/</a>	The Outdoor Heritage Conservation Fund (OHCF) protects lands that host West Virginia's wild and wonderful natural resources. The OHCF's land-protection projects can include important wildlife habitats, working forests and farmlands, as well as hunting, fishing, and outdoor recreational areas. The OHCF is working to protect the best of our natural resources for all West Virginians.
Ruffed Grouse Society/American Woodcock Society (RGS) https://ruffedgrousesociety.org/#	<ul> <li>Creates healthy forest habitat for the benefit of ruffed grouse, American woodcock and other forest wildlife</li> <li>Works with landowners and government agencies to develop critical habitat using scientific management practices</li> <li>RGS works with the forest product industry, including landowners, foresters, loggers, and forest product manufacturers, to scale up capacity building, investment and conservation benefits from working forests to the landscape scale.         https://ruffedgrousesociety.org/the-ruffed-grouse-society-model-of-working-forests/     </li> </ul>

Partner	Role/Assistance Provided
The Conservation Fund (TCF) <a href="https://www.conservationfund.org/whe">https://www.conservationfund.org/whe</a> <a href="re-we-work/west-virginia">re-we-work/west-virginia</a>	Works with public, private and nonprofit partners to protect America's legacy of land and water resources through land acquisition, sustainable community and economic development, and leadership training, emphasizing the integration of economic and environmental goals.
The Nature Conservancy (TNC) <a href="https://www.nature.org/en-us/about-us/where-we-work/united-states/west-virginia/">https://www.nature.org/en-us/about-us/where-we-work/united-states/west-virginia/</a>	<ul> <li>Assist public land managers with land protection, management and restoration to maintain landscape resilience and connectivity</li> <li>Assist private landowners with land protection and improved management, including conservation easements and forest carbon projects</li> <li>Manages a network of nature preserves and conservation easements for conservation and recreation</li> </ul>
Trout Unlimited (TU)  • <a href="http://www.wvtu.org/">http://www.wvtu.org/</a> • <a href="http://www.tu.org/">http://www.tu.org/</a>	<ul> <li>Plans and implements restoration projects with landowners and in coordination with USFWS Partners program and USDA Natural Resource Conservation Service and Forest Service and other partners</li> <li>Projects focus on riparian corridor and in-stream habitat restoration, invasive weed treatment and aquatic passage barrier removal/replacement to benefit brook trout and other wildlife species</li> </ul>
US Fish and Wildlife Service (USFWS)  Partners for Fish and Wildlife Program <a href="https://www.fws.gov/northeast/ecologicalservices/partners.html">https://www.fws.gov/northeast/ecologicalservices/partners.html</a>	<ul> <li>Provides technical and financial assistance to private landowners for restoration and enhancement of fish and wildlife habitat for the benefit of Federal Trust species (Migratory Birds, Threatened and Endangered and At-Risk Species)</li> <li>Efforts focus on controlling nonnative invasive plants, managing livestock access to forests, wetland restoration, riparian buffer planting and fencing, instream habitat improvement, aquatic passage barrier removal and creating pollinator habitat</li> <li>Works in coordination with the USDA Natural Resources Conservation Service farm bill programs, Trout Unlimited and other partners</li> </ul>

Partner	Role/Assistance Provided
USDA Farm Service Agency (FSA)  https://www.fsa.usda.gov/state- offices/West-Virginia/programs/index  Conservation Reserve Program (CRP)  Conservation Reserve Enhancement Program (CREP)  State Acres for Wildlife Enhancement (SAFE)  Farmable Wetlands Program (FWP)  Grasslands Reserve Program (GRP)	<ul> <li>CRP provides rental payments to agricultural producers participating voluntarily to safeguard environmentally sensitive land, conserve water quality, control soil erosion and enhance wildlife habitat, including floodplain wetlands.</li> <li>CREP provides extra incentives and payments to eligible producers to reduce soil erosion and pollution, improve water quality and enhance terrestrial and aquatic wildlife habitat through practices such as riparian buffers and wetland restoration</li> <li>The State Acres for Wildlife Enhancement (SAFE) Initiative provides farmers and landowners with assistance to establish wetlands, grasses and trees to enhance important wildlife populations by creating critical habitat and food sources, while protecting soil and water health.</li> <li>The Farmable Wetlands Program (FWP) provides farmers and ranchers annual rental payments in return for restoration wetlands and wetland buffers zones.</li> <li>The Grassland Reserve Program (GRP) provides farmers a rental payment to voluntarily prevent grazing and pasture land from being converted into cropland or urban development.</li> </ul>

Partner	Role/Assistance Provided
USDA Natural Resources Conservation Service (NRCS): https://www.nrcs.usda.gov/wps/portal/ nrcs/main/wv/programs/financial/ Environmental Quality Incentive Program (EQIP)  Conservation Stewardship Program (CSP) Agricultural Management and Assistance Program (AMA) Agricultural Conservation Easement Program (ACEP) Climate Smart Agricultural and Forestry Activities	<ul> <li>EQIP provides cost-share to forest and agricultural landowners targeting for activities such as forestry and grazing BMPs, reduction of nutrient, sediment and pesticide pollution, stream restoration and wildlife habitat enhancement, including stream buffers</li> <li>Working Lands for Wildlife is a partnership between NRCS and USFWS to work with agricultural producers and forest land managers on habitat conservation for seven at-risk species, including Golden-winged Warbler</li> <li>The RCPP-EQIP Cerulean Warbler Initiative is designed to enhance Cerulean Warbler habitat and increase their populations</li> <li>The RCPP-EQIP WV Aquatic Passage-Working Farms project is a partnership between NRCS, TU and USFWS designed to improve fish and aquatic wildlife habitat, reduce infrastructure risk and increase flood resiliency.CSP provides payments to farm and forest landowners for actively managing, maintaining and expanding conservation activities to enhance natural resources and improve their business operations. Priority resource concerns for funding include terrestrial habitat for wildlife and invertebrates.</li> <li>AMA provides technical and financial assistance to agricultural producers on a voluntary basis to address issues such as water management, water quality and erosion control by incorporating conservation into their farming operations.</li> <li>ACEP is a voluntary program providing technical and financial assistance to landowners for both agricultural land easements and wetland reserve easements to protect farmland and wetland habitat.</li> </ul>

Partner	Role/Assistance Provided
	The West Virginia Agricultural Land Protection Authority and County Farmland Protection Boards are authorized through WV Department of Agriculture, under the Voluntary Farmland Protection Act, to
West Virginia Agricultural Land Protection Authority and County Farmland Protection Boards  http://wvfp.org/	<ul> <li>Assist in sustaining the farming community</li> <li>Provide sources of agricultural products within the state for citizens of the state</li> <li>Control the urban expansion which is consuming the agricultural land, topsoil and woodland of the state</li> <li>Curb the spread of urban blight and deterioration</li> <li>Protect agricultural land and woodland as open-space land</li> <li>Enhance tourism</li> <li>Protect worthwhile community values, institutions &amp; landscapes which are inseparably associated with traditional farming</li> </ul>
West Virginia Association for Cave Studies (WVACS) <a href="https://www.wvacs.org/">https://www.wvacs.org/</a>	<ul> <li>Contributes to cave surveys and research</li> <li>Hosts cave scientists and graduate students pursuing cave research at field stations in Greenbrier County</li> </ul>
West Virginia Cave Conservancy <a href="https://wvcc.net/">https://wvcc.net/</a>	<ul> <li>Manages caves to protect sensitive cave resources and environments</li> <li>Educates and provides expertise to landowners, developers, local governments and the public on the value of cave and karst resources</li> <li>Organizes cave and karst conservation projects including sinkhole cleanups and livestock barrier fences.</li> <li>Preserves access to significant caves through ownership and management agreements</li> <li>Sponsor research and survey projects on WVCC caves</li> </ul>
West Virginia Land Trust (WVLT) <a href="https://www.wvlandtrust.org/">https://www.wvlandtrust.org/</a>	WVLT's mission is to protect land with significant conservation values through the use of conservation easements and real estate acquisitions, and by working with a statewide network of partners to build a passionate land conservation movement in the state.

Partner	Role/Assistance Provided
West Virginia Scenic Trails Association (WVSTA)  https://www.wvscenictrails.org/	<ul> <li>Serves the outdoor community by building and maintaining the Allegheny Trail and other trails in partnership and cooperation with landowners, managers, and others.</li> <li>Maintains, preserves, protects, and promotes this challenging and scenic foot trail (that will exceed 300 miles) running southward from the Mason-Dixon Line through WV and VA to the Appalachian Trail.</li> <li>Furthers the conservation of wild pristine lands and wildlife and protect areas of natural beauty and historic interest through stewardship</li> </ul>
West Virginia University Extension Service (WVU Extension):  • Forestry <a href="https://extension.wvu.edu/natural-resources/forestry">https://extension.wvu.edu/natural-resources/forestry</a> • Wildlife <a href="https://extension.wvu.edu/natural-resources/wildlife">https://extension.wvu.edu/natural-resources/wildlife</a>	<ul> <li>Landowner technical assistance and information on financial assistance for forest and wildlife management</li> <li>Training workshops and conferences on forestry Best Management Practices and safety practices</li> </ul>

Partner	Role/Assistance Provided	
WV Conservation Agency (WVCA) and Southern Conservation District (SCD)  http://www.wvca.us  Ag Enhancement Program (AgEP)  Non-Point Source Program  Stream Partners Program	<ul> <li>The Ag Enhancement Program (AgEP), administered by Conservation Districts and the WVCA, offers technical and financial assistance to implement conservation best management practices for the reduction of nutrients and sediment entering waterways and increasing farm profitability and sustainability. Practices may include invasive species management and exclusion fencing to protect streams, wetlands and other environmentally sensitive areas.</li> <li>Through Conservation Districts, the statewide Non-Point Source Program uses federal Clean Water Act, Section programs to reduce nonpoint source pollution related to agriculture, construction and urban stormwater management.</li> <li>Through the Stream Partners Program, WVDNR, WVCA, WVDOF and WVDEP provide grants up to \$5,000 to citizens' groups who want to improve, restore, protect, study or celebrate the state's rivers and streams.</li> </ul>	
<ul> <li>WV Department of Environmental Protection (WVDEP)</li> <li>Nonpoint Source Program         <ul> <li>https://dep.wv.gov/WWE/Programs</li> <li>/nonptsource/Pages/home.aspx</li> </ul> </li> <li>Watershed Based Plans         <ul> <li>https://dep.wv.gov/WWE/Programs</li> <li>/nonptsource/WBP/Pages/WBP.aspx</li> </ul> </li> <li>Save Our Streams Program         <ul> <li>https://dep.wv.gov/WWE/getinvolv</li> <li>ed/sos/Pages/default.aspx</li> </ul> </li> <li>Rehabilitation Environmental Action         <ul> <li>Plan (REAP)</li> <li>https://dep.wv.gov/environmental-advocate/reap/Pages/default.aspx</li> </ul> </li> <li>WVDEP Youth Environmental         <ul> <li>Program (YEP)</li> <li>https://dep.wv.gov/environmental-advocate/yep/Pages/default.aspx</li> </ul> </li> </ul>	<ul> <li>Supports partners and citizen-based watershed organizations in restoring impaired watersheds</li> <li>Provides assistance in proper installation and maintenance of Best Management Practices</li> <li>Provides funding for projects by watershed groups and partners to improve water quality in watersheds listed as impaired, including the Greenbrier River and many tributaries</li> <li>Practices include wastewater treatment, agricultural BMPs, rain gardens for stormwater runoff, streambank restoration and community outreach</li> <li>Save our Streams provides training for volunteers to monitor local wadable streams and rivers</li> <li>REAP provides communities with technical, financial and resource assistance in cleanup efforts.</li> <li>YEP organizes youth and volunteer groups for hands-on conservation projects</li> </ul>	

Partner	Role/Assistance Provided
WV Department of Health and Human Resources (WVDHHR)  On-Site Sewage Program <a href="https://www.wvdhhr.org/phs/sewage/index.asp">https://www.wvdhhr.org/phs/sewage/index.asp</a>	Provides rule interpretation and technical assistance on conventional and non-conventional on-site sewage systems, including information on septic systems, installers, permits, fees and loan programs.
WV Division of Forestry (WVDOF) <a href="http://www.wvforestry.com/">http://www.wvforestry.com/</a>	<ul> <li>Oversees the Managed Timberland Program to provide tax incentives for landowners who manage their forest land sustainably according to a management plan</li> <li>Oversee timber sales and Best Management Practices</li> <li>Provides training workshops for loggers on safety and Best Management Practices</li> <li>Maintains list of consulting foresters who can help landowners with Forest Stewardship Plans to enhance wildlife habitat</li> <li>Protection of large private forest tracts through Forest Legacy Program</li> </ul>
WV Division of Natural Resources (WVDNR) https://wvdnr.gov/	<ul> <li>Identification of SGCN and rare communities</li> <li>Education, outreach and teaching resources</li> <li>Field guides, Landscaping and Management guidelines</li> <li>Fish and game management</li> <li>Habitat restoration assistance</li> <li>Natural Areas Program</li> </ul>

#### **Appendix 6. Resources**

The following resources may provide additional information to landowners and partners seeking to manage habitat for priority SGCN in this CFA.

Long Range Plan for the Monongahela Conservation District
Summarizes natural resources conditions and resource concerns and project priorities that could be addressed through NRCS technical and financial assistance. Available at:
https://www.nrcs.usda.gov/wps/portal/nrcs/detailfull/wv/programs/financial/eqip/?cid=nrcseprd116 7606
Living on Karst- A Reference Guide for Landowners in Limestone Regions
http://www.livingonkarst.org/living on karst.htm
Guidelines for Cave and Karst Protection- IUCN
https://www.iucn.org/content/guidelines-cave-and-karst-protection-0
A Guide to Responsible Caving, by the National Speleological Society
https://caves.org/brochure/Guide_to_Resp_Caving_2016.pdf
National Wild Turkey Foundation- Landowner's Toolbox
https://www.nwtf.org/conservation/category/landownershttps://caves.org/brochure/Guide to Resp Caving 2016.pdf-tool-box

Cerulean Warbler Management Guidelines for Enhancing Breeding Habitat in Appalachian Hardwood Forests

http://amjv.org/wp-content/uploads/2018/06/cerulean\_guide\_1-pg\_layout.pdf

Best Management Practices for Golden-winged Warbler Habitats in the Appalachian Region: A Guide for Land Managers and Landowners.

https://www.allaboutbirds.org/bbimages/clo/pdf/GWWA-APPLRegionalGuide 130808 lo-res.pdf

Wildlife Habitat Council Integrated Vegetation Management Project Guidance for Infrastructure Corridors: <a href="https://www.wildlifehc.org/wp-content/uploads/2015/11/WHC-Integrated-Vegetation-Management-Project-Guidance.pdf">https://www.wildlifehc.org/wp-content/uploads/2015/11/WHC-Integrated-Vegetation-Management-Project-Guidance.pdf</a>

West Virginia Pollinator Handbook – A Field Office Technical Guide Reference to management of pollinators and their habitats. Developed by WV NRCS Ecological Sciences in conjunction with WV Division of Natural Resources and the Xerces Society for Invertebrate Conservation.

http://xerces.org/sites/default/files/publications/12-049.pdf

Brochures about Aquatic Invasive Species, Forest Pests and Pathogens, and Invasive Plant Species

https://www.nrcs.usda.gov/wps/portal/nrcs/main/wv/technical/ecoscience/invasive/

West Virginia Invasive Species Strategic Plan and Voluntary Guidelines, 2014

https://eos.ucs.uri.edu/seagrant Linked Documents/mdu/2014-09 RO Anderson M INV-3b.pdf

Fighting Invasive Plants in West Virginia <a href="http://www.wvnps.org/FightingInvasives.pdf">http://www.wvnps.org/FightingInvasives.pdf</a>
American Forest Foundation: Woodland owners planning tool for forest management <a href="https://mylandplan.org/">https://mylandplan.org/</a>
The Nature Conservancy Resilient Land Mapping Tool and Documents: <a href="http://maps.tnc.org/resilientland/">http://maps.tnc.org/resilientland/</a>
USDA Forest Service, Northern Research Station's Climate Change Atlas: documentation of current and possible future distribution of 134 tree species and 147 bird species in the Eastern United States <a href="https://www.fs.fed.us/nrs/atlas/">https://www.fs.fed.us/nrs/atlas/</a>
Rudnick, D.A. et al. 2012. The Role of Landscape Connectivity in Planning and Implementing Conservation and Restoration Priorities. Ecological Society of America. <a href="https://applcc.org/cooperative/our-organization/rudnick-et-al2012-the-role-of-landscape-connectivity-in-planning-and-implementing-conservation-and-restoration-priorities">https://applcc.org/cooperative/our-organization/rudnick-et-al2012-the-role-of-landscape-connectivity-in-planning-and-implementing-conservation-and-restoration-priorities</a>

Adaptation Workbook: A climate change tool for land management and conservation, created by the Northern Institute of Applied Climate Science:
https://adaptationworkbook.org/
U.S. Climate Resilience Toolkit, a website designed to help people find and use tools, information and subject matter expertise to build climate resilience. The Toolkit offers information from all across the U.S. federal government in one easy-to-use location. <a href="https://toolkit.climate.gov/tool/climate-smart-conservation-putting-adaptation-principles-practice">https://toolkit.climate.gov/tool/climate-smart-conservation-putting-adaptation-principles-practice</a>
Forest Adaptation Resources: climate change tools and approaches for land managers, 2 <sup>nd</sup> edition, 2016, published by the USDA Forest Service, Northern Research Station <a href="https://www.nrs.fs.fed.us/pubs/52760">https://www.nrs.fs.fed.us/pubs/52760</a>
Adaptation Resources for Agriculture: Responding to Climate Variability and Change in the Midwest
and Northeast. U.S. Department of Agriculture.  https://www.climatehubs.usda.gov/sites/default/files/AdaptationResourcesForAgriculture.pdf