Action Plan for the James Headwaters Conservation Focus Area



November, 2023

Table of Contents

Executive Suffilliary	
Introduction to the State Wildlife Action Plan & Conservation Focus Areas	2
Species of Greatest Conservation Need, Habitats and Stresses	2
Conservation Actions	2
Conservation Focus Areas and Action Plans	3
Climate Change and Resilience	4
Monitoring and Adaptive Management	5
Organization of this Action Plan	6
How to use this plan	7
James Headwaters Conservation Focus Area	8
Overview	8
Habitats	10
Terrestrial Habitats	10
Aquatic Habitats	12
Species of Greatest Conservation Need	14
Distinctive Stresses	15
Conservation Actions	15
Potential Partners	15
Protected Lands	16
Action Plan for the Conservation Focus Area	18
Conservation Goals	18
Priority Species	18
Forest and Woodland Habitats	21
Priority Species	21
Rare Plant Communities	22
Habitat Stresses and Conservation Actions	26
Climate Change and Habitat Resilience	27
Implementation Plan	29
Human Benefits	33
Aquatic, Floodplain and Riparian Habitats	34
Priority Species	34
Habitat Stresses and Conservation Actions	37

Climate Change and Habitat Resilience	39
Implementation Plan	40
Human Benefits	42
Agricultural and Developed Habitats	43
Priority Species	43
Habitat Stresses and Conservation Actions	45
Climate Change and Habitat Resilience	46
Implementation Plan	47
Human Benefits	49
Landscape Resilience and Connectivity	50
Implementation Plan	55
Conclusion	57
Habitat Conservation Priorities	57
Integration of Conservation Actions	57
Connecting Conservation Actions for Climate Resilience	58
Next Steps in Implementation	58
References	59
Appendix 1. SGCN in the James Headwaters CFA	61
Appendix 2. Priority SGCN, Known Stresses and Actions	64
Appendix 3. Habitats on Public Lands	70
Appendix 4. Partners and Assistance Provided	73
Appendix 5. Impaired Streams	82
Annendix 6 Resources	83

List of Tables

Table 1. Terrestrial Habitat Summary	10
Table 2. Aquatic Habitat Summary	12
Table 3. Species Summary by Taxa	14
Table 4. Priority Species in the CFA	18
Table 5. Priority Species in Forest and Woodland Habitats	21
Table 6. Rare Plant Communities in Forest and Woodland Habitats	23
Table 7. Stresses and Actions in Forest and Woodland Habitats:	26
Table 8. Climate Stresses and Resilience Actions in Forest and Woodland Habitats	29
Table 9. Implementation Plan for Forest and Woodland Habitats	29
Table 10. Priority Aquatic, Riparian and Floodplain Species	34
Table 11. Habitat Stresses and Conservation Actions for Aquatic, Floodplain and Riparian Habitat	37
Table 12. Climate Stresses and Resilience Actions in Aquatic, Floodplain and Riparian Habitat	40
Table 13. Implementation Plan for Aquatic, Floodplain and Riparian Habitats	40
Table 14. Priority Species in Agricultural and Developed Habitats	43
Table 15. Habitat Stresses and Conservation Actions in Agricultural & Developed Habitats:	45
Table 16. Climate Stresses and Resilience Actions for Agricultural and Developed Habitats	47
Table 17. Implementation Plan for Agricultural and Developed Habitats	47
Table 18. Climate Stresses and Actions for Landscape Resilience and Connectivity	55
Table 19. Implementation Plan for Landscape Resilience and Connectivity	56

List of Maps

Map 1. Conservation Focus Areas in West Virginia.	4
Map 2. Overview	9
Map 3. Terrestrial Habitats	11
Map 4. Aquatic Habitats	13
Map 5. Protected Lands and Biodiversity	17
Map 6. Forest and Woodland Habitats	24
Map 7. Intact Forest Patches and Biodiversity	25
Map 8. Riparian and Floodplain Habitats, and Biodiversity	35
Map 9. Mussel Streams, Wetlands and Biodiversity	36
Map 10. Impaired Streams and Biodiversity	38
Map 11. Developed & Agricultural Lands and Biodiversity	
Map 12. Landscape Integrity	51
Map 13. Priority Resilient and Connected Network: Regional View	
Map 14. Priority Resilient and Connected Network – Detailed View	54

List of Acronyms Used

ACEP- Agricultural Conservation Easement Program

AFF- American Forest Foundation

AMJV- Appalachian Mountain Joint Venture

ATFS- American Tree Farm System BMPs- Best Management Practices

B-Rank- Biodiversity Rank
CFA- Conservation Focus Area

CCV- Cave Conservancy of the Virginias CCVI- Climate Change Vulnerability Index

CERW- Cerulean Winged Warbler

CREP- Conservation Reserve Enhancement Program

CRP- Conservation Reserve Program

CSP- Conservation Stewardship Program

ESH- Early-Successional Habitat

EQIP- Environmental Quality Improvement Program

FSA- Farm Service Agency

FSC- Forest Stewardship Council

G Rank- Global Rank

GWWA- Golden-winged Warbler

HUC- Hydrologic Unit Code

NRCS- Natural Resources Conservation Service

NSS- National Speleological Society

NWTF- National Wild Turkey Foundation

OHCF- Outdoor Heritage Conservation Fund

RGS- Roughed Grouse Society SFI- Sustainable Forestry Initiative

SGCN- Species of Greatest Conservation Need

S Rank- State Rank

SWAP- State Wildlife Action Plan

TCF- The Conservation Fund

TNC- The Nature Conservancy

TU- Trout Unlimited

USDA- United States Department of Agriculture

USFWS- United States Fish and Wildlife Service

WMA- Wildlife Management Area

WVACS- West Virginia Association for Cave

Studies

WVASS- West Virginia Speleological Survey

WVCA- West Virginia Conservation Agency

WVCC- West Virginia Cave Conservancy

WVDA- West Virginia Department of Agriculture

WVDHHR- West Virginia Department of Health

and Human Resources

WVDNR- West Virginia Division of Natural

Resources

WVDEP- West Virginia Department of

Environmental Protection

WVDOF- West Virginia Division of Forestry

WVDOH- West Virginia Division of Highways

WVLT- West Virginia Last Trust

WVU- West Virginia University

Executive Summary

In 2015 the West Virginia Division of Natural Resources (WVDNR) completed the first revision to the State Wildlife Action Plan (SWAP) with the input of numerous stakeholders from across the state, including public agencies and land managers, researchers, local and regional conservation organizations, volunteer groups, private landowners and members of the public. The 2015 SWAP identified 21 Conservation Focus Areas (CFAs), each with a distinctive set of Species of Greatest Conservation Need (SGCN), wildlife habitats, stresses that can adversely affect those species and conservation opportunities to address those stresses. In 2018 the WVDNR and The Nature Conservancy (TNC) began convening a working group of local stakeholders including public agencies and land managers, watershed groups and other non-profit conservation organizations working in the area to develop the Action Plan for the James Headwaters CFA. The plan addresses the eight essential elements required in the SWAP. It provides an overview of the landscape and major habitat types within this CFA, including forest and woodland habitats, rock outcrop, cliffs and talus and shale barren habitats, aquatic, floodplain and riparian habitats, karst and cave habitats, and developed and agricultural habitats. It also identifies 341 plant and animal SGCN that are priorities for conservation within this CFA based on factors such as their abundance, distribution, population trends and opportunities for conservation. For each major habitat type the plan lists the priority species, stresses and voluntary actions that can be taken by private landowners, public land managers and partner organizations for the conservation of wildlife species and their habitats. Climate stresses impacting each major habitat type and potential actions to boost their resilience are also listed. An implementation plan for each major habitat type lists partners and programs available to assist with each of the actions as well as metrics for monitoring conservation success. There is also a summary of other human benefits that may be generated by the proposed conservation actions in each major habitat type. The plan also describes a regional network of resilient and connected landscapes within which wildlife species can adapt and shift to a changing climate, identifies high integrity as well as resilient and connected landscapes within the CFA and provides an implementation plan for landscape resilience and connectivity. The plan concludes with a summary of the priority habitats for conservation, describes the importance of combining conservation actions for greater impact and connecting them across the landscape for climate resilience and outlines next steps in plan implementation.

Local stakeholders can use this plan to identify priority species, the habitats and stresses within the CFA, as well as partners who can assist with planning, implementation and monitoring of conservation actions to conserve wildlife and enable climate adaptation. The information in this plan can also be used to inform conservation projects being planned by partners and provide justification for grant applications and other proposals seeking to conserve priority species and habitats. Local stakeholders can also work with relevant agencies to develop strategies to avoid, minimize and mitigate impacts to priority species, their habitats and the resilient and connected landscapes within the CFA.

Conserving wildlife species and their habitat within the CFA will rely upon the voluntary actions of local landowners, public agencies and partner organizations, with support from the WVDNR. WVDNR will convene a working group of local stakeholders on a regular basis to provide guidance, assistance and support; implement and monitor conservation actions; facilitate stakeholder collaboration; and update the plan every 10 years or sooner if needed.

Introduction to the State Wildlife Action Plan & Conservation Focus Areas

The West Virginia Division of Natural Resources (WVDNR) manages the state's wildlife resources as part of the public trust. A goal of the WVDNR is to support and promote a sense of ownership in the conservation community and the public for the unique habitats and wildlife resources in West Virginia. The 2015 WV State Wildlife Action Plan (SWAP) was therefore developed to function as a blueprint for conservation for use by other natural resource agencies, local governments, non-governmental organizations and the general public (WVDNR 2015). The SWAP is intended to have a ten-year timeframe and will be updated by 2025.

Species of Greatest Conservation Need, Habitats and Stresses

The 2015 SWAP identified 681 wildlife Species of Greatest Conservation Need (SGCN) across the state. Because plants are a fundamental element of habitat for wildlife SGCN, a list of SGCN plants was also developed, including 482 plant species.

The SWAP classified and mapped 19 terrestrial habitats across the state. These include 16 natural or seminatural habitats that are derived from NatureServe's Ecological Systems (Comer et al., 2003, Gawler 2008) and 3 anthropogenic habitats that represent map classes of the National Land Cover Database (Homer et al., 2004). In addition, the SWAP classifies and maps 18 aquatic habitat types. These are GIS-derived types based on a simplification for West Virginia of the Northeast Aquatic Habitat Classification System (Anderson et al., 2013). Stream size is considered the most influential variable on determining biological assemblages at the reach scale and is divided into four primary classes: headwaters and creeks, small rivers, medium rivers and large rivers. Stream slope, or gradient, affects aquatic communities at the reach scale due to its influence on stream bed morphology, water velocity and sediment dynamics. Three relative classes (low, moderate, high) of gradient are used to define West Virginia's streams. Water temperature in streams is a key physiological characteristic determining where different stream organisms may persist. Temperature affects seasonal migrations, growth rates, body condition and fecundity of biota. Three temperature classes (cold, cool, warm) based on continuously recorded data and modeled environmental variables were used to determine biological constraints on stream communities in the model. The characteristics, distribution, trends and threats associated with each of the terrestrial and aquatic habitats are described in the 2015 SWAP.

For those SGCN listed in the SWAP as priority species and their associated habitats, WVDNR staff developed a statewide stress assessment using the classification system of the International Union for Conservation of Nature. Terrestrial stresses were addressed at the habitat level within ecoregions. Aquatic stresses were addressed at the HUC 8 watershed level within ecoregions. The resulting analysis identified 21 major statewide stresses affecting terrestrial SGCN and habitats and 21 major stresses that affect aquatic SGCN and habitats. Stresses exerted on SGCN populations and habitats can reduce species populations either directly, by causes such as disease, or indirectly, by affecting the quality or quantity of available habitat.

Conservation Actions

The purpose of stress assessment and prioritization in the 2015 SWAP is to identify statewide conservation actions that can reduce stress on SGCN populations and their habitats. Most stresses are the result of the lawful activities of people, corporations and public agencies. Rather than seeking a regulatory approach to

restrict lawful activities, the intent of the SWAP is to promote collaboration with landowners, corporations and other partner organizations and agencies to reduce stresses on wildlife species and their habitats.

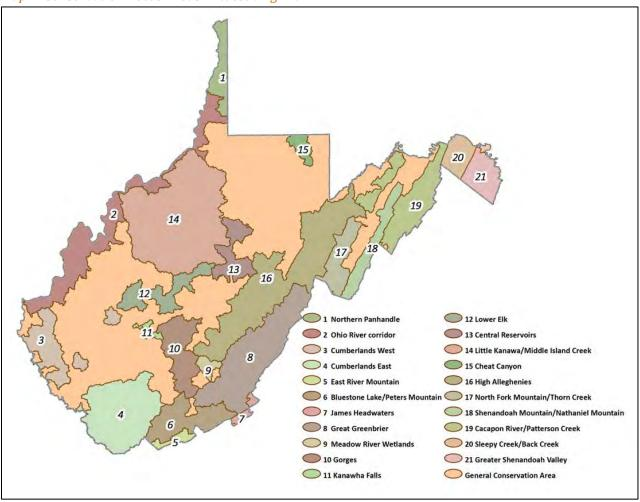
Conservation actions vary according to the species and the specific stresses; actions can take many forms. A lack of information on the status of a species or understanding of a threat may indicate a need for actions such as baseline inventory, research, or data acquisition. Direct action may involve directly protecting or restoring habitats or even restoring populations. Conservation easements are a form of habitat protection that preserves habitat in its current state or can include land management plans that benefit wildlife. It is likely that a suite of actions is required depending on the identified stress and the opportunities available. Ideally, actions are designed to address the source of the stress (AFWA 2011). Conservation actions must also address habitat integrity and ecosystem processes. This includes conserving or preserving intact and functional habitats, protecting or restoring aquatic resources and maintaining and restoring connectivity between habitats (AFWA 2012, Byers and Norris, 2011).

Conservation Focus Areas and Action Plans

The SWAP provides a broad framework for conservation across West Virginia. However, wildlife species are concentrated in different parts of the state and exposed to multiple stresses at state, regional and local scales. Conservation Focus Areas (CFAs) are specific regions in the state where SGCNs are concentrated, addressable threats are identified and where feasible opportunities exist for focused actions that will achieve success. In completing the 2015 SWAP, WVDNR defined 21 CFAs across the state based on these factors. Map 1 on the following page illustrates the CFAs in West Virginia.

In addition to conservation actions at the statewide level, the 2015 SWAP envisioned that planning at the CFA level would be necessary to fully implement successful conservation and to further define conservation actions and measurable outcomes for most SWAP-based activities. The SWAP also notes that investing conservation resources in the CFAs could increase the potential for collaboration with partners and landowners, as well as the efficiency and effectiveness of conservation on the ground. CFA Action Plans have been developed to identify priority SGCN from each taxa group in each major habitat type, key stresses in those habitats and actions that will effectively secure or protect priority species and their habitats within the CFA. The Plans also identify public lands that can provide opportunities for conservation in collaboration with public land managers. Because many SGCN and their habitats occur on private property within CFAs, conservation actions will require collaboration with private landowners, as well as partner organizations and stakeholder groups. Many local partners have relations with landowners as well as the expertise, capacity, resources and funding to plan and implement the actions listed in CFA Action Plans. CFA planning engages local partners and stakeholders at a scale where collaboration can increase resources (funding, capacity) available for conservation action. WVDNR has engaged a working group of local partners in developing each CFA Action Plan and intends to facilitate, guide and support partner efforts in planning, implementation and evaluation of conservation actions to implement the plans.

Map 1. Conservation Focus Areas in West Virginia.



Climate Change and Resilience

The 2015 SWAP lists climate change as a substantial threat to wildlife and plant populations, noting several recent studies. For example, an assessment of the relative vulnerability to climate change of 185 animal and plant species in West Virginia (Byers and Norris, 2011) identified natural and anthropogenic barriers to movement and dispersal, and physiological thermal and hydrological niches occupied by some species as risk factors correlated with vulnerability to climate change. Over half of the species assessed were determined to be vulnerable to climate change. Both this study and the SWAP identify climate change as a stressor particularly for cool and coldwater fish, mollusks, plants, terrestrial salamanders and many species associated with wetlands and high elevation ecosystems. The SWAP lists habitat shifts and alterations as statewide stresses for terrestrial SGCNs and it lists increasing frequency and severity of droughts, storms and flooding and temperature extremes as statewide stresses for aquatic SGCN and habitats. The SWAP notes that even within taxonomic and habitat groupings, species may respond differently to climate change based on their sensitivity to factors such as temperature, moisture and seasonal triggers. Because climate change acts in tandem with other stresses on wildlife and habitat, the SWAP suggests that actions to address those other stresses could decrease their vulnerability to climate change. Varying conditions among CFAs means actions to address climate impacts should be tailored to each CFA, emphasizing restoration and expansion of vulnerable habitat types in some areas, or reducing habitat fragmentation in

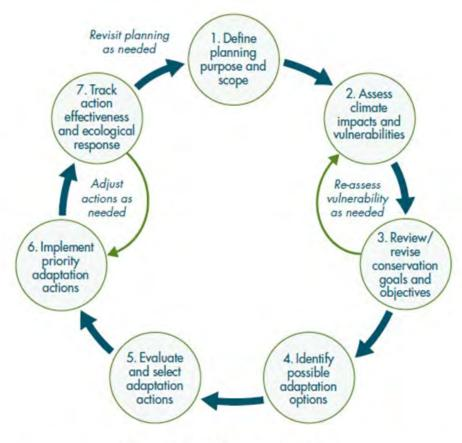
others. The SWAP suggests that efficient approaches to maintaining broad suites of species include maintaining functioning ecological systems, landscapes that are resilient to the effects of climate change and ecological connectivity within and between landscapes. Rather than a species-specific approach, the SWAP therefore seeks to address climate change broadly through additional vulnerability assessments for select species, statewide actions to reduce additional stresses on SGCNs and their habitats, and more geographically focused actions in Conservation Focus Areas (CFAs). CFAs are an appropriate scale to promote climate resilience by identifying local actions to relieve stresses on SGCN, restore or expand vulnerable habitats, and maintain ecosystems process, landscape resilience and habitat connectivity.

Monitoring and Adaptive Management

Monitoring of SGCNs and their habitat is essential to establish better baseline data about species distribution, abundance and population trends. The SWAP calls for monitoring of species and habitat trends across the state, along with more-intensive monitoring within CFAs through collaboration with local partners to gain more area-specific data and to address local threats with targeted conservation actions.

Beyond monitoring SGCNs and their habitat, successful wildlife conservation in CFAs will require monitoring the effectiveness of conservation actions and adapting those actions accordingly. The SWAP envisions monitoring the results of conservation actions at the CFA level, and that CFA-level plans should incorporate measurement and monitoring protocols integrated with conservation actions themselves. Effectiveness measures indicate progress to date and whether the expected results are being realized. Conservation actions should be designed with enough specificity that project impacts and performance can be measured but broadly enough to benefit multiple species and engage partners. Success may be measured by the amount of protected or restored habitat, by stability or increase in populations, or by the acquisition of the information required to make informed conservation decisions. Another measure of success is the amount of "buy-in" or participation by conservation partners in the public and private sectors. Conservation partners, especially those operating through grant funding or those following conservation agency protocols, may already have metrics for accomplishment/success that are used for their own reporting requirements. Furthermore, accountability and transparency to funding sources, partners and the public are essential for program success.

Adaptive management also requires monitoring of climate change impacts on species and their habitats, as well as the success of conservation actions. In common terms, climate adaptation may be thought of as preparing for, coping with, or adjusting to climatic changes and their associated impacts (Stein et al., 2014). Frameworks such as the Climate Smart Conservation Cycle illustrated below (from Stein et al., 2014) can be used to plan, implement and monitor conservation actions to enable wildlife to adapt to a changing climate. Planning conservation actions to implement this plan should consider climate impacts to species and habitats, WVDNR's ongoing vulnerability assessments and field surveys to further document population trends, distribution and abundance of priority species and the options to build the resilience of each major habitat type listed in this Action Plan. Information on site conditions and project plans provided by partners and landowners should also be considered. This will require careful coordination among WVDNR and local stakeholders.



Climate-Smart Conservation Cycle
A General Framework for Adaptation Planning and Implementation
Stein et. al. 2014

Organization of this Action Plan

This CFA Action Plan will begin by introducing the CFA, including an overview of the landscape, terrestrial and aquatic habitats, species of greatest conservation need, distinctive stresses and broad conservation actions, potential partners and lands protected by public ownership or conservation easements. The plan then reviews the conservation goals and lists priority species identified by WVDNR specialists based on factors such as their abundance, population trends and opportunities for conservation within the CFA. The plan is then divided by major habitat type, including forest and woodland habitats, rock outcrops, cliffs and talus and shale barren habitats, aquatic, floodplain and riparian habitats, karst and cave habitats, and developed and agricultural habitats. For each major habitat type the plan lists priority species, stresses effecting those species and actions to alleviate those stresses. The plan also identifies climate stresses impacting each major habitat type and lists potential actions to boost their resilience. The plan provides a roadmap for implementation and monitoring of conservation actions for each major habitat type and brief statements about other human benefits that may be generated by the proposed actions. The plan also describes a regional network of resilient and connected landscapes spanning multiple habitat types that enable wildlife species to adapt and shift to a changing climate and provides an implementation plan for landscape resilience and connectivity. The conclusion provides a summary of the priority habitats for conservation, describes the importance of integrating conservation

How to use this plan

Implementation of this Action Plan will rely upon voluntary actions by local stakeholders including landowners, public agencies and partner organizations, and collaboration between them to conserve wildlife species and their habitat. The role of WVDNR in implementing this plan is to provide local stakeholders with information, guidance, assistance and support to develop, implement and monitor conservation actions and facilitate stakeholder collaboration.

Local stakeholders can use this plan for many purposes, including the following:

- Identify priority wildlife species, rare plant communities and their habitats and the resilient and connected landscapes that can enable species to shift in response to changing conditions.
- Work with relevant agencies to develop strategies to avoid, minimize and mitigate for impacts to priority species, their habitats and the resilient and connected landscapes.
- Identify stresses on priority species in specific habitats, conservation actions that can alleviate those stresses, monitoring protocols to evaluate success, and partners who can provide assistance.
- Understand climate impacts on wildlife habitat and actions to boost habitat resilience.
- Plan and implement conservation actions to boost habitat resilience and enable wildlife to adapt to climate change.
- Design and implement monitoring protocol to evaluate the success of conservation actions.
- Inform and provide rationale for activities being proposed in grant or permit applications.
- Integrate priority species, habitat and climate resilience into other local project plans.

The information provided in this Action Plan is constantly evolving. Local stakeholders are encouraged to seek additional information and assistance from WVDNR to:

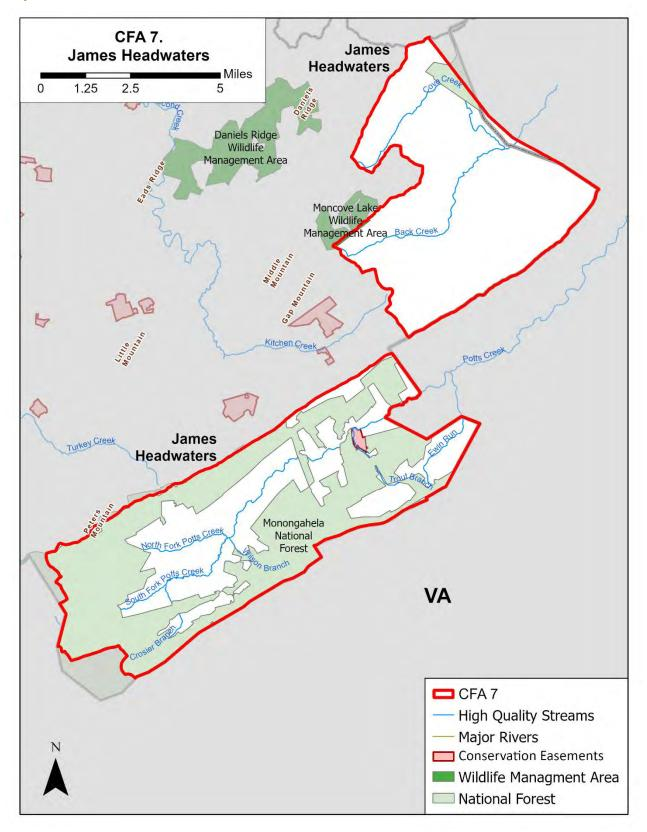
- Confirm whether specific priority wildlife species and habitats are present at specific sites
- Understand species and habitat vulnerability to climate change
- Further define or confirm stresses on wildlife species and habitats
- Tailor proposed wildlife conservation actions to alleviate stresses
- Consider adaptation options to boost habitat resilience to climate change
- Develop effective strategies to monitor and evaluate project success

James Headwaters Conservation Focus Area

Overview

The Potts Creek and Dunlap Creek watersheds in the Ridge and Valley Ecoregion are the only portion of the James River Watershed in West Virginia. The valleys are moderately wide mostly underlain with shale but with some areas of limestone. Parallel southwest to northeast-oriented shale and sandstone ridges rise above the valleys, including the steep southeastern-facing slope of Peters Mountain and the northwestern-facing slope of Potts Mountain. Elevations are generally moderate but rise to about 4,000 feet at the higher summits. The James River headwaters lie in a rain shadow and have lower precipitation than most portions of West Virginia. Livestock farms exist within the valleys of Potts Creek and Sweet Springs Creek. Most forestland is small to medium-sized, non-industrial, private holdings and some National Forest land. However, a large (5,000 acre) industrial timberland tract occurs on Back Creek. The human population in the Conservation focus Area (CFA) is relatively small and dispersed.

Map 2. Overview



Habitats

James Headwaters CFA includes a variety of terrestrial, aquatic and subterranean habitat types.

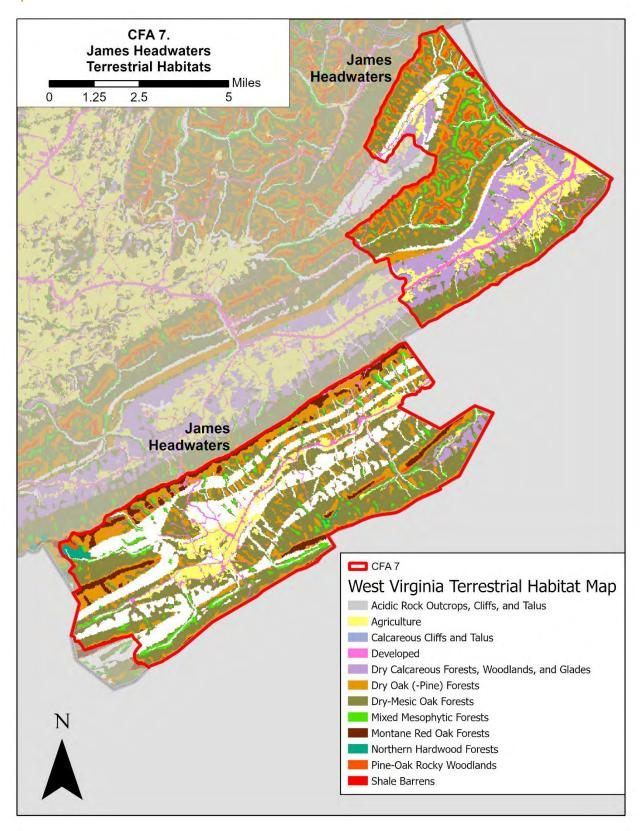
Terrestrial Habitats

Thirteen of the habitat types described in the SWAP are present in this CFA. Terrestrial habitats are described in Chapter 3 of the 2015 SWAP. Agricultural areas are concentrated in the main valleys, and Mix Mesophytic, Dry-Mesic Oak, Dry Calcareous Forests, Woodlands and Glades, and Dry Oak (-Pine) Forests span the elevational gradients from mountain tops to lower slopes and coves.

Table 1. Terrestrial Habitat Summary

Habitat Type	Acres in CFA	% of CFA Area	% of WV Total for Habitat Type
Acidic Rock Outcrops, Cliffs, and Talus	23	0.05%	0.03%
Agriculture	3,652	7.73%	0.25%
Anthropogenic Shrubland & Grassland	0	0.00%	0.00%
Calcareous Cliffs and Talus	0	0.00%	0.00%
Developed	1,685	3.57%	0.15%
Dry Calcareous Forests, Woodlands, and Glades	3,401	7.20%	4.76%
Dry Oak (-Pine) Forests	7,159	15.16%	0.29%
Dry- <mark>Mesic</mark> Oak Forests	16,668	35.29%	0.33%
Heath-Grass Barrens	0	0.00%	0.00%
High Allegheny Wetlands	0	0.00%	0.00%
Mixed Mesophytic Forests	2,010	4.26%	0.07%
Montane Red Oak Forests	1,933	4.09%	9.15%
Northern Hardwood Forests	184	0.39%	0.02%
Pine-Oak Rocky Woodlands	930	1.97%	1.22%
Red Spruce Forests	0	0.00%	0.00%
River Floodplains	44	0.09%	0.04%
Shale Barrens	54	0.11%	3.01%
Sinkhole and Depression Ponds	0	0.00%	0.00%
Small Stream Riparian Habitats	2,230	4.72%	0.45%
Unresolved	7,259	15.37%	6.22%
Totals	47,232	100.00%	

Map 3. Terrestrial Habitats



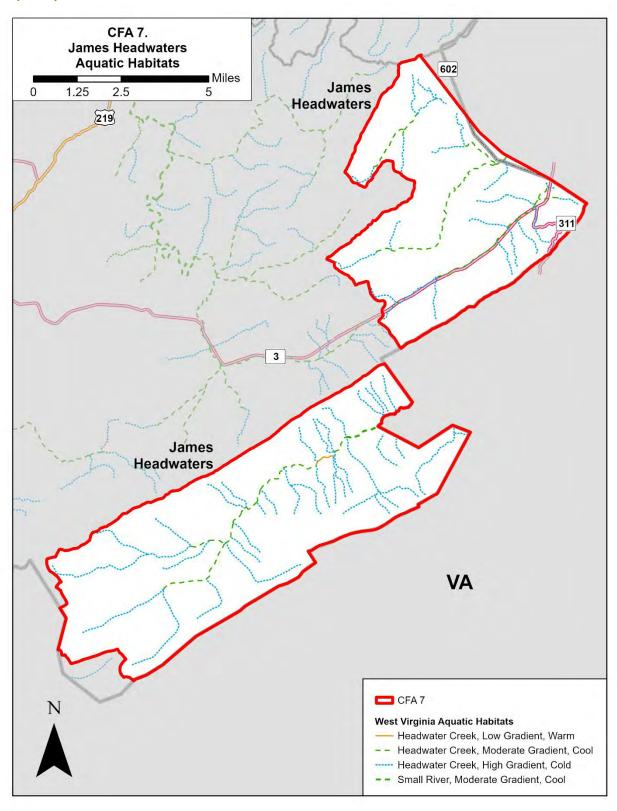
Aquatic Habitats

Four of the aquatic habitat types described in the SWAP are present within the James Headwaters CFA. Over 95% of the streams in the CFA are headwaters creeks. In the northern section of the CFA Back Creek transitions from a cold, high gradient, headwater stream to a cool, moderate gradient, headwater creek. In the southern section, Potts Creek begins as cold, high gradient, headwater creeks and transitions to a cool, moderate gradient, small river.

Table 2. Aquatic Habitat Summary

Habitat Type	Acres in CFA	% of CFA Area	% of WV Total for Habitat Type
Headwater Creek,Low Gradient, Warm	1	0.61%	0.13%
Headwater Creek, Moderate Gradient, Cool	26	21.96%	1.17%
Headwater Creek, High Gradient, Cold	88	75.34%	3.00%
Small River, Moderate Gradient, Cool	2	2.08%	0.52%
Totals	117	100.00%	

Map 4. Aquatic Habitats



Species of Greatest Conservation Need

Table 3 lists the number of SGCN in each taxa listed in the SWAP for the James Headwaters CFA.

Table 3. Species Summary by Taxa

Таха	# SGCN
Amphibians	8
Birds	11
Butterflies and Moths	5
Fish	5
Mussels	3
Plants	19
Reptiles	2
Snails	1
Totals	54

The James River Watershed supports aquatic life not found elsewhere in West Virginia. The South Fork of Potts Creek is the only known location in West Virginia for the federally endangered James Spiny mussel. In addition, the only West Virginia populations of the James River endemics:

- Longfin Darter
- Stripe back Darter

Several upland Central Appalachian endemics occur here including:

- Shale barren plants on Slaty Mountain and the headwaters of Cove Creek
- Bentley's Coralroot (a globally rare orchid found only in the Virginias)

Some of the largest forest blocks remaining in southeastern West Virginia are found in this CFA, primarily on public land. Peters Mountain is an important bird migration corridor.

This Action Plan will list the priority SGCN in each major habitat type in the CFA.

Distinctive Stresses

The 2015 SWAP identifies several general stresses affecting SGCN and habitat in this CFA:

- Aquatic and riparian habitats are directly impacted by,
 - Livestock grazing along and within the Potts Creek Watershed increase sediment loads, directly crushing mussels, and increasing nutrient loads.
- Upland terrestrial habitats are threatened by,
 - Wind energy development on ridgetops which could impact migrating bats and birds.

In addition to this list of general stresses, this Action Plan will list more specific local stresses affecting priority SGCN in each major habitat type.

Conservation Actions

To address these stresses, the 2015 SWAP recommended these main types of actions in the CFA, listed below.

- Riparian Restoration Promote riparian restoration activities including streamside fencing, riparian buffer establishment, and farming best management practices (BMPs).
- Land Protection Public land provides an outstanding opportunity for maintaining large, intact forest blocks and protecting many other special habitats. Work with local farmland protection board to develop conservation easements on intact forested tracts, important riparian habitat, and ridgetop habitats.
- Climate Smart Conservation Implement a comprehensive plan to enhance climate change resiliency through reducing other stressors (such as invasive species), identifying, maintaining and creating key habitat cores and corridors, and protecting areas of high landscape complexity and integrity.

This Action Plan will also list more specific conservation actions to address the stresses affecting priority SGCN in each major habitat type.

Potential Partners

The 2015 SWAP lists many potential partners for landowners and others interested in wildlife conservation in the CFA, including:

- WV Department of Environmental Protection
- US Fish and Wildlife Service, US Forest Service
- US Natural Resource Conservation Service
- Monroe County Farmland Protection Program

With an established "constituency", conservation partners can provide direct outreach to landowners and key stakeholders interested in wildlife conservation. The WVDNR will engage with these and other partners in regular face-to-face meetings and planning workshops during CFA planning, planning and implementation of conservation actions, and monitoring effectiveness. In many cases partners may assume a lead role in implementing the conservation actions. Appendix 4 lists the types of programming and assistance each partner provides to landowners. Specific partners are also listed along with conservation actions supported through their programs in the implementation plan for each habitat type.

Protected Lands

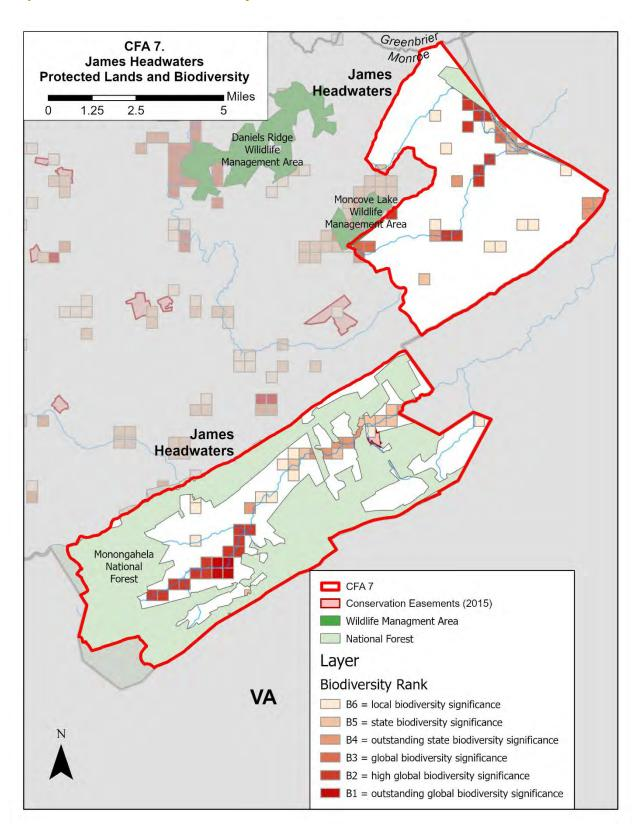
Public lands that may provide significant opportunities for wildlife conservation include:

- George Washington and Jefferson National Forests,
- Andrew Rowan Wildlife Management Area.

These public lands provide important wildlife habitat and are managed for conservation or other compatible goals. Appendix 3 lists habitat types occurring in each of the public lands within this CFA. WVDNR will work with public land managers to identify opportunities to plan and implement conservation actions that address stresses in these habitats and support priority SGCN. On state lands, this can include protection of important ecosystems, habitats, SGCN populations or plant communities through designation as State Natural Areas. City and county-owned public lands may also be managed to benefit wildlife and habitat.

Map 5 shows the location of the protected lands in the CFA, based on data provided in 2015 by The Conservation Fund (TCF), USGS Gap Analysis Program (GAP), The Nature Conservancy (TNC) and the National Conservation Easement Database (NCED). This includes the public lands listed above, plus a conservation easement along Trout Branch. It also shows known occurrences of SGCNs and rare plant communities over a 500'meter grid and the biodiversity rank (including global, state, or local significance) of those occurrences, as generated by WVDNR in 2017. This map illustrates that some SGCN and rare plant communities occur on protected lands and there may be opportunities for WVDNR to protect them there. Many SGCN and rare plant communities also occur on private land outside of protected lands, especially along Potts Creek, Cove Creek and Back Creek. This indicates how important it is for WVDNR and other partners to work with landowners to restore and protect biodiversity on private lands. Appendix 4 lists partners and programs that provide assistance to private landowners in wildlife conservation.

Map 5. Protected Lands and Biodiversity



Action Plan for the Conservation Focus Area

Conservation Goals

This CFA Action Plan is an extension of the State Wildlife Action Plan. While it is driven by local issues, the overarching goals remain the same. These include:

- 1. Halt the decline of at-risk species and thus avoid the need for federal listing as threatened or endangered
- 2. Assist with the recovery of federally listed species
- 3. Keep the common species common
- 4. Conserve the full array of habitat types and biological diversity in the state

The WVDNR will collaborate with agency partners, non-governmental organizations and the public to address threats to Species of Greatest Conservation Need, key habitats and unique communities.

Priority Species

Effectiveness and efficiency are paramount in targeting actions in CFAs and specifically addressing every SGCN present in the CFA is not feasible. From the list of SGCNs documented in the CFA as provided in the SWAP, WVDNR biologists selected priority species for conservation action that represent the best opportunity for successful conservation based on:

- Their conservation status and known trends globally, across the state and in the CFA
- The degree of dependence of each species on habitats within the CFA
- The degree to which conservation activities to protect targeted species will also benefit a suite of other species occupying the same habitat or niche
- Conservation opportunities and likelihood of conservation success in the CFA

Table 4 lists SGCNs that were selected as priorities within the CFA based on the above criteria.

Additional field surveying and information is needed to document and monitor the distribution, abundance and population trends of these priority species in the habitats where they occur, and to assess their vulnerability to climate change. This work is ongoing.

Table 4. Priority Species in the CFA

Таха	Scientific Name	Common Name	S Rank	G Rank
Amphibians	Desmognathus kanawha	Black-bellied Salamander	S3	G5
Birds	Antrostomus vociferus	Eastern Whip-poor-will	S3B	G5
Birds	Falco sparverius	American Kestrel	S3B	G5
Birds	Helmitheros vermivorum	Worm-eating Warbler	S3B	G5
Birds	Hylocichla mustelina	Wood Thrush	S3B	G5
Birds	Parkesia motacilla	Louisiana Waterthrush	S3B	G5

Таха	Scientific Name	Common Name	S Rank	G Rank
Birds	Setophaga discolor	Prairie Warbler	S3B	G5
Birds	Spizella pusilla	Field Sparrow	S3B	G5
Birds	Sturnella magna	Eastern Meadowlark	S3B, S2N	G5
Birds	Vermivora chrysoptera	Golden-winged Warbler	S1B	G4
Butterflies and Moths	Argynnis diana	Diana Fritillary	S2	G3G4
Butterflies and Moths	Erora laeta	Early Hairstreak	S2	GU
Fish	Etheostoma longimanum	Longfin Darter	S1	G4
Fish	Lythrurus ardens	Rosefin Shiner	S1	G5
Fish	Percina notogramma	Stripeback Darter	S1	G4
Fish	Salvelinus fontinalis	Brook Trout	S5	G5
Fish	Thoburnia rhothoeca	Torrent Sucker	S3	G4
Mussels	Pleurobema collina	James Spinymussel	S1	G1
Plants	Allium oxyphilum	Nodding Wild Onion	S2	G2Q
Plants	Asplenium septentrionale	Forked Spleenwort	S2	G4G5
Plants	Calystegia spithamaea ssp. purshiana	Shale Bindweed	S3	G4G5T4
Plants	Clematis albicoma	White-hair Leatherflower	S3	G4
Plants	Corallorhiza bentleyi	Bentley's Coralroot	S1	G1G2
Plants	Eriogonum allenii	Shalebarren Wild Buckwheat	S2	G4
Plants	Helianthus laevigatus	Smooth Sunflower	S2	G4
Plants	Heuchera americana var. hispida	Rough Alumroot, Rough Heuchera	S2	G5T3?
Plants	Oenothera argillicola	Shalebarren Evening- primrose	S3	G3G4
Plants	Packera antennariifolia	Shalebarren Ragwort	S3	G4
Plants	Panicum flexile	Wiry Panicgrass	S1	G5
Plants	Prunus alleghaniensis var. alleghaniensis	Allegheny Plum	S3	G4T4
Plants	Scutellaria saxatilis	Rock Skullcap	S2	G3
Plants	Taenidia montana	Mountain-pimpernel	S3	G3

Таха	Scientific Name	Common Name	S Rank	G Rank
Plants	Trifolium virginicum	Kate's Mountain Clover	S3	G3
Plants	Woodsia appalachiana	Allegheny Cliff Fern	S2	G4
Plants	Woodsia ilvensis	Rusty Cliff Fern	S2	G5
Snails	Mesodon normalis	Grand Globe	S1	G5

S Rank (State Rank) and G Rank (Global Rank) Conservation Status: 1= Critically Imperiled, 2 = Imperiled, 3 = Vulnerable, 4 = Apparently Secure, 5 = Secure, NR = Not Ranked, T = Subspecies or Varieties, B = Breeding, N = Non-breeding, S#S# or G#G# indicates range of uncertainty of conservation status.

Forest and Woodland Habitats

Maps 6 and 7 display forest habitat types and intact forest patches (based on the Appalachian and Mid-Atlantic Forest Patch Dataset compiled by The Nature Conservancy in 2011) with biodiversity within the CFA. Most of the Dry Calcareous Forests, Woodlands and Glades are concentrated along the X valley in the northern section of the CFA. There is a small amount of Northern Hardwood Forests in higher elevations on the northwest corner of the CFA. Mixed Mesophytic Forests can be found in valley bottoms and coves, often transitioning to Dry-Mesic Oak Forests on slopes and Dry Oak (-Pine) Forests, Pine-Oak Rocky Woodlands and Montane Red Oak Forests on ridgetops. The diversity of forest habitats across elevational gradients provides great opportunities for their conservation within larger forest patches and requires careful management tied to specific site conditions and forest stand characteristics. Intact forest patches provide core habitat for a significant proportion of SGCN and rare communities, as well as a matrix of forest habitat types and large corridors within which forest species may shift and adapt to climate change. Most of the CFA is covered by forest patches ranging from 5,000 to 25,000 acres in size, with more fragmented forests along some of the northwestern edges of the CFA. A significant portion of the biodiversity occurrences appear concentrated within more fragmented forests, where they may more vulnerable to habitat degradation and disturbance.

Map 7 also illustrates the location of Shale Barrens in the northern section of the CFA, associated with two rare plant communities and several priority plant species. There are also isolated areas of Acid Rock Outcrops, Cliffs and Talus in several areas of the CFA. Those outside of larger forest blocks may be stressed by habitat disturbance and degradation.

Priority Species

The table below lists priority species in the CFA associated with forest and woodland habitats.

Table 5. Priority Species in Forest and Woodland Habitats.

Таха	Scientific Name	Common Name
Birds	Antrostomus vociferus	Eastern Whip-poor-will
Birds	Helmitheros vermivorum	Worm-eating Warbler
Birds	Hylocichla mustelina	Wood Thrush
Birds	Setophaga discolor	Prairie Warbler
Birds	Vermivora chrysoptera	Golden-winged Warbler
Butterflies and Moths	Argynnis diana	Diana Fritillary
Butterflies and Moths	Erora laeta	Early Hairstreak
Plants	Allium oxyphilum	Nodding Wild Onion
Plants	Asplenium septentrionale	Forked Spleenwort
Plants	Calystegia spithamaea ssp. purshiana	Shale Bindweed

Таха	Scientific Name	Common Name
Plants	Clematis albicoma	White-hair Leatherflower
Plants	Corallorhiza bentleyi	Bentley's Coralroot
Plants	Eriogonum allenii	Shalebarren Wild Buckwheat
Plants	Helianthus laevigatus	Smooth Sunflower
Plants	Heuchera americana var. hispida	Rough Alumroot, Rough Heuchera
Plants	Oenothera argillicola	Shalebarren Evening- primrose
Plants	Packera antennariifolia	Shalebarren Ragwort
Plants	Prunus alleghaniensis var. alleghaniensis	Allegheny Plum
Plants	Scutellaria saxatilis	Rock Skullcap
Plants	Taenidia montana	Mountain-pimpernel
Plants	Trifolium virginicum	Kate's Mountain Clover
Plants	Woodsia appalachiana	Allegheny Cliff Fern
Plants	Woodsia ilvensis	Rusty Cliff Fern
Snails	Mesodon normalis	Grand Globe

Large, intact forest blocks support many forest interior breeding birds, including Wood Thrush and Worm-eating Warbler. Early-successional forest habitats support species such as Golden-winged Warbler and Prairie Warbler. Eastern Whip-poor-will can be found in forests with open understories or around agricultural areas. The Early Hairstreak depends on abundant, fruiting stands of American beech, and Diana Fritillary rely on nectar resources in moist forest edges and openings. Additional surveying is needed to document the abundance and distribution of the Grand Globe snail, along with more detailed taxonomic and genetic evaluation. Several priority plant species associated with shale barrens also require additional surveying to determine distribution and abundance.

Rare Plant Communities

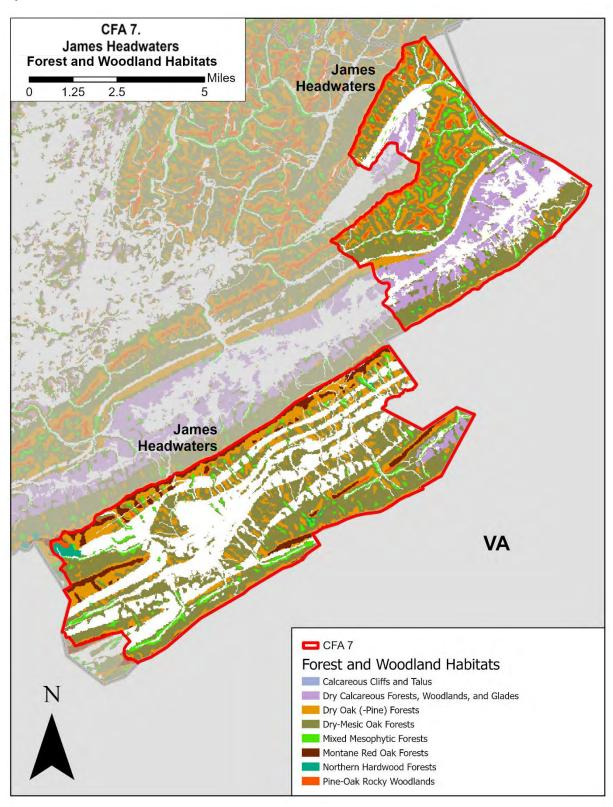
The following rare plant communities are found in Forest and Woodland habitats in this CFA. Half of the state's Southern Appalachian High Elevation Red Oak/Heath Forest are in this CFA, along with smaller portions of its Xeric Sparse Herbs Shale Barren and Classic Central Appalachian Shale Barren communities.

Table 6. Rare Plant Communities in Forest and Woodland Habitats.

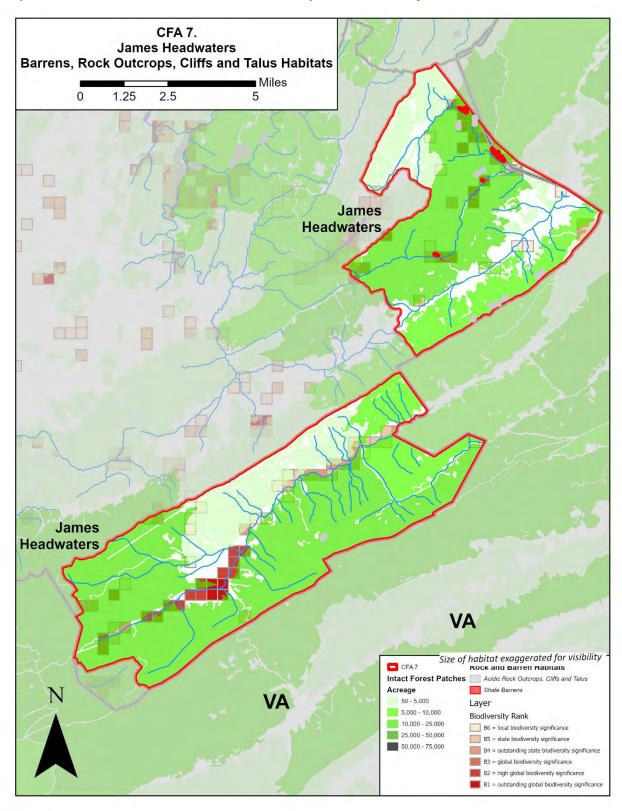
Common Name	Relative Abundance	G Rank	S Rank
Southern Appalachian High Elevation Red Oak / Heath Forest	0.5	G4	S1
Xeric Sparse Herbs Shale Barren	0.14	G3	S3
Classic Central Appalachian Shale Barren	.085	G3G4	S3

S Rank (State Rank) and G Rank (Global Rank) Conservation Status: 1= Critically Imperiled, 2 = Imperiled, 3 = Vulnerable, 4 = Apparently Secure, 5 = Secure, NR = Not Ranked, T = Subspecies or Varieties, B = Breeding, N = Non-breeding, S#S# or G#G# indicates range of uncertainty of conservation status.

Map 6. Forest and Woodland Habitats



Map 7. Intact Forest Patches, Barrens, Rock Outcrops and Biodiversity



Habitat Stresses and Conservation Actions

Table 7 lists stresses impacting species in forest and woodland habitats, and conservation actions landowners and partners can take to address those stresses. Maintaining a diverse population of forest birds requires dynamic forest landscapes with mosaics of age classes, structural and spatial complexity. Efforts to manage and restore both early-successional and late-successional, interior forest habitats are needed for many SGCN. Birds, butterflies and moths that depend on interior forest are threatened where there is an overabundance of deer browsing in the understory, forest fragmentation and related brood parasitism and nest predation. Other bird species are stressed by forest maturation and the loss of early-successional habitat. Eastern Whip-poor-will are stressed by road collision mortality. Outside of West Virginia, species including Golden-winged Warbler are stressed by habitat loss in their wintering grounds.

Table 7. Stresses and Actions in Forest and Woodland Habitats:

Habitat Stress	Conservation Action
Forest fragmentation resulting in loss of forest	Maintain and protect contiguous forest cover,
cover, structural complexity and habitat diversity	structural complexity and habitat diversity
Forest fragmentation resulting in poor water quality and disturbance of caves, springs,	Maintain and protect forest cover and hydrology, especially around caves, springs, calcareous rock
streams, ponds and other rare habitats	and other rare habitat features
Early-successional habitat: poor forest structure, forest maturation, fire suppression	Use forest management and prescribed fire to promote early-successional habitat across 15-20% of forested landscapes and structural complexity, including gaps with healthy native grasses, forbs, vegetative cover and snags
Mature forest: deforestation, fragmentation, poor forest structure	Protect mature forest and promote structural complexity: old growth, small openings with well-developed understories, snags and decaying logs
Shale Barrens, Open Woodlands and Glades: habitat disturbance, loss of fire	Protect habitat from disturbance; prescribed fire to maintain open habitat
Shale Barrens: Spraying for gypsy moth (kills	Avoid spraying for gypsy moths in Shale Barrens
Lepidopterans that serve as pollinators)	or develop alternative treatments
Invasive plants due to forest fragmentation, climate change	Maintain forest cover and control invasive plants, especially around larval host and nectar plants for priority butterfly and moth species and rare plant communities

Habitat Stress	Conservation Action
Lack of open understory (for Whip-poor-will)	Use forest management and prescribed fire to promote open understories
Deer browse impacting forest structure and priority plant species, as well as reducing nectar plants for butterflies and moths	Manage local deer populations where abundant
Decline of healthy abundant, fruiting stands of American beech due to beech canker fungus	Avoid disturbance of mature beech stands Outreach to landowners about new protocols to improve the health of impacted or vulnerable beech stands

Climate Change and Habitat Resilience

The Central Appalachian Forest Ecosystem Vulnerability Assessment (Butler et al., 2015) describes many potential impacts of climate change on forests in the region. Likely impacts include increased temperatures (especially during the summer and fall), a decrease in winter snowpack, longer growing seasons, increased precipitation during spring and even greater decreases in precipitation during summer and fall, more frequent heavy precipitation events and increasing frequency and severity of storms. These impacts will likely lead to changing soil moisture patterns, increased risk of wildfire, increased damage from pests and pathogens, and increased extent and abundance of invasive plants. Habitat for northern species is likely to decline. Tree seedlings will likely be more vulnerable to climate change impacts than mature trees. Forest ecosystems lacking a diversity of species, age classes and genotypes may be more susceptible to climate change than those with greater diversity. Forest species in fragmented landscapes will have less opportunity to migrate across the landscape in response to changing conditions. Ecological communities tied to specific hydrological conditions or geologic features may also be unable to migrate. Urban areas and impervious cover can exacerbate the effects of increasing temperatures and heavier precipitation. However, ecosystems within areas of high landscape complexity, including a diversity of topography and microhabitats, may be more able to persist and adapt in response to climate change.

The 2015 assessment also described likely impacts to specific forest types. Dry-Mesic Oak Forests support a large number of tree species over a diversity of terrain and many of the tree species are tolerant of drought and fire, providing some resilience to climate change. However, drought may increase susceptibility to forest pests and pathogens, and drought as well as disturbances from stronger storms may enable the spread of nonnative invasive plants. Intense fires or droughts, combined with other stressors, could increase mortality of some species.

Dry Oak (-Pine) Forests and Pine-Oak Rocky Woodlands are adapted to heat, drought and fire, and may benefit from climate change. However, droughts may increase susceptibility to forest pests and

pathogens, and enable nonnative invasive plants to outcompete native herbs and shrubs, providing additional fuel for fires and increasing fire intensity. Forest pests, pathogens and invasive plants need to be carefully managed to build resilience to climate change.

Dry Calcareous Forests, Woodlands and Glades are adapted to heat, drought and wildfire, but may be impacted by increased fire intensity, correlated with increases in invasive plant species. Management of invasive plants will be critical for the long-term resilience of the ecosystem. Dependence on unique soils may impede the ecosystem's ability to shift across the landscape.

The small areas of northern hardwood forests may be particularly impacted by climate change. Increased heat and moisture stress in summer and fall may interact with acid deposition as well as increases in insect pests and pathogens, storm disturbance and wildfires to stress these forests, reducing species diversity and coverage. Cool, moist sites within areas of complex topography may provide some refuge and buffer the effects of climate change.

Ecosystems that are limited by geological features, such as shale barrens, acid rock outcrops, cliff and talus habitats may be restricted from shifting across the landscape in response to climate change. These habitat types are dependent on underlying geology, so their ability to shift across the landscape in response to climate change is very limited. While they are usually adapted to extreme conditions, they may be vulnerable to increased disturbance from drought, fire and storms and from invasion by nonnative invasive plants. Maintaining intact forest ecosystems around these rare habitats and controlling invasive species may help maintain resilience to a changing climate.

Some changes in forest composition and structure are likely to occur over time as these different forest types adapt and adjust in response to changes in climate. Conservation actions to reduce existing stresses on forests will aid in building their resilience. Protecting large forest blocks in areas with complex topography and maintaining natural cover linkages between them, may further enable their adaptation and shifting distribution across the landscape.

Table 8 provides a summary of climate stresses on forest habitats and actions which could boost their resilience (Swanston et al., 2016). While climate stresses are listed separately, forest and woodland habitats are often impacted by multiple climate stresses occurring simultaneously and actions to boost habitat resilience are intended to address multiple climate stresses. Many of these actions resemble previously listed conservation actions to reduce stress on priority species, meaning that they could have positive outcomes for priority species as well as habitat resilience. WVDNR, land managers, landowners and partners can select the actions best suited to their specific site conditions, management goals and objectives, from the list below or other sources.

Table 8. Climate Stresses and Resilience Actions in Forest and Woodland Habitats

Climate Stresses	Habitat Resilience Actions
 Increased spring and summer temperatures Increased risk of drought and wildfire Increased frequency and severity of storms Increased competition from nonnative invasive species, pests and pathogens 	 Restore or maintain fire in fire-adapted ecosystems Manage deer populations to promote regeneration Promptly revegetate sites after disturbance, prevent the introduction and establishment of invasive plants and remove existing invasive plants Promote diversity of native species and age classes through planting and silviculture Protect habitat refugia for rare plant communities and forest types dependent on unique soils or geologic features, such as calcareous forests, woodlands and glades, rock outcrops, cliffs and talus Protect forest reserves in areas of high biological diversity or priority species Reduce forest fragmentation Maintain or restore large patches and corridors of forest habitat Restore native forest vegetation on degraded lands within and adjacent to forested areas

Implementation Plan

WVDNR will work with interested partners and landowners to plan, implement and measure the effectiveness of conservation actions to benefit priority species in forest and woodland habitats.

Table 9. Implementation Plan for Forest and Woodland Habitats

Action	Partners	Effectiveness Measures
Forest Planning and Management Land Use Plans Forest Management Plans Forest Carbon Programs Cost-Share Programs Sustainable Forestry Certification Programs USDA NRCS Climate Smart Forestry Activities	 AFF AFTS, FSC, SFI Consulting Foresters Forest Carbon Programs Planning Commissions Public Land Managers USDA NRCS WVDOF 	 Acres of habitat protected for priority species Abundance and diversity of priority species and habitats

Action	Partners	Effectiveness Measures
Manage forests at landscape scale for diversity of native species and age classes, structural and spatial complexity appropriate for the forest type	 AMJV Consulting Foresters Forest Certification Programs: AFTS, FSC, SFI NWTF and RGS Public Land Managers USDA NRCS WVDOF WVU Extension 	 Acres of habitat restored for priority species Before and after comparison: abundance and diversity of priority species
Forest Habitat, Reserve and Corridor Protection: Conservation Easements Land Acquisition Natural Area designation	 County Farmland Protection Boards OHCF, TCF, TNC, WVLT WVDNR WVDOF Forest Legacy 	 Acres of habitat protected Abundance and diversity of priority species and habitats
Restore native forest vegetation on adjacent degraded lands through planting and silviculture	 Consulting Foresters Public Land Managers USDA NRCS WVDOF WVU Extension 	 Acres of habitat restored Before and after comparison: abundance, diversity and distribution of priority species
Monitor and control invasive plants, promptly revegetate disturbed sites	Public Land ManagersUSDA NRCSWVCA and ECDWVDOF	 Acres of habitat protected or restored Before and after comparison: abundance and diversity of priority species
Manage deer population where abundant	 Private landowners Public Land Managers WVDNR (hunting licenses) 	 Change in deer population or forest structure Acres of habitat restored Before and after comparison: abundance and diversity of priority species
Controlled burning by public agencies to maintain shale barrens, open woodlands and fire adapted ecosystems	Public Land Managers	 Acres of habitat restored Before and after comparison: abundance, diversity and distribution of priority species

Action	Partners	Effectiveness Measures
Create or maintain early- successional habitat (ESH) to benefit wildlife species through forest management on appropriate sites. GWWA guidelines for large forest patches with > 70% forest cover: • Maintain ESH on 15-20% of forest at any one time, as part of shifting mosaic • ESH should include irregular, interspersed clumps of shrubs and/or saplings, grasses and forbs, and widely spaced overstory trees (10-30% canopy cover or 20-40 ft2 residual basal area)	 Consulting Foresters NWTF and RGS Public Land Managers USDA NRCS WVDOF WVU Extension 	 Acres of habitat restored Before and after comparison: abundance and diversity of priority species
Forest management to promote open forest understories or canopy gaps	 Consulting Foresters Public Land Managers USDA NRCS WVDOF WVU Extension 	 Acres of habitat restored Before and after comparison: abundance, diversity and distribution of priority species

Action	Partners	Effectiveness Measures
Improve or maintain interior forest habitat to benefit wildlife species through forest management activities on appropriate sites CERW guidelines for large forest patches with > 70% forest cover: Provide heterogenous stand structure and species diversity with 40-90 ft2 residual basal area of well-spaced, large diameter trees (favor white oak, hickory, sugar maple) with canopy gaps and well-developed understory vegetation. Mesic northand east-facing slopes optimal.	 Consulting Foresters Public Land Managers USDA NRCS WVDOF WVU Extension 	 Acres of habitat restored Before and after comparison: abundance and diversity of priority species
Avoid spraying for gypsy moths in Shale Barrens or develop alternative treatments	Public Land ManagerWVDOAWVDOF, Extension	 Acres of habitat avoided Before and after comparison: abundance, diversity and distribution of priority species
Avoid disturbance of mature beech stands Outreach to landowners about new protocols to improve the health of impacted or vulnerable American beech stands	•	 Acres of habitat avoided # landowners reached Acres of habitat managed to improve the health of beech tree stands
Install signage to prevent vehicle collisions with Eastern Whip-poor-will at priority road crossings	WVDNRWVDOH	 # signs installed Before and after comparison: abundance and distribution of priority species

Action	Partners	Effectiveness Measures
Conduct surveys and taxonomic/genetic assessment of Grand Globe snail	UniversitiesWVDNR	Taxonomy, distribution and habitat documented
Public & Landowner Outreach and Demonstration	 Mountain RC &D WVU Extension WVDNR, WVDOF WVDEP, WVCA and Conservation Districts WVDNR USDA NRCS Public Land Managers 	 # Landowners engaged # Landowners implementing actions

Human Benefits

Actions to restore and protect forest and woodland habitat may provide human health and economic benefits for local residents and communities. These benefits include protection of water ways, water quality and drinking water sources, reduced flood damages, long-term timber production, forest carbon sequestration opportunities and hunting, wildlife viewing, tourism and recreational opportunities.

Aquatic, Floodplain and Riparian Habitats

A diversity of aquatic habitats in the CFA range from high-gradient, cold headwater creeks to Potts Creek, which is a cool, medium-gradient, small river as it exits the CFA. These streams and river habitats are tightly connected with their adjacent floodplains, wetlands and riparian habitats. Many plant and animal species rely on aquatic habitats such as streams, rivers and wetlands, as well as their adjacent terrestrial habitats, especially riparian areas and forests. The loss of natural floodplain habitats and riparian corridors often impacts water quality and adjacent aquatic habitat. Improving wildlife habitat in streams and rivers often requires conservation actions to improve adjacent floodplain and riparian habitats. Therefore aquatic, floodplain, wetland and riparian habitats will be addressed together.

Priority Species

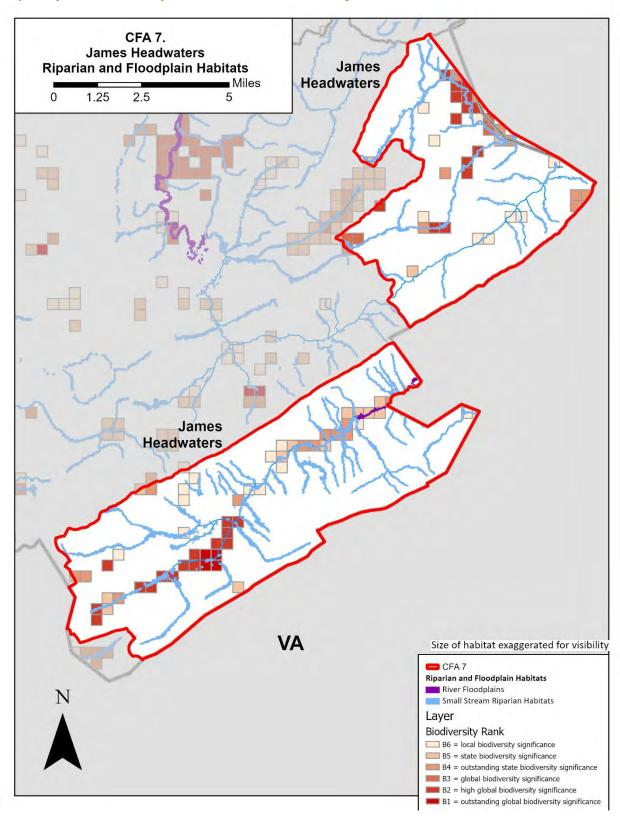
Table 10 lists priority species in the CFA that occur aquatic, riparian and floodplain and wetland habitats.

Table 10. Priority Aquatic, Riparian and Floodplain Species

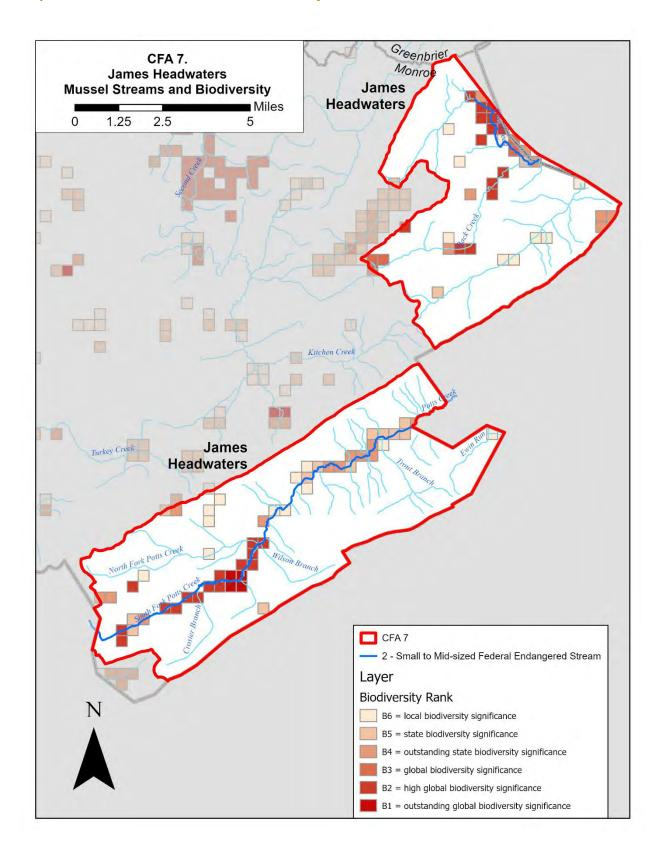
Таха	Scientific Name	Common Name
Amphibians	Desmognathus kanawha	Black-bellied Salamander
Birds	Parkesia motacilla	Louisiana Waterthrush
Butterflies and Moths	Argynnis diana	Diana Fritillary
Fish	Etheostoma longimanum	Longfin Darter
Fish	Lythrurus ardens	Rosefin Shiner
Fish	Percina notogramma	Stripeback Darter
Fish	Salvelinus fontinalis	Brook Trout
Fish	Thoburnia rhothoeca	Torrent Sucker
Mussels	Pleurobema collina	James Spinymussel
Plants	Panicum flexile	Wiry Panicgrass
Plants	Scutellaria saxatilis	Rock Skullcap

Map 8 illustrates riparian and floodplain habitats along with biodiversity. These areas provide core habitat and movement corridors for many of the priority species and rare plant communities listed above and are priority habitats. The Biodiversity Rank occurrences indicate that most SGCN in this CFA occupy stream, floodplain and riparian habitats, especially along Potts Creek, Cove Creek and Back Creek. There is some river floodplain habitat along the lower section of Potts Creek, and small stream riparian habitats along the rest of the streams in this CFA. Additional surveying is required to further document the distribution and abundance of priority plant species. Map 9 illustrates biodiversity occurrences along with small to medium sized federally endangered mussel streams (mapped by WVDNR in 2018), which include Potts Creek, the South Fork of Pots Creek and Cove Creek. These mussel streams also coincide with the majority of SGCN occurrences in this CFA.

Map 8. Riparian and Floodplain Habitats, and Biodiversity



Map 9. Mussel Streams, Wetlands and Biodiversity



Habitat Stresses and Conservation Actions

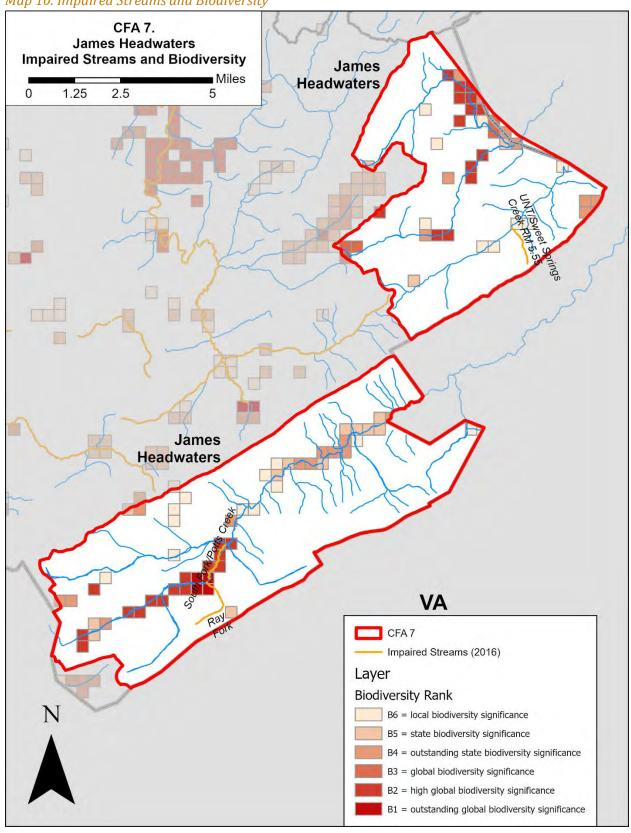
Protecting and restoring streamside riparian buffers is an important conservation action that improves water quality as well as both in-stream and riparian habitat for several priority and many SGCN including amphibians, birds, fish, mussels, dragonflies and damselflies and plant species. Riparian habitat restoration is particularly important to maintain stream shading and cool water temperatures for Brook Trout. Direct stresses to priority species include disease along with collection for fishing bait for Black-Bellied Salamander.

Map 10 shows stream impairments, along with biodiversity. The lower South Fork of Potts Creek is impaired by fecal/bacteria, its Ray Fork tributary is biologically impaired, and Sweet Springs Creek, a tributary of Kitchen Creek in the northern half of the CFA, is impaired by fecal/bacteria (WVDEP, 2016). Many of these impaired streams nonetheless support concentrations of biodiversity and provide habitat for priority species. Improving water quality in these impaired streams is an important conservation action, especially where priority SGCN are present. Appendix 5 provides a list of impaired streams.

Table 11. Habitat Stresses and Conservation Actions for Aquatic, Floodplain and Riparian Habitat

Habitat Stress	Conservation Action
Lack of protected stream, floodplain and riparian habitat	Habitat protection through land use planning, conservation easements and other programs and activities
Water quality degradation (organic and chemical pollutants, sedimentation, run-off, dredging)	Identify and treat sources of pollution: improved sewage treatment, storm water management, agricultural nutrient load reductions, sediment load reductions
Riparian habitat disturbance, deforestation, road crossings, loss of nectar resources from mowing and deer browse, increased runoff and stream temperatures, climate change	Plant, fence, maintain forested riparian corridors with nectar resources Minimize disturbance

Map 10. Impaired Streams and Biodiversity



Climate Change and Habitat Resilience

As noted in the Central Appalachians Forest Ecosystem Vulnerability Assessment (Butler et al., 2015), riparian forests are vulnerable to climate change stressors including increased flood frequency and severity and resulting erosion and sedimentation. Impervious cover may exacerbate these impacts. Drought may stress plants and increase their susceptibility to forest pests and pathogens. Warming temperatures and increased disturbances may enable nonnative invasive plant species to outcompete native species. Although riparian forests are adapted to some level of disturbance and variable conditions, habitat alterations and invasive species may limit the ability of riparian forests to adapt to climate change. Restoring and maintaining the health, acreage and connectivity of native riparian forests along streams and rivers will build their resilience to climate change.

The Assessment also describes how instream habitats and associated plant and animal species may be stressed by climate change-related increases in temperature, droughts, flood frequency and severity, and resulting erosion and sedimentation. Low flow events may also become more frequent and severe. Warming surface waters is likely to result in water quality degradation and eutrophication. Many aquatic species and life stages are adapted to specific timing and ranges of flow and temperature, as well as water quality variables. Climate change may impact different species and life stages in different ways. Cold water habitats and aquatic communities may be at particular risk. Areas within a watershed may be more or less sensitive to increases in air temperature, depending on local factors such as watershed characteristics, position within the watershed, upstream land uses, groundwater contributions, forest cover and shading.

Restoring and maintaining the health, size and connectivity of native riparian forests along streams and rivers can provide riparian habitat, shade and cooling, organic matter, structure and debris, protect stream banks and in-stream habitat during high flows and maintain water quality. Stabilizing eroding stream banks using natural channel design techniques and reconnecting streams with their floodplains can restore fluvial processes and floodplain habitats. Cleaning and enlarging culverts and stream crossings to accommodate increased peak flows and aquatic organism passage can reduce flood damage to infrastructure and habitat and allow aquatic organisms to reach additional habitat as they adapt to changing conditions.

Below is a summary of climate stresses on aquatic, floodplain and riparian habitat, and actions to boost their resilience (Swanston et al., 2016). While climate stresses are listed separately, aquatic, floodplain and riparian habitats are often impacted by multiple climate stresses occurring simultaneously and actions to boost habitat resilience are intended to address multiple climate stresses. Many of these actions reiterate previously listed conservation actions to reduce stress on priority species and could have positive outcomes for priority species as well as habitat resilience. WVDNR, land managers, landowners and partners can select the actions best suited to their specific site conditions, management goals and objectives, from the list below or other sources.

Table 12. Climate Stresses and Resilience Actions in Aquatic, Floodplain and Riparian Habitat

Climate Stresses	Habitat Resilience Actions
 Increased flood frequency and severity, erosion and sedimentation Increased surface water temperatures, lowflow events and water quality degradation Increased risk of drought and wildfire Increased competition from nonnative invasive species, pests and pathogens 	 Restore and maintain the health, diversity and connectivity of riparian forests Stabilize eroding streambanks and reconnect stream hydrology to floodplains Clean and enlarge culverts and stream crossings to accommodate peak flows and aquatic organism passage Minimize disturbance to riparian forests, promptly revegetate after disturbance, prevent the introduction and establishment of invasive plant species and remove existing invasive species Protect refugia for cold water habitat

Implementation Plan

WVDNR will work with interested partners and landowners to plan, implement and measure the effectiveness of conservation actions to benefit priority species in aquatic, floodplain and riparian habitats.

Table 13. Implementation Plan for Aquatic, Floodplain and Riparian Habitats

Action	Partners	Effectiveness Measures
 Habitat Protection: Conservation Easements Land Acquisition Natural Area designation 	 County Farmland Protection Boards OHCF, TCF, TNC, WVLT USDA Natural Resource Conservation Service ACEP WVDEP ILF WVDNR 	 Acres of aquatic and riparian habitat protected for priority species Abundance and diversity of priority species and habitats
Habitat Protection Incentive Programs	• USDA	 Acres of aquatic and riparian habitat protected for priority species Abundance and diversity of priority species and habitats

Action	Partners	Effectiveness Measures
Habitat Protection: • Land Use Planning	 County Planning Commissions 	 Acres of habitat protected through land use planning, floodplain and stormwater regulations
In-stream and riparian habitat restoration	 Public Land Managers Trout Unlimited USDA FSA USDA NRCS USFWS Partners for Fish and Wildlife Restoration 	 Acres or linear feet of instream and riparian habitat restored for priority species Before and after comparison: abundance and diversity of priority species
Planting and fencing stream buffer zones	 Trout Unlimited USDA FSA USDA NRCS USFWS Partners for Fish and Wildlife WVDEP and WVCA WVDOF 	 Acres or linear feet of stream buffer zones planted and fenced to protect priority species Before and after comparison: abundance and diversity of priority species
Identify and improve aquatic passage barriers, increase aquatic connectivity	 Trout Unlimited USFWS Partners for Fish and Wildlife WVDOH 	 # barriers enlarged or removed # miles stream opened Before and after comparison: abundance and diversity of priority species
Identify and treat sources of water pollution: Improved wastewater and stormwater treatment	 County governments Municipalities Trout Unlimited WV Rivers Coalition WVDEP WVDHHR 	 # wastewater and stormwater systems installed or improved Change in fecal, sediment and other water quality measurements Before and after comparison: abundance & distribution of priority species

Action	Partners	Effectiveness Measures
Improve water quality in streams and wetlands	USDA FSA & NRCSWVDEP and WVCA	 Change in water quality measurements Before and after comparison: abundance and diversity of priority species
Treat invasive plants in riparian and floodplain habitats	USDA FSA & NRCSUSFWS Partners for Fish and Wildlife	 Acres treated Treatment success rate Before and after comparison: abundance and diversity of priority species
Outreach to anglers to prevent use of salamanders for bait	• WVDNR	 # anglers reached Before and after comparison: abundance and distribution of priority species
Public & Landowner Outreach and Demonstration	 Mountain RCD Public Land Managers USDA NRCS WVDEP, WVCA and Conservation Districts WVDNR WVDNR, WVDOF WVU Extension 	 # Landowners engaged # Landowners implementing actions

Human Benefits

Actions to restore and protect aquatic, floodplain and riparian habitat may have numerous health and economic benefits for local residents and communities, including absorption and reduction of pollution in water ways and drinking water sources, absorption and reduction of flood waters and reduced flood damages, soil conservation and improved agricultural productivity, and improved hunting, fishing and recreational opportunities.

Agricultural and Developed Habitats

Many SGCN rely on agricultural lands, especially pastures and woody vegetation in fallow areas, abandoned fields, field borders, wetlands and riparian corridors. Some species even depend on habitats in residential and urban areas. Map 11 shows the locations of agricultural and developed habitats and highlights biodiversity occurrences in and around these areas. In this CFA, agricultural areas are concentrated along Potts Creek and Back Creek, along with numerous biodiversity occurrences that may be stressed by agricultural activities or rely on agricultural habitats. Grassland birds in particular rely on agricultural areas in this CFA. Maintaining pastures, fallow fields, woody vegetation, wetlands and riparian corridors is a priority for SGCNs in agricultural habitats.

Priority Species

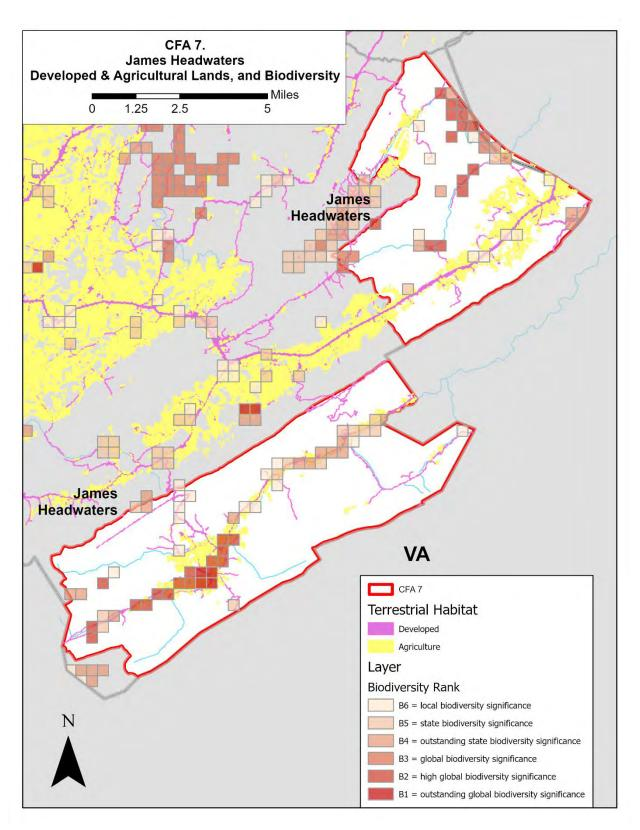
Agricultural lands including pastures and hayfields, grasslands and shrublands, along with adjacent areas of natural vegetation in and around adjacent forests and woodlots, hedgerows, fallow areas, ponds, wetlands and streams provide valuable habitat for several priority species in the CFA. Agricultural areas sometimes provide habitat that supports wildlife species dependent on specific vegetation types no longer present as part of a diverse forested landscape. For example, Field Sparrow and Eastern Meadowlark rely on tall grass with scattered brush, small trees and shrubs that grow in hedgerows, field edges, abandoned or fallow fields. Eastern Whip-poor-will rely on open woodlands which often grow in and around agricultural areas. Diana Fritillary rely on forest edge and floodplain habitats, including in agricultural areas.

Table 14 lists priority SGCN associated with agricultural and developed habitats in the CFA.

Table 14. Priority Species in Agricultural and Developed Habitats

Таха	Scientific Name	Common Name
Birds	Antrostomus vociferus	Eastern Whip-poor-will
Birds	Falco sparverius	American Kestrel
Birds	Spizella pusilla	Field Sparrow
Birds	Sturnella magna	Eastern Meadowlark
Butterflies and Moths	Argynnis diana	Diana Fritillary

Map 11. Developed & Agricultural Lands and Biodiversity



Habitat Stresses and Conservation Actions

The conversion of farmland for residential and commercial development often reduces valuable habitat for wildlife, especially grassland birds. In addition, modern farming practices have resulted in the intensification of mechanized farming practices and the expansion of areas cleared for crop agriculture. Consequently, much natural vegetation providing wildlife habitat in grasslands, wetlands, fallow areas, riparian corridors, hedgerows and forest edges has been cleared. Table 15 lists stresses to wildlife habitat in agricultural areas and conservation actions to address them. In addition to these habitat stresses, American Kestrels are stressed by insufficient nest sites and nest site competition from European Starlings. Many grassland birds suffer nest destruction from mowing. Eastern Whip-poor-will are stressed by road collision mortality.

Table 15. Habitat Stresses and Conservation Actions in Agricultural & Developed Habitats:

Habitat Stress	Conservation Action
Conversion to crop agriculture and clean farming practices: loss of grassland, woody vegetation, pollinator habitat, bird breeding and roosting sites	Retain or plant shrubs, hedgerows and hawthorns in pastures, pollinator habitat and grasslands
Insufficient American kestrel and barn owl nest microhabitat	Install and monitor nest boxes
Water quality degradation around springs and	Control livestock access, protect water quality,
streams	riparian buffers and natural vegetation

Climate Change and Habitat Resilience

According to Adaptation Resources for Agriculture (Janowiak et al., 2016), agriculture will likely be impacted by many of the same climate changes that affect forest and freshwater habitats. Likely changes include increasing temperatures, longer growing seasons, increasing number of hot days and nights, and changing precipitation patterns. Impacts include increases in the risk of damage to soil, crops and infrastructure from extreme storm and precipitation events, flood damage, soil moisture stress and drought, competition from weeds and invasive plants, crop damage from insects and pathogens, and livestock parasites and pathogens. Butler et al. (2015) also noted that impervious surfaces in developed areas can exacerbate many of these impacts.

Many wildlife species associated with agricultural and developed lands rely on grassland and pasture, fallow fields, floodplain and riparian corridors, streams, wetlands and areas of natural vegetation around field and forest edges. In agricultural settings, these areas may already be degraded and sensitive to disturbance. As we have seen in previous sections of this plan, these areas may also be susceptible to impacts from climate change. Riparian forests may be vulnerable to climate change stressors including increased flood frequency and severity and resulting erosion and sedimentation in streams. Drought may stress streams and aquatic life, as well as plants, and increase their susceptibility to pests and pathogens. Warming temperatures and increased storm disturbances may enable nonnative invasive plant species to outcompete native species.

Janowiak et al. (2016) list numerous strategies to boost the resilience of agriculture to climate change, including maintaining soil health and water quality, reducing competition from weeds and invasive species, creating pollinator habitat, adapting farm infrastructure such as stream crossings to higher peak flows, adapting farm practices or shifting agricultural land use to match changing conditions. Managing farms as part of a larger landscape by maintaining, restoring and connecting natural habitats such as streams, wetlands, riparian areas and forest edges can boost the resilience of farms by buffering hydrological impacts while providing habitat and corridors wildlife to persist and adapt to climate change. In developed areas, limiting and buffering impervious surfaces, and using constructed wetlands and other green infrastructure can also reduce the hydrological impacts of climate change.

Table 16 provides a summary of climate stresses on wildlife habitat in agricultural and developed areas, and actions to boost their resilience. Climate stresses are listed separately, but agricultural habitats are often impacted by multiple climate stresses occurring simultaneously. Therefore, actions to boost habitat resilience are intended to address multiple climate stresses. These actions reinforce conservation actions to reduce stress on priority species in agricultural and developed habitats. WVDNR, partners and landowners can collaborate to select the habitat resilience actions best suited to site conditions, conservation goals and land management objectives.

Table 16. Climate Stresses and Resilience Actions for Agricultural and Developed Habitats

Climate Stress:	Habitat Resilience Action:		
 Increased flood frequency and severity, erosion and sedimentation Increased surface water temperatures, lowflow events and water quality degradation Increased risk of drought and wildfire Increased competition from nonnative invasive species, pests and pathogens 	 Maintain soil health and water quality Reduce competition from weeds and invasive species Create pollinator habitat Maintain, restore and connect aquatic, riparian and forest habitats to buffer against hydrological impacts Adapt farm practices, infrastructure and land uses to changing conditions Reduce and buffer impervious surfaces and use green infrastructure to absorb runoff and mitigate hydrological impacts 		

Implementation Plan

WVDNR will seek to engage the following partners and programs in implementing and measuring the effectiveness of conservation actions in agricultural habitats.

Table 17. Implementation Plan for Agricultural and Developed Habitats.

Action	Partners	Effectiveness Measures
Habitat Protection: Conservation Easements Land Acquisition	 County Farmland Protection Boards OHCF, TCF, TNC, WVLT USDA NRCS WVDNR 	 Acres of habitat protected for priority species Abundance and diversity of priority species and habitats
Habitat Protection • Incentive Programs	USDA FSAWVCA and ECD	 Acres of habitat protected for priority species Abundance and diversity of priority species and habitats
Reduce clearing of native vegetation, retain or plant hedgerows and areas with native vegetation	 USDA FSA & NRCS USFWS Partners for Fish and Wildlife Program WVCA and ECD 	 Acres or linear feet of native vegetation planted and protected Change in abundance, diversity and distribution of priority species and habitats

Action	Partners	Effectiveness Measures
Create and maintain pollinator habitat and nectar resources, including diverse native and non-invasive flowering forbs, shrubs, trees, larval host plants and undisturbed nesting and overwintering areas along field edges, woodlots, water bodies, roads, on fallow fields and other appropriate sites.	 Consulting Foresters Public Land Managers USDA NRCS USFWS Partners for Wildlife Program WVDOH 	 Acres or linear feet of pollinator habitat created or maintained Change in abundance, diversity and distribution of priority species and habitats
Maintain or restore aquatic, riparian and forest habitat as well as species and structural diversity in natural areas in and around farmland and enhance connections between them	 Public Land Managers Trout Unlimited USDA FSA & NRCS WVCA and ECD 	 Acres of habitat restored Abundance & distribution of priority species and habitats
Prevent conversion of grasslands to croplands	• USDA FSA	 Acres of grasslands planted and protected Change in abundance, diversity and distribution of priority species and habitats
Adjust timing and interval of hay harvest	USDA FSAWVCA and ECD	 Acres of hayfields under adjusted harvest schedule Change in abundance, diversity and distribution of priority species and habitats
Monitoring and careful treatment of nonnative invasive species, replace with native plantings	USDA FSA & NRCSWVCA and ECDWVU Extension	 Acres of habitat maintained or restored Before and after comparison: abundance and diversity of priority species

Action	Partners	Effectiveness Measures
Control livestock access, protect water quality, riparian buffers and natural vegetation around streams, caves and sinkholes	 USDA FSA & NRCS USFWS Partners for Wildlife Program WVCA and ECD WVU Extension 	 Acres of habitat maintained or restored Before and after comparison: abundance and diversity of priority species
USDA NRCS Climate Smart Agricultural practices and plans to adapt farm practices, infrastructure and land uses to changing conditions	Public Land ManagersUSDA FSA & NRCS	 # practices or acres adapted Change in abundance, diversity and distribution of priority species
Public & Landowner Outreach and Demonstration	 Mountain RCD Public Land Managers USDA NRCS WVDEP, WVCA and Conservation Districts WVDNR WVDNR, WVDOF WVU Extension 	 # Landowners engaged # Landowners implementing actions

Human Benefits

Actions to restore and protect wildlife habitat within agricultural areas and developed lands may provide benefits including erosion control and improved water quality, improved hunting, fishing and recreational opportunities, and conservation of native pollinators for crop production.

Landscape Resilience and Connectivity

For the James Headwaters CFA, the SWAP included the following conservation action:

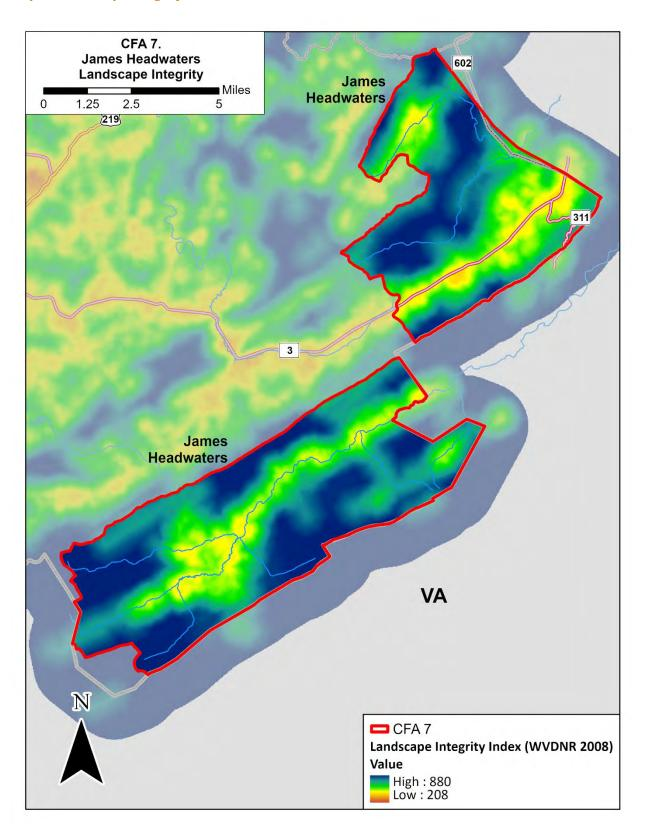
• Implement a comprehensive plan to enhance climate change resiliency through reducing other stressors (such as invasive species), identifying, maintaining and creating key habitat cores and corridors, and protecting areas of high landscape complexity and integrity.

The conservation and resilience actions described previously in this action plan aim to reduce stressors on priority species in each major habitat type and enhance the resilience of those habitats to climate change. Some of those actions include protecting refugia, core areas of intact habitats and habitat corridors. Habitat cores are patches of high-quality habitat for priority species surrounded by areas with a different community structure, and they serve as nodes in a connected ecological network (Harrison and Odell, 2016; USDA Natural Resources Conservation Service, 2004). Habitat cores identified for protection in this CFA include large forest blocks, wetlands, habitats limited to specific soil types and geology such as shale barrens, cliffs and talus, biologically significant caves and their buffer zones, and core aquatic habitat such as mussel streams. Important habitat corridors identified for protection include connected forest patches, intact river floodplains and small stream riparian forests. Protecting corridors of terrestrial and aquatic habitat connected to habitat patches and larger core areas may allow for species movement and enhance the flow of genetic material in response to climate change (Butler et al., 2015; Anderson et al., 2016a).

Wildlife conservation in changing climate may require conservation actions at a landscape level, across habitat types and beyond individual habitat cores and corridors. Anderson (2016b) summarized a wealth of current research demonstrating how the increasing frequency and severity of storms, floods, droughts and fires may cause species to respond by shifting location or behavior within their existing habitat, evolving to adapt to new conditions, or shifting their distributions across the landscape. Evidence has been documented for over 1000 species currently shifting one of four ways: locally toward suitable microclimate, upslope to higher elevations, downslope towards moist riparian areas and northward toward cooler latitudes. However, landscape fragmentation has been shown to slow movement in response to climate change. Enabling wildlife to shift and adapt to climate change will require the conservation of a network of unfragmented landscapes within which species can shift their range to more suitable local microclimates or upslope, downslope or northward.

In 2008 the WVDNR developed a model of landscape integrity to identify unfragmented landscapes. The map on the subsequent page illustrates low landscape integrity within many of the agricultural areas in valleys, and high landscape integrity across substantial portions of the CFA including the forested ridges, larger forest patches and protected lands in this CFA. High integrity landscapes are conservation priorities in this CFA.

Map 12. Landscape Integrity



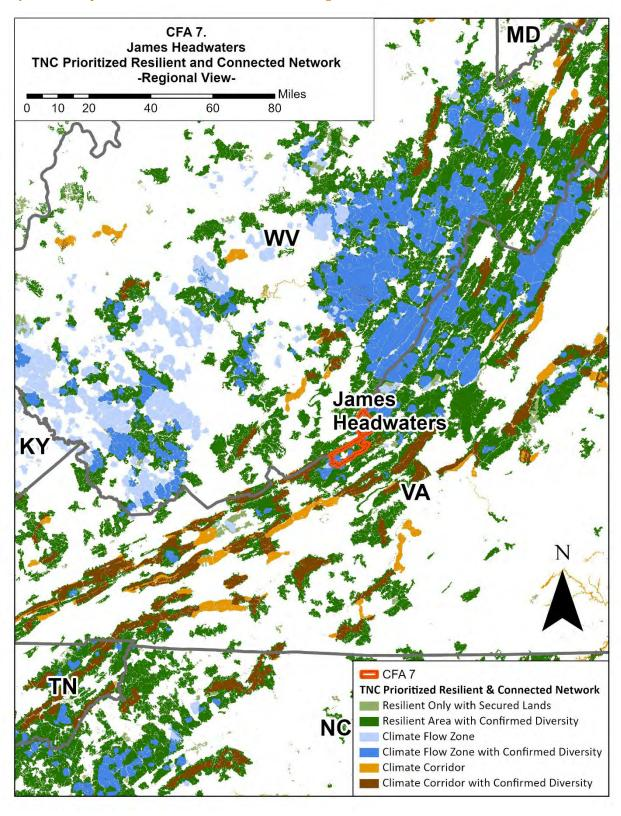
Building on the concept of landscape integrity, The Nature Conservancy (TNC) led a team of 60 scientists to identify areas representing all geophysical settings, with varied microclimates and natural cover, that were most likely to sustain native plants and animals and natural processes into the future and be resilient to climate change. The team identified resilient sites as those with topographic and elevation diversity that offer a range of habitat types and microclimates for species and ecosystems to adapt to climate change, along with high landscape integrity or local connectedness where species could move locally and disperse in response to climate change, and where natural processes like fire and floods could continue unimpeded. These are core areas for species movement and adaptation at a local level. They then modeled the movement or flow of species across the landscape over time in response to climate change, as constrained by natural and human-caused barriers. This led to the identification of corridors of constrained movement and flow zones of dispersed movement. These are corridors and core areas for species movement and adaptation at a landscape level. Lastly the team developed models that integrated landscape resilience, connectivity and the flow of species and populations across the landscape to identify a connected network of sites that represents the full suite of geophysical settings, includes known records of biological diversity and has the configuration and connections necessary to support the continued movement of species in response to change conditions. To identify the subset of places most essential for sustaining biodiversity in a changing climate and aligned to the natural flow patterns across the region, the team then identified the most resilient and diverse lands representing all of the region's geophysical settings, recorded occurrences of biological diversity, resilient lands already secured through public ownership or conservation easements, and the riparian corridors and other landscape linkages with the most concentrated movement of species. This prioritized network covers 23% of the land in the Eastern United States.

This work is documented in Resilient Sites for Terrestrial Conservation in Eastern North America (Anderson et al., 2016a) and Resilient and Connected Landscapes for Terrestrial Conservation (Anderson et al., 2016b). The studies produced a series of maps (see http://maps.tnc.org/resilientland/) that identified the following areas:

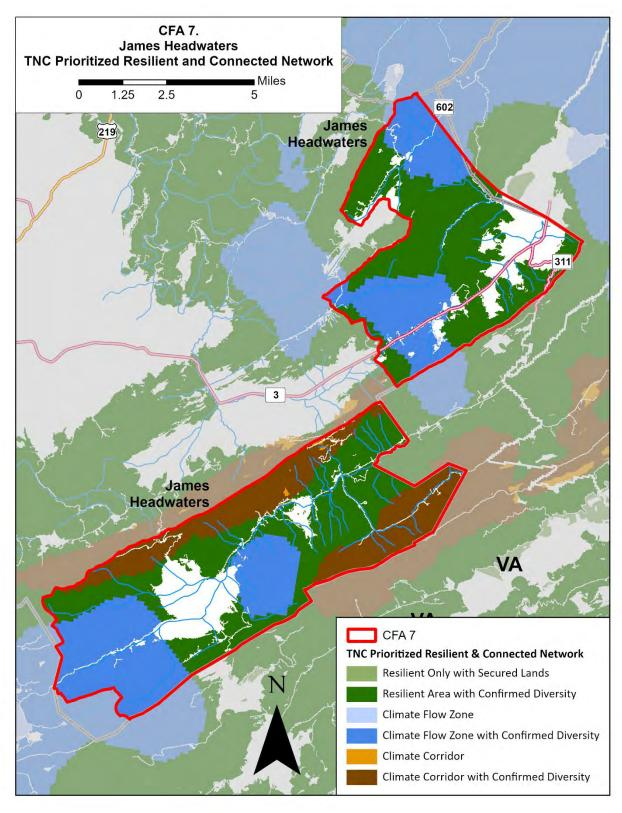
- Resilient area: a place buffered from climate change because it contains diverse, complex, connected landscapes with many micro-climates that create options for species adapting to climate change
- Climate corridor: a narrow conduit of natural cover in which the movement of plants and animals becomes concentrated, often along a stream corridor or ridgeline
- Climate flow zone: areas with high levels of plant and animal movement that is less concentrated than in a corridor, such as intact forest patches and areas of high integrity

Map 13 illustrates that the resilient, connected landscapes around high integrity landscapes in the CFA create a critical bridge from the large forest blocks, resilient landscapes and flow zones to the north in West Virginia, Maryland and Pennsylvania to the climate corridors leading south into Virginia and Tennessee. The resilient, connected landscapes in this CFA are critical to the species adapting to climate change within the larger network across the Eastern United States.

Map 13. Priority Resilient and Connected Network: Regional View



Map 14. Priority Resilient and Connected Network - Detailed View



Map 14 provides a detailed view of the resilient, connected landscapes in the James Headwaters CFA. There are climate corridors spanning ridges in the southern portion of the CFA, which are important migratory pathways. Resilient lands and flow zones with confirmed biological diversity cover most of the rest of the CFA and connect to larger flow zones north and south of the CFA. Protecting and maintaining these areas of high landscape integrity and the resilient areas and climate corridors within the region's priority resilient and connected network is critical in order to enable priority SGCN and their habitat to adapt to climate change and persist in this CFA. These areas are priorities for conservation action within the CFA.

The table below summarizes conservation actions for climate resilience to address stresses from climate change at a landscape level.

Table 18. Climate Stresses and Actions for Landscape Resilience and Connectivity

Climate Stress	Conservation Action
 Changing conditions exacerbating existing stresses on species and habitat Species responding to climate change by shifting locally as well as across the 	Protect and maintain a connected network of resilient landscapes, flow zones and climate corridors across the landscape for species to
 landscape Landscape fragmentation that prevents or constrains species movement 	adapt and shift locally and regionally in response to climate change

Implementation Plan

The resilient and connected landscapes in this CFA provide critical links to the larger network of resilient and connected landscapes in West Virginia, Maryland, Virginia, the Central Appalachians and Eastern North America. They provide a blueprint of habitat cores and corridors where conservation actions to restore, maintain and protect natural habitat and remove barriers to movement will be crucial to enabling priority species and habitats to shift and adapt to climate change at both local and regional scales. The following implementation plan lists specific actions to protect, maintain and restore the network of resilient, connected lands within the CFA.

Table 19. Implementation Plan for Landscape Resilience and Connectivity

Action	Partners	Effectiveness Measures
Protection of Resilient, Connected Landscapes and migratory corridors Conservation Easements Land Acquisition	 County Farmland Protection Boards OHCF, TCF, TNC, WVLT USDA NRCS WVDNR 	 Acres of habitat protected for priority species in resilient landscapes and climate corridors Abundance & distribution of priority species and habitats
Protection of Resilient, Connected Landscapes • Land use planning	County Planning Commissions	Acres of habitat protected through land use planning in resilient, connected landscapes
Protection of Resilient, Connected Landscapes Incentive Programs Forest Carbon projects Forest Certification Programs	 AFF, TNC ATFS, FSC, SFI Consulting Foresters USDA FSA & NRCS 	 Acres of habitat protected for priority species in resilient landscapes and climate corridors Abundance & distribution of priority species and habitats
Protection of Resilient, Connected Landscapes Conservation and Management	 AFF, AMJV, NWTF, RGS, TNC Forest Certification Programs: ATFS, FSC, SFI Partner Organizations Private Landowners Public Land Managers WVDNR WVDOF 	 Acres of habitat protected, restored and maintained in resilient landscapes and climate corridors Abundance & distribution of priority species and habitats

Conclusion

Habitat Conservation Priorities

This action plan lists priority species and rare plant communities targeted for conservation action on public and private land and within each major habitat type. The major habitat types include forests and woodlands, barrens, cliffs and talus, caves and karst, aquatic, riparian, floodplain, developed and agricultural habitats. For each major habitat type the plan identifies stresses that affect priority species, conservation actions to reduce those stresses, climate stresses on those habitats, actions to boost resilience, partners that can assist with conservation actions to implement the plan and the human benefits of conservation.

Below is a list of the priority habitats identified by this Action Plan for conservation action.

- Large, intact forest patches, including interior forest habitat
- Early-successional forest habitat
- Small areas of unique, geologically derived habitat including:
 - Acidic rock outcrops, cliffs and talus
 - Shale Barrens
- Mussel streams, small stream riparian and river floodplain habitats
- Riparian corridors, wetlands, grasslands and fallow fields, field borders and other areas of natural and woody vegetation within and around agricultural lands
- High integrity, resilient and connected landscapes and migratory corridors.

These priority habitats include habitat cores and corridors that are critical for maintaining wildlife populations in this CFA. To protect priority SGCN and enable them to adapt to changing conditions within these priority habitats, landowners and partner organizations are encouraged to plan and implement conservation actions to alleviate stresses on priority species and boost habitat resilience, and carefully monitor the results using an adaptive management framework such as the Climate Smart Conservation Cycle included in the introduction. Stakeholders are also encouraged to coordinate with relevant agencies to develop strategies to avoid, minimize and mitigate for impacts to these priority habitats.

Integration of Conservation Actions

Integration of conservation actions within the above priority habitats, such as projects to improve mussel stream habitat by improving wastewater treatment, enlarging stream crossings and planting riparian stream buffers may benefit multiple plant communities and wildlife species. Coordinating actions across multiple habitats, such as protecting large patches of diverse forest habitats that also include rare shale barrens, rock outcrops or cliff and talus habitats, or improving water quality and planting riparian corridors in karst landscapes or cave watersheds, may benefit additional species. Private landowners, public land managers and conservation partners are encouraged to focus resources across priority habitats to maximize benefits to multiple species.

Connecting Conservation Actions for Climate Resilience

As we have seen, conservation actions to relieve stresses on priority species and efforts to boost the resilience of wildlife habitat are essential for enabling climate adaptation. Protecting areas of high landscape integrity as well as the regional network of resilient lands, climate corridors and flow zones is also critical for enabling wildlife species to adapt to changing conditions and shift across the landscape.

Furthermore, creating local networks of connected habitat cores and corridors will enhance their resilience and connectivity, and the ability of wildlife species to adapt to changing conditions within this CFA. Connected local networks of headwater streams and larger rivers, their riparian corridors, floodplains and wetlands enhances the stability of these habitats and enables fish, reptiles, birds and other priority wildlife species that depend on those habitats to move across the landscape as conditions change. Maintaining connections between patches of diverse forest habitat and with rare shale barrens, rock outcrops, cliff and talus enhances the resilience of these habitats and enables forest species to move to optimal sites as conditions change. Conservation of aquatic, riparian and floodplain corridors along with areas of native vegetation in and around agricultural areas, small forest patches and larger blocks of forest habitat can create a local network of resilient, connected lands that merges into the larger regional network. Beyond undertaking conservation actions in the priority habitats listed above and protecting the regional network of resilient and connected lands, stakeholders are encouraged to restore and protect the connections between these areas in order to maintain an interwoven fabric of natural systems for native plants and animals to thrive long into the future.

Next Steps in Implementation

WVDNR engaged a working group of partner organizations and public land managers in developing this Action Plan and will seek to remain engaged by convening semi-annual meetings with the working group to collaborate on actions including the following:

- Planning, implementing and evaluating ongoing field surveys of priority species to document and monitor their abundance, distribution, population trends, vulnerability and range shifts
- Planning, implementing, monitoring and evaluating the results of the conservation actions
- Engaging and supporting private landowners in this work.

WVDNR may lead some of these efforts but will most often play the role of supporting efforts by the many partners active in this CFA with ongoing projects, established programs and connections with landowners. In the case of public lands, WVDNR will also seek to incorporate conservation actions targeting priority species, habitats and priority areas for conservation action into agency planning processes and support those actions. WVDNR will also work with state agencies and other authorities to promote avoidance, minimization and mitigation for development impacts to priority habitats and other priority areas for conservation action.

References

Association of Fish and Wildlife Agencies. 2011. Measuring the Effectiveness of State Wildlife Grants: Final Report. 178 pp. http://www.fishwildlife.org/files/Effectiveness-Measures-Report 2011.pdf

Anderson, M.G., M. Clark, C.E. Feree, A. Jospe, A. Olivero Sheldon, and K.J. Weaver. 2013. Northeast Habitat Guides: A companion to the terrestrial and aquatic habitat maps. The Nature Conservancy, Easstern Conservation Science, Eastern Regional Office. Boston, MA. http://naturel.ly/HabitatGuide

Anderson, M,G., A. Barnett, M. Clark, C. Ferree, A. Olivero Sheldon, J. Prince. 2016a. Resilient Sites for Terrestrial Conservation in Eastern North America. The Nature Conservancy, Eastern Conservation Science, Eastern Regional Office. Boston, MA.

http://easterndivision.s3.amazonaws.com/Resilient Sites for Terrestrial Conservation.pdf

Anderson, M,G., A. Barnett, M. Clark, J. Prince, A. Olivero Sheldon, and B. Vickery. 2016b. Resilient and Connected Landscapes for Terrestrial Conservation. The Nature Conservancy, Eastern Conservation Science, Eastern Regional Office. Boston, MA.

http://easterndivision.s3.amazonaws.com/Resilient and Connected Landscapes For Terrestial Conservation.pdf

Butler, Patricia R.; Iverson, Louis; Thompson, Frank R., III; Brandt, Leslie; Handler, Stephen; Janowiak, Maria; Shannon, P. Danielle; Swanston, Chris; Karriker, Kent; Bartig, Jarel; Connolly, Stephanie; Dijak, William; Bearer, Scott; Blatt, Steve; Brandon, Andrea; Byers, Elizabeth; Coon, Cheryl; Culbreth, Tim; Daly, Jad; Dorsey, Wade; Ede, David; Euler, Chris; Gillies, Neil; Hix, David M.; Johnson, Catherine; Lyte, Latasha; Matthews, Stephen; McCarthy, Dawn; Minney, Dave; Murphy, Daniel; O'Dea, Claire; Orwan, Rachel; Peters, Matthew; Prasad, Anantha; Randall, Cotton; Reed, Jason; Sandeno, Cynthia; Schuler, Tom; Sneddon, Lesley; Stanley, Bill; Steele, Al; Stout, Susan; Swaty, Randy; Teets, Jason; Tomon, Tim; Vanderhorst, Jim; Whatley, John; Zegre, Nicholas. 2015. Central Appalachians forest ecosystem vulnerability assessment and synthesis: a report from the Central Appalachians Climate Change Response Framework project. U.S.D.A. Forest Service, Northern Research Station, General Technical Report NRS-146. Newtown Square, PA. 310 p. https://doi.org/10.2737/NRS-GTR-146.

Byers, E. and S. Norris. 2011. Climate change vulnerability assessment of species of concern in West Virginia. Project report to the West Virginia Division of Natural Resources, Elkins, WV. 69 pg. https://www.wvdnr.gov/publications/PDFFiles/ClimateChangeVulnerability.pdf

Comer, P., D. Faber-Langendoen, R. Evans, S. Gawler, C. Josse, G. Kittel, S Menard, M. Pyne, M. Reid, K. Schulz, K. Snow and J. Teague. 2003. Ecological Systems of the United States: A Working Classification of U.S. Terrestrial Systems. NatureServe, Arlington, Virginia.

http://www.natureserve.org/library/usEcologicalsystems.pdf

Gawler, S.C. 2008. Northeastern Terrestrial Wildlife Habitat Classification. Report to the Virginia Department of Game and Inland Fisheries on behalf of the Northeast Association of Fish and Wildlife Agencies and the National Fish and Wildlife Foundation. NatureServe, Boston, Massachusetts. 102 pp.

George Washington National Forest. 2014. Revised Land and Resource Management Plan. USDA Forest Service, Region 8, R8_MB 143 A. https://www.fs.fed.us/gwjeff/core/2014-GWNF-Revised-Forest-Plan-full-document.pdf

Harrison, Laura and Odell, Simon. 2016. Connectivity and ecological networks: Technical Information Note 01/2016. Research Report. The Landscape Institute, White Rose, U.K.

https://eprints.whiterose.ac.uk/106609/1/Landscape Institute 2016 Connectivity and Ecological Networks.pdf

Homer, C., C. Huang, L. Yang, B. Wylie and M. Coan. 2004. Development of a 2001 National Landcover Database for the United States. Photogrammetric Engineering and Remote Sensing, vol. 170, No. 7, July 2004, pp. 829-840.

Janowiak, M., D. Dostie, M. Wilson, M. Kucera, R. Howard Skinner, J. Hatfield, D. Hollinger, and C. Swanston. 2016. Adaptation Resources for Agriculture: Responding to Climate Variability and Change in the Midwest and Northeast. Technical Bulletin 1944. Washington, DC: U.S. Department of Agriculture. https://www.climatehubs.usda.gov/sites/default/files/AdaptationResourcesForAgriculture.pdf

Stein, B.A., P. Glick, N. Edelson, and A. Staudt (eds.). 2014. Climate-Smart Conservation: Putting Adaptation Principles into Practice. National Wildlife Federation, Washington, D.C. https://www.nwf.org/-/media/PDFs/Global-Warming/2014/Climate-Smart-Conservation-Final 06-06-2014.ashx

Swanston, C., M. Janowiak, L. Brandt, P. Butler, S. Handler, P. Shannon, A. Lewis, K. Hall, R. Fahey, L. Scott, A. Kerber, J. Miesbauer, L. Darling, L. Parker and M. St. Pierre. 2016. Forest Adaptation Resources: Climate Change Tools and Approaches for Land Managers, 2nd edition. USDA Forest Service, Northern Research Station, General Technical Report NRS-87-2. Newtown Square, PA. https://www.nrs.fs.fed.us/pubs/52760

USDA Natural Resources Conservation Service. 2004. National Biology Handbook, Subpart B-Conservation Planning. Part 613: Conservation Corridor Planning at the Landscape level- Managing for Wildlife Habitat. https://www.nrcs.usda.gov/Internet/FSE_DOCUMENTS/16/nrcs143_009912.pdf

West Virginia Division of Natural Resources. 2015. 2015 West Virginia State Wildlife Action Plan. http://www.wvdnr.gov/2015%20West%20Virginia%20State%20Wildlife%20Action%20Plan%20Submittal.pdf

Appendix 1. SGCN in the James Headwaters CFA

Таха	Scientific Name	Common Name	S Rank	G Rank	Federal Status	USFWS at Risk
Amphibians	Desmognathus kanawha	Black-bellied Salamander	S3	G5		
Birds	Antrostomus vociferus	Eastern Whip-poor-will	S3B	G5		Conserv
Birds	Falco sparverius	American Kestrel	S3B	G5		
Birds	Helmitheros vermivorum	Worm-eating Warbler	S3B	G5		
Birds	Hylocichla mustelina	Wood Thrush	S3B	G5		Conserv
Birds	Parkesia motacilla	Louisiana Waterthrush	S3B	G5		
Birds	Setophaga discolor	Prairie Warbler	S3B	G5		
Birds	Spizella pusilla	Field Sparrow	S3B	G5		
Birds	Sturnella magna	Eastern Meadowlark	S3B, S2N	G5		
Birds	Vermivora chrysoptera	Golden-winged Warbler	S1B	G4		Conserv
Butterflies and Moths	Argynnis diana	Diana Fritillary	S2	G3G4		
Butterflies and Moths	Celastrina neglectamajor	Appalachian Azure	S3	G4		
Butterflies and Moths	Erora laeta	Early Hairstreak	S2	GU		
		,				

Таха	Scientific Name	Common Name	S Rank	G Rank	Federal Status	USFWS at Risk
Butterflies and Moths	Polygonia progne	Gray Comma	S2	G4G5		
Butterflies and Moths	Satyrium edwardsii	Edwards' Hairstreak	SH	G4		
Fish	Etheostoma longimanum	Longfin Darter	S1	G4		
Fish	Exoglossum laurae	Tonguetied Minnow	S2	G4		
Fish	Luxilus cornutus	Common Shiner	S1S2	G5		
Fish	Lythrurus ardens	Rosefin Shiner	S1	G5		
Fish	Percina notogramma	Stripeback Darter	S1	G4		
Fish	Thoburnia rhothoeca	Torrent Sucker	S3	G4		
Mammals	Spilogale putorius	Eastern Spotted Skunk	S1	G5		
Mussels	Pleurobema collina	James Spinymussel	S1	G1	E	
Mussels	Strophitus undulatus	Squawfoot	S3	G5		
Plants	Allium oxyphilum	Nodding Wild Onion	S2	G2Q		
Plants	Asplenium septentrionale	Forked Spleenwort	S2	G4G5		
Plants	Calystegia spithamaea ssp. purshiana	Shale Bindweed	S3	G4G5T4		
Plants	Carex aggregata	Glomerate Sedge	S2	G5		
Plants	Clematis albicoma	White-hair Leatherflower	S3	G4		
Plants	Corallorhiza bentleyi	Bentley's Coralroot	S1	G1G2		
Plants	Eriogonum allenii	Shalebarren Wild Buckwheat	S2	G4		
Plants	Helianthus laevigatus	Smooth Sunflower	S2	G4		
Plants	Heuchera americana var. hispida	Rough Alumroot, Rough Heuchera	S2	G5T3?		
Plants	Oenothera argillicola	Shalebarren Evening- primrose	S3	G3G4		
Plants	Packera antennariifolia	Shalebarren Ragwort	S3	G4		

Таха	Scientific Name	Common Name	S Rank	G Rank	Federal	USFWS
					Status	at Risk
Plants	Panicum flexile	Wiry Panicgrass	S1	G5		
Plants	Pieris floribunda	Mountain Fetterbush	S3	G4		
Plants	Prunus alleghaniensis var. alleghaniensis	Allegheny Plum	S3	G4T4		
Plants	Scutellaria saxatilis	Rock Skullcap	S2	G3		
Plants	Taenidia montana	Mountain-pimpernel	S3	G3		
Plants	Trifolium virginicum	Kate's Mountain Clover	S3	G3		
Plants	Woodsia appalachiana	Allegheny Cliff Fern	S2	G4		
Plants	Woodsia ilvensis	Rusty Cliff Fern	S2	G5		
Reptiles	Crotalus horridus	Timber Rattlesnake	S3	G4		
Reptiles	Liochlorophis vernalis	Smooth Greensnake	S5	G5		
Reptiles	Pituophis melanoleucus melanoleucus	Northern Pinesnake	SH	G4T4		
Snails	Mesodon normalis	Grand Globe	S1	G5		
Snails	Mesodon normalis	Grand Globe	S1	G5		
Snails	Paravitrea reesei	Round Supercoil	S2	G3		

S Rank (State Rank) and G Rank (Global Rank) Conservation Status: 1= Critically Imperiled, 2 = Imperiled, 3 = Vulnerable, 4 = Apparently Secure, 5 = Secure, NR = Not Ranked, T = Subspecies or Varieties, B = Breeding, N = Non-breeding, S#S# or G#G# indicates range of uncertainty of conservation status.

Federal Status: T= Threatened, E = Endangered.

USFWS Priority At Risk (2021): Conserv = need management attention, Science = need more research.

Appendix 2. Priority SGCN, Known Stresses and Actions

Forests and Woodlands				
Common Name	Local Stress	Action		
Allegheny Cliff Fern	 Gypsy moth spraying (kills Lepidopterans that serve as pollinators) Road construction, quarrying, and other forms of land conversion Lack of disturbance, including loss of fire from the margins of shale barren habitats 	 Updated surveys of shale barrens Avoid gypsy moth spraying or develop alternative treatments in Shale Barren habitat Habitat/land protection Prescribed fire Monitoring result 		
Allegheny Plum	 Gypsy moth spraying (kills Lepidopterans that serve as pollinators) Road construction, quarrying, and other forms of land conversion Lack of disturbance, including loss of fire from the margins of shale barren habitats 	 Updated surveys of shale barrens Avoid gypsy moth spraying or develop alternative treatments in Shale Barren habitat Habitat/land protection Prescribed fire Monitoring result 		
Bentley's Coralroot	 Deer herbivory Lack of disturbance/lack of a natural disturbance regime Lack of pollinators 	 Deer exclosure Create of light gaps; Basic research into fungal symbiotic relationships in collaboration with Smithsonian researchers 		
Diana Fritillary	Loss of nectar resources from mowing and deer browse	 Encourage reduced mowing and other actions to propagate abundant native nectar sources Reduce deer numbers through hunting and special seasons 		

Forests and Woodlands				
Common Name	Local Stress	Action		
Early Hairstreak	 Survival of abundant and fruiting stands on American beech (Fagus americana) 	 Avoid disturbance of mature beech stands Outreach to landowners about new protocols to improve the health of beech stands that are impacted or vulnerable to beech canker fungus 		
Eastern Whip-poor-will Forked Spleenwort	 Forest maturation. Understory habitat degradation. Deer overabundance. Direct disturbance, including overcollection by researchers and 	 Develop and implement BMPs for timber management and prescribed fire Reduce deer abundance. Resurvey known occurrences (occurrence on Potts Mountain is 		
	enthusiasts • Forest maturation, incompatible	historical)		
Golden-winged Warbler	forest maturation, incompatible forest structure Habitat loss on wintering grounds.	Implement BMPs on public and private lands		
Grand Globe snail	• Unknown	 Surveys, taxonomic/genetic assessment 		
Kate's Mountain Clover	 Gypsy moth spraying (kills Lepidopterans that serve as pollinators) Road construction, quarrying, and other forms of land conversion Lack of disturbance, including loss of fire from the margins of shale barren habitats 	 Updated surveys of shale barrens Avoid gypsy moth spraying or develop alternative treatments in Shale Barren habitat Habitat/land protection Prescribed fire Monitoring result 		
Mountain-pimpernel	 Gypsy moth spraying (kills Lepidopterans that serve as pollinators) Road construction, quarrying, and other forms of land conversion Lack of disturbance, including loss of fire from the margins of shale barren habitats 	 Updated surveys of shale barrens Avoid gypsy moth spraying or develop alternative treatments in Shale Barren habitat Habitat/land protection Prescribed fire Monitoring result 		

Forests and Woodlands		
Common Name	Local Stress	Action
Nodding Wild Onion	 Gypsy moth spraying (kills Lepidopterans that serve as pollinators) Road construction, quarrying, and other forms of land conversion Lack of disturbance, including loss of fire from the margins of shale barren habitats 	 Updated surveys of shale barrens Avoid gypsy moth spraying or develop alternative treatments in Shale Barren habitat Habitat/land protection Prescribed fire Monitoring result
Prairie Warbler	Insufficient habitat supply.	Forest and utility corridor management for shrubby habitats with minimal overstory
Rock Skullcap	Logging of known sitesInvasive species;	 Protect known sites, Limit logging Prevent competition from invasive species
Rough Alumroot, Rough Heuchera	Habitat destruction or loss; invasive species	Protect known occurrences; surveys to more fully delineate and update occurrences
Rusty Cliff Fern	Unknown	Principal priority is to resurvey the site
Shale Bindweed	 Gypsy moth spraying (kills Lepidopterans that serve as pollinators) Road construction, quarrying, and other forms of land conversion Lack of disturbance, including loss of fire from the margins of shale barren habitats 	 Updated surveys of shale barrens Avoid gypsy moth spraying or develop alternative treatments in Shale Barren habitat Habitat/land protection Prescribed fire Monitoring result
Shalebarren Evening- primrose	 Gypsy moth spraying (kills Lepidopterans that serve as pollinators) Road construction, quarrying, and other forms of land conversion Lack of disturbance, including loss of fire from the margins of shale barren habitats 	 Updated surveys of shale barrens Avoid gypsy moth spraying or develop alternative treatments in Shale Barren habitat Habitat/land protection Prescribed fire Monitoring result

Forests and Woodlands		
Common Name	Local Stress	Action
Shalebarren Ragwort	 Gypsy moth spraying (kills Lepidopterans that serve as pollinators) Road construction, quarrying, and other forms of land conversion Lack of disturbance, including loss of fire from the margins of shale barren habitats 	 Updated surveys of shale barrens Avoid gypsy moth spraying or develop alternative treatments in Shale Barren habitat Habitat/land protection Prescribed fire Monitoring result
Shalebarren Wild Buckwheat	 Gypsy moth spraying (kills Lepidopterans that serve as pollinators) Road construction, quarrying, and other forms of land conversion Lack of disturbance, including loss of fire from the margins of shale barren habitats 	 Updated surveys of shale barrens Avoid gypsy moth spraying or develop alternative treatments in Shale Barren habitat Habitat/land protection Prescribed fire Monitoring result
Smooth Sunflower	Lack of disturbance, including loss of fire to maintain open canopies	SurveyForest management to open canopies, including prescribed fire
White-hair Leatherflower	 Gypsy moth spraying (kills Lepidopterans that serve as pollinators) Road construction, quarrying, and other forms of land conversion Lack of disturbance, including loss of fire from the margins of shale barren habitats 	 Updated surveys of shale barrens Avoid gypsy moth spraying or develop alternative treatments in Shale Barren habitat Habitat/land protection Prescribed fire Monitoring result
Wood Thrush	 Forest fragmentation and loss. Incompatible forest structure. Deer overabundance. 	 Maintain and improve core forests with scattered openings and well- developed understories. Reduce local deer populations.
Worm-eating Warbler	 Forest fragmentation and loss. Incompatible forest structure. Deer overabundance. Fire suppression. 	 Maintain and improve core forests with scattered openings and well-developed understories. Increase use of fire in adapted systems. Reduce local deer populations.

Aquatic, Floodplain and Riparian Habitats		
Common Name	Local Stress	Action
Black-bellied Salamander	Collection for fishing baitDiseaseWater Quality	 Angler outreach to discourage collection and use as bait Improve water quality
Brook Trout	 Sedimentation, land use changes, and rising stream temperatures 	Prevent sediment from entering the stream, riparian restoration, and land preservation.
Diana Fritillary	 Habitat loss from mineral extractions especially surface coal mining Loss of nectar resources from mowing and deer browse 	 Improve management of surface coal mining Reduced mowing and other actions to promote abundant native nectar sources Reduce deer numbers through hunting and special seasons
James Spinymussel	Cattle access to streamsSedimentation, and water pollution	Reduce sedimentation (i.e., fence cattle out of the streams), and promote riparian vegetation
Longfin Darter	Sedimentation, steam modifications, and water pollution	Reduce sedimentation (i.e., fence cattle out of the streams), and promote riparian vegetation
Louisiana Waterthrush	Water quality degradation from development, resource extraction, and runoff events.	 Improve implementation and enforcement of mitigation measures Improve water quality
Rock Skullcap	Logging of known sitesInvasive species	 Protect known Limit logging Prevent competition from invasive species
Rosefin Shiner	Sedimentation, steam modifications, and water pollution	Reduce sedimentation (i.e., fence cattle out of the streams), and promote riparian vegetation

Aquatic, Floodplain and Riparian Habitats		
Common Name	Local Stress	Action
Stripeback Darter	Sedimentation, steam modifications, and water pollution	Reduce sedimentation (i.e., fence cattle out of the streams), and promote riparian vegetation
Torrent Sucker	Sedimentation, and water pollution	Reduce sedimentation (i.e., fence cattle out of the streams), and promote riparian vegetation
Wiry Panicgrass	Extremely old record known only from a specimen	Resurvey/attempt to relocate species in region

Agricultural and Developed Habitats		
Common Name	Local Stress	Action
American Kestrel	Insufficient nest sitesNest site competition from European Starling	Implement nest box program and control starling populations in coordination with USDA-APHIS
Diana Fritillary	 Habitat loss from mineral extractions especially surface coal mining Loss of nectar resources from mowing and deer browse 	 Encourage reduced mowing and other actions to promote abundant native nectar sources Reduce deer numbers through hunting
Eastern Meadowlark	Nest destruction from mowing	Adjust timing of mowing to boost nest success
Eastern Whip-poor- will	 Forest maturation. Understory habitat degradation. Deer overabundance. Collision mortality 	 Develop and implement BMPs for timber management and prescribed fire Reduce deer abundance. Install road signage where abundant
Field Sparrow	Nest destruction from mowing	Landowner outreachAdjust timing of mowing

Appendix 3. Habitats on Public Lands

Public Land	Terrestrial Habitats	Aquatic Habitats
Andrew Rowan Wildlife Management Area	Forest and Woodland	Headwaters/Creeks, Cold, Very High Gradient Headwaters/Creeks, Cold, Low Gradient Headwaters/Creeks, Cold, High Gradient Headwaters/Creeks, Cold, Moderate Gradient
	Aquatic, Floodplain, and Riparian • Small Stream Riparian Habitats	
George Washington National Forest	Forest and Woodland Dry-Mesic Oak Forests Northern Hardwood Forests Mixed Mesophytic Forests Dry Calcareous Forests, Woodlands, and Glades Pine-Oak Rocky Woodlands Montane Red Oak Forests Red Spruce Forests Rock Outcrops, Cliffs and Talus, and Shale Barrens previous calcareous Calcareous Cliffs and Talus Acidic Rock Outcrops, Cliffs, and Talus Shale Barrens Agricultural and Developed Agricultural and Developed Small Stream Riparian Habitats unknown wetland Open Water	 Headwaters/Creeks, Cold, Very High Gradient Headwaters/Creeks, Cold, High Gradient Small Rivers, Transitional, High Gradient Headwaters/Creeks, Cold, Low Gradient

Public Land	Terrestrial Habitats	Aquatic Habitats
Jefferson National	Forest and Woodland	Headwaters/Creeks,
Forest	Dry-Mesic Oak Forests	Cold, Very High
	 Dry Oak (-Pine) Forests 	Gradient
	Mixed Mesophytic Forests	 Headwaters/Creeks,
	 Montane Red Oak Forests 	Cold, Low Gradient
	 Northern Hardwood Forests 	 Headwaters/Creeks,
	 Pine-Oak Rocky Woodlands 	Cold, High Gradient
	 Dry Calcareous Forests, 	 Headwaters/Creeks,
	Woodlands, and Glades	Cold, Moderate
	Rock Outcrops, Cliffs and Talus, and	Gradient
	Shale Barrens	
	Acidic Rock Outcrops, Cliffs, and	
	Talus	
	 previous calcareous 	
	Agricultural and Developed	
	 Developed 	
	Agriculture	
	Aquatic, Floodplain, and Riparian	
	Small Stream Riparian Habitats	
Moncove Lake	Forest and Woodland	Headwaters/Creeks,
Wildlife Management	Dry Oak (-Pine) Forests	Cold, High Gradient
Area	Dry-Mesic Oak Forests	 Headwaters/Creeks,
	 Mixed Mesophytic Forests 	Cold, Very High
	Pine-Oak Rocky Woodlands	Gradient
	Rock Outcrops, Cliffs and Talus, and	
	Shale Barrens	
	previous calcareous	
	Agricultural and Developed	
	Developed	
	Agriculture	
	Aquatic, Floodplain, and Riparian	
	Open Water	
	unknown wetland	
	Small Stream Riparian Habitats	

Public Land	Terrestrial Habitats	Aquatic Habitats
Potts Creek Wildlife	Forest and Woodland	Headwaters/Creeks,
Management Area	Dry-Mesic Oak Forests	Cold, Very High
	Dry Oak (-Pine) Forests	Gradient
	Mixed Mesophytic Forests	 Headwaters/Creeks,
	 Montane Red Oak Forests 	Cold, Low Gradient
	 Northern Hardwood Forests 	 Headwaters/Creeks,
	 Pine-Oak Rocky Woodlands 	Cold, High Gradient
	 Dry Calcareous Forests, 	 Headwaters/Creeks,
	Woodlands, and Glades	Cold, Moderate
	Rock Outcrops, Cliffs and Talus, and	Gradient
	Shale Barrens	
	 Acidic Rock Outcrops, Cliffs, and 	
	Talus	
	 previous calcareous 	
	Agricultural and Developed	
	 Developed 	
	Agriculture	
	Aquatic, Floodplain, and Riparian	
	Small Stream Riparian Habitats	
Slaty Mountain Shale	Forest and Woodland	
Barren	 Dry-Mesic Oak Forests 	
	 Dry Oak (-Pine) Forests 	
	Mixed Mesophytic Forests	
	Pine-Oak Rocky Woodlands	
	Rock Outcrops, Cliffs and Talus, and	
	Shale Barrens	
	Shale Barrens	
	Agricultural and Developed	
	 Developed 	

Appendix 4. Partners and Assistance Provided

The table below lists partners and assistance provided to landowners for wildlife conservation actions in the CFA.

Partner	Role/Assistance Provided
American Forest Foundation (AFF) https://www.forestfoundation.org/ https://www.familyforestcarbon.org/	 The American Forest Foundation's mission is to deliver meaningful conservation impact through the empowerment of family forest landowners. The American Tree Farm System (ATFS) recognizes landowners for their good stewardship and adhering to the ATFS Standards of Sustainability while meeting their own goals and objectives for their land. The Family Forest Carbon Program focuses on two specific practices: Growing Mature Forests (encouraging Forest Management Plans) and Enhancing the Future Forest (control of competing vegetation to improve regeneration before or after a regeneration harvest)
Appalachian Mountains Joint Venture (AMJV) https://amjv.org/	The Appalachian Mountains Joint Venture (AMJV) is a regional partnership of state and federal agencies, conservation organizations, and universities who work to restore and sustain viable populations of native birds and their habitats in the Appalachian Mountains. AMJV works with partners to provide private landowners with guidance and opportunities to improve habitat for birds and other wildlife.
Cave Conservancy of the Virginias (CCV) https://caveconservancyofvirginia.org/	 Promoting conservation, management, knowledge and acquisition of caves and karst resources in Virginia and West Virginia Contributes to educational, research and environmental protection projects Funds a variety of cave and karst education, outreach, research, cleanup and acquisition projects. Provides research scholarships and stipends for graduate and undergraduate students Supports Project Underground environmental education program to promote a better understand of caves and karst lands.

Partner	Role/Assistance Provided
Consulting Foresters https://wvforestry.com/forestry-consultants/	 Developing Forest Stewardship Plans Promoting Forestry BMPs Designing forest management practices to achieve landowner goals and ecological objectives Assisting landowners with developing forest carbon projects aimed at achieving verifiable carbon sequestration through improved forest management practices
County Farmland Protection Boards http://wvfp.org/	 County Farmland Protection Boards and West Virginia Agricultural Land Protection Authority are authorized through WV Department of Agriculture, under the Voluntary Farmland Protection Act, to Assist in sustaining the farming community Provide sources of agricultural products within the state for citizens of the state Control the urban expansion which is consuming the agricultural land, topsoil and woodland of the state Curb the spread of urban blight and deterioration Protect agricultural land and woodland as open-space land Enhance tourism Protect worthwhile community values, institutions & landscapes which are inseparably associated with traditional farming
 Forest Certification Programs: American Tree Farm System (ATFS) https://www.treefarmsystem.org/ Sustainable Forestry Initiative (SFI) https://www.forests.org/ https://www.wvfa.org/sfi/ Forest Stewardship Council (FSC) https://fsc.org/en 	Resources, assistance and certification for sustainable forest management on public and private lands

Partner	Role/Assistance Provided
Master Naturalists Program http://mnofwv.org/	 Training interested people in the fundamentals of natural history, nature interpretation and teaching. Instilling an appreciation of the importance of responsible environmental stewardship. Providing a corps of highly qualified volunteers to assist government agencies, schools and non-government organizations with research, outdoor recreation development, and environmental education and protection
National Speleological Society (NSS) https://caves.org/	 Promotes safe and responsible caving practices, effective cave and karst management, speleology, and conservation. Members work together in NSS grottos (i.e, chapters), regions, surveys, and sections to develop ideas and pursue projects in the areas of speleology, as well as cave conservation, management, preservation, restoration, exploration, surveying, rescue, equipment, techniques, and education.
National Wild Turkey Federation (NWTF) https://www.nwtf.org/	 Provides information to landowners on hunting and habitat management for wild turkey and other wildlife Partners with state and federal agencies on hunting access and habitat management for wild turkey and other wildlife species
Outdoor Heritage Conservation Fund (OHCF) https://commerce.wv.gov/boards-commissions/outdoor-heritage-conservation-fund/	The Outdoor Heritage Conservation Fund (OHCF) protects lands that host West Virginia's wild and wonderful natural resources. The OHCF's land-protection projects can include important wildlife habitats, working forests and farmlands, as well as hunting, fishing, and outdoor recreational areas. The OHCF is working to protect the best of our natural resources for all West Virginians.

Partner	Role/Assistance Provided
Ruffed Grouse Society/American Woodcock Society (RGS) https://ruffedgrousesociety.org/#	 Creates healthy forest habitat for the benefit of ruffed grouse, American woodcock and other forest wildlife Works with landowners and government agencies to develop critical habitat using scientific management practices RGS works with the forest product industry, including landowners, foresters, loggers, and forest product manufacturers, to scale up capacity building, investment and conservation benefits from working forests to the landscape scale. https://ruffedgrousesociety.org/the-ruffed-grouse-society-model-of-working-forests/
The Conservation Fund (TCF) https://www.conservationfund.org/whe re-we-work/west-virginia	Works with public, private and nonprofit partners to protect America's legacy of land and water resources through land acquisition, sustainable community and economic development, and leadership training, emphasizing the integration of economic and environmental goals.
The Nature Conservancy (TNC) https://www.nature.org/en-us/about- us/where-we-work/united-states/west- virginia/	 Assist public land managers with land protection, management and restoration to maintain landscape resilience and connectivity Assist private landowners with land protection and improved management, including conservation easements and forest carbon projects Manages a network of nature preserves and conservation easements for conservation and recreation
Trout Unlimited (TU) • http://www.wvtu.org/ • http://www.tu.org/	 Plans and implements restoration projects with landowners and in coordination with USFWS Partners program and USDA Natural Resource Conservation Service and Forest Service and other partners Projects focus on riparian corridor and in-stream habitat restoration, invasive weed treatment and aquatic passage barrier removal/replacement to benefit brook trout and other wildlife species

Partner	 Provides technical and financial assistance to private landowners for restoration and enhancement of fish and wildlife habitat for the benefit of Federal Trust species (Migratory Birds, Threatened and Endangered and At-Risk Species) Efforts focus on controlling nonnative invasive plants, managing livestock access to forests, wetland restoration, riparian buffer planting and fencing, instream habitat improvement, aquatic passage barrier removal and creating pollinator habitat Works in coordination with the USDA Natural Resources Conservation Service farm bill programs, Trout Unlimited and other partners 	
US Fish and Wildlife Service (USFWS) Partners for Fish and Wildlife Program https://www.fws.gov/northeast/ecologicalservices/partners.html		
USDA Farm Service Agency (FSA) https://www.fsa.usda.gov/state- offices/West-Virginia/programs/index Conservation Reserve Program (CRP) Conservation Reserve Enhancement Program (CREP) State Acres for Wildlife Enhancement (SAFE) Farmable Wetlands Program (FWP) Grasslands Reserve Program (GRP)	 CRP provides rental payments to agricultural producers participating voluntarily to safeguard environmentally sensitive land, conserve water quality, control soil erosion and enhance wildlife habitat, including floodplain wetlands. CREP provides extra incentives and payments to eligible producers to reduce soil erosion and pollution, improve water quality and enhance terrestrial and aquatic wildlife habitat through practices such as riparian buffers and wetland restoration The State Acres for Wildlife Enhancement (SAFE) Initiative provides farmers and landowners with assistance to establish wetlands, grasses and trees to enhance important wildlife populations by creating critical habitat and food sources, while protecting soil and water health. The Farmable Wetlands Program (FWP) provides farmers and ranchers annual rental payments in return for restoration wetlands and wetland buffers zones. The Grassland Reserve Program (GRP) provides farmers a rental payment to voluntarily prevent grazing and pasture land from being converted into cropland or urban development. 	

Partner	Role/Assistance Provided
USDA Natural Resources Conservation Service (NRCS): https://www.nrcs.usda.gov/wps/portal/ nrcs/main/wv/programs/financial/ Environmental Quality Incentive Program (EQIP) Conservation Stewardship Program (CSP) Agricultural Management and Assistance Program (AMA) Agricultural Conservation Easement Program (ACEP) Climate Smart Agricultural and Forestry Practices	 EQIP provides cost-share to forest and agricultural landowners targeting for activities such as forestry and grazing BMPs, reduction of nutrient, sediment and pesticide pollution, stream restoration and wildlife habitat enhancement, including stream buffers Working Lands for Wildlife is a partnership between NRCS and USFWS to work with agricultural producers and forest land managers on habitat conservation for seven at-risk species, including Golden-winged Warbler The RCPP-EQIP Cerulean Warbler Initiative is designed to enhance Cerulean Warbler habitat and increase their populations The RCPP-EQIP WV Aquatic Passage-Working Farms project is a partnership between NRCS, TU and USFWS designed to improve fish and aquatic wildlife habitat, reduce infrastructure risk and increase flood resiliency. CSP provides payments to farm and forest landowners for actively managing, maintaining and expanding conservation activities to enhance natural resources and improve their business operations. Priority resource concerns for funding include terrestrial habitat for wildlife and invertebrates. AMA provides technical and financial assistance to agricultural producers on a voluntary basis to address issues such as water management, water quality and erosion control by incorporating conservation into their farming operations. ACEP is a voluntary program providing technical and financial assistance to landowners for both agricultural land easements and wetland reserve easements to protect farmland and wetland habitat.
West Virginia Association for Cave Studies (WVACS) https://www.wvacs.org/	 Contributes to cave surveys and research Hosts cave scientists and graduate students pursuing cave research at field stations in Greenbrier County

Partner	Role/Assistance Provided
West Virginia Cave Conservancy https://wvcc.net/	 Manages caves to protect sensitive cave resources and environments Educates and provides expertise to landowners, developers, local governments and the public on the value of cave and karst resources Organizes cave and karst conservation projects including sinkhole cleanups and livestock barrier fences. Preserves access to significant caves through ownership and management agreements Sponsor research and survey projects on WVCC caves
West Virginia Land Trust (WVLT) https://www.wvlandtrust.org/	WVLT's mission is to protect land with significant conservation values through the use of conservation easements and real estate acquisitions, and by working with a statewide network of partners to build a passionate land conservation movement in the state.
West Virginia Scenic Trails Association (WVSTA) https://www.wvscenictrails.org/	 Serves the outdoor community by building and maintaining the Allegheny Trail and other trails in partnership and cooperation with landowners, managers, and others. Maintains, preserves, protects, and promotes this challenging and scenic foot trail (that will exceed 300 miles) running southward from the Mason-Dixon Line through WV and VA to the Appalachian Trail. Furthers the conservation of wild pristine lands and wildlife and protect areas of natural beauty and historic interest through stewardship
West Virginia University Extension Service (WVU Extension): • Forestry https://extension.wvu.edu/natural-resources/forestry • Wildlife https://extension.wvu.edu/natural-resources/wildlife	 Landowner technical assistance and information on financial assistance for forest and wildlife management Training workshops and conferences on forestry Best Management Practices and safety practices

Partner	Role/Assistance Provided	
WV Conservation Agency (WVCA) and Conservation Districts http://www.wvca.us Ag Enhancement Program (AgEP) Non-Point Source Program Stream Partners Program	 The Ag Enhancement Program (AgEP), administered by Conservation Districts and the WVCA, offers technical and financial assistance to implement conservation best management practices for the reduction of nutrients and sediment entering waterways and increasing farm profitability and sustainability. Practices may include invasive species management and exclusion fencing to protect streams, wetlands and other environmentally sensitive areas. Through Conservation Districts, the statewide Non-Point Source Program uses federal Clean Water Act, Section programs to reduce nonpoint source pollution related to agriculture, construction and urban stormwater management. Through the Stream Partners Program, WVDNR, WVCA, WVDOF and WVDEP provide grants up to \$5,000 to citizens' groups who want to improve, restore, protect, study or celebrate the state's rivers and streams. 	
 WV Department of Environmental Protection (WVDEP) Nonpoint Source Program https://dep.wv.gov/WWE/Programs/nonptsource/Pages/home.aspx Watershed Based Plans https://dep.wv.gov/WWE/Programs/nonptsource/WBP/Pages/WBP.aspx Save Our Streams Program https://dep.wv.gov/WWE/getinvolved/sos/Pages/default.aspx Rehabilitation Environmental Action Plan (REAP) https://dep.wv.gov/environmental-advocate/reap/Pages/default.aspx WVDEP Youth Environmental Program (YEP) https://dep.wv.gov/environmental-advocate/yep/Pages/default.aspx 	 Supports partners and citizen-based watershed organizations in restoring impaired watersheds Provides assistance in proper installation and maintenance of Best Management Practices Provides funding for projects by watershed groups and partners to improve water quality in watersheds listed as impaired, including the Greenbrier River and many tributaries Practices include wastewater treatment, agricultural BMPs, rain gardens for stormwater runoff, streambank restoration and community outreach Save our Streams provides training for volunteers to monitor local wadable streams and rivers REAP provides communities with technical, financial and resource assistance in cleanup efforts. YEP organizes youth and volunteer groups for hands-on conservation projects 	

Partner	Role/Assistance Provided	
WV Department of Health and Human Resources (WVDHHR) On-Site Sewage Program https://www.wvdhhr.org/phs/sewage/index.asp	Provides rule interpretation and technical assistance on conventional and non-conventional on-site sewage systems, including information on septic systems, installers, permits, fees and loan programs.	
WV Division of Forestry (WVDOF) http://www.wvforestry.com/	 Oversees the Managed Timberland Program to provide tax incentives for landowners who manage their forest land sustainably according to a management plan Oversee timber sales and Best Management Practices Provides training workshops for loggers on safety and Best Management Practices Maintains list of consulting foresters who can help landowners with Forest Stewardship Plans to enhance wildlife habitat Protection of large private forest tracts through Forest Legacy Program 	
WV Division of Natural Resources (WVDNR) https://wvdnr.gov/	 Identification of SGCN and rare communities Education, outreach and teaching resources Field guides, Landscaping and Management guidelines Fish and game management Habitat restoration assistance Natural Areas Program 	

Appendix 5. Impaired Streams

Reach Code	AUID	Common Name	Impairments
02080201001945	WVJ-1-E-1_01	RayFork	Bio, Fecal
02080201001945	WVJ-1-E-1_02	RayFork	Bio
02080201001941	WVJ-1-E_01	SouthFork/PottsCreek	Fecal
02080201001855	WVJ-2-H_00	UNT/SweetSpringsCreekRM5.55	Fecal

Appendix 6. Resources

The following resources may provide additional information to landowners and partners seeking to manage habitat for priority SGCN in this CFA.

Long Range Plan for the Greenbrier Valley Conservation District
Summarizes natural resources conditions and ranks resource concerns that could be addressed through NRCS technical and financial assistance. Available at:
https://www.nrcs.usda.gov/wps/portal/nrcs/detailfull/wv/programs/financial/eqip/?cid=nrcseprd116 7606
James River Watershed- Watershed Based Plans for Potts Creek. Available at:
https://dep.wv.gov/WWE/Programs/nonptsource/WBP/Pages/WBP.aspx
National Wild Turkey Foundation- Landowner's Toolbox
https://www.nwtf.org/conservation/category/landownershttps://caves.org/brochure/Guide to Resp <u>Caving 2016.pdf-tool-box</u>
Cerulean Warbler Management Guidelines for Enhancing Breeding Habitat in Appalachian Hardwood Forests
http://amjv.org/wp-content/uploads/2018/06/cerulean_guide_1-pg_layout.pdf

Best Management Practices for Golden-winged Warbler Habitats in the Appalachian Region: A Guide for Land Managers and Landowners.

https://www.allaboutbirds.org/bbimages/clo/pdf/GWWA-APPLRegionalGuide 130808 lo-res.pdf

Wildlife Habitat Council Integrated Vegetation Management Project Guidance for Infrastructure Corridors: https://www.wildlifehc.org/wp-content/uploads/2015/11/WHC-Integrated-Vegetation-Management-Project-Guidance.pdf

West Virginia Pollinator Handbook – A Field Office Technical Guide Reference to management of pollinators and their habitats. Developed by WV NRCS Ecological Sciences in conjunction with WV Division of Natural Resources and the Xerces Society for Invertebrate Conservation.

http://xerces.org/sites/default/files/publications/12-049.pdf

Brochures about Aquatic Invasive Species, Forest Pests and Pathogens, and Invasive Plant Species

https://www.nrcs.usda.gov/wps/portal/nrcs/main/wv/technical/ecoscience/invasive/

West Virginia Invasive Species Strategic Plan and Voluntary Guidelines, 2014

https://eos.ucs.uri.edu/seagrant Linked Documents/mdu/2014-09 RO Anderson M INV-3b.pdf

Fighting Invasive Plants in West Virginia

http://www.wvnps.org/FightingInvasives.pdf

American Forest Foundation: Woodland owners planning tool for forest management https://mylandplan.org/
The Nature Conservancy Resilient Land Mapping Tool and Documents: http://maps.tnc.org/resilientland/
USDA Forest Service, Northern Research Station's Climate Change Atlas: documentation of current and possible future distribution of 134 tree species and 147 bird species in the Eastern United States https://www.fs.fed.us/nrs/atlas/
Rudnick, D.A. et al. 2012. The Role of Landscape Connectivity in Planning and Implementing Conservation and Restoration Priorities. Ecological Society of America. https://applcc.org/cooperative/our-organization/rudnick-et-al2012-the-role-of-landscape-connectivity-in-planning-and-implementing-conservation-and-restoration-priorities
Adaptation Workbook: A climate change tool for land management and conservation, created by the Northern Institute of Applied Climate Science: https://adaptationworkbook.org/

U.S. Climate Resilience Toolkit, a website designed to help people find and use tools, information and subject matter expertise to build climate resilience. The Toolkit offers information from all across the U.S. federal government in one easy-to-use location.

https://toolkit.climate.gov/tool/climate-smart-conservation-putting-adaptation-principles-practice

Forest Adaptation Resources: climate change tools and approaches for land managers, 2nd edition, 2016, published by the USDA Forest Service, Northern Research Station

https://www.nrs.fs.fed.us/pubs/52760

Adaptation Resources for Agriculture: Responding to Climate Variability and Change in the Midwest and Northeast. U.S. Department of Agriculture.

https://www.climatehubs.usda.gov/sites/default/files/AdaptationResourcesForAgriculture.pdf